### **AGENDA**

### Board of Game and Inland Fisheries 7870 Villa Park Drive Henrico, Virginia 23228

March 21, 2019 9:00 am

Call to Order and Welcome, reading of the Mission Statement and Pledge of Allegiance to the Flag.

- 1. Recognition of Employees and Others
- 2. Approval of the January 24, 2019 Board Meeting Minutes *Final Action*
- 3. Public Comments Non Agenda Items
- 4. Bob White Quail Presentation
- 5. Joint Legislative Audit and Review Commission Update
- 6. Committee Meeting Reports:

### Wildlife, Boat, and Law Enforcement:

Proposed Migratory Bird Regulations
 Elk Management Plan
 Proposed Wildlife Division Staff Recommendations
 Action
 Action

### Finance, Audit, & Compliance:

- > FY 19 Budget to Actual Update
- > State Audit Update
- > Fund Reserve Strategy Proposal

- 7. Closed Session
- 8. Director's Report

<u>Action</u>

- 9. Chairman's Report
- 10. Additional Business/Comments
- 11. Next Meeting Date: Thursday, May 30, 2019
- 12. Adjournment

### **Draft Board Meeting Minutes**

Board of Game and Inland Fisheries 7870 Villa Park Drive Henrico, Virginia 23228

> January 24, 2019 9:00 am

Present: Mr. Douglas Dear, Chairman, Dr. Mamie Parker, Vice-Chairwoman; Board
Members: Ms. Nicole Butterworth, Mr. Leon Boyd, Ms. Karen Terwilliger, Mr. Ryan Brown,
Mr. Brian Vincent, Ms. Catherine Claiborne, Mr. G. K. Washington; Absent: Mr. H. S. Caudill,
Mr. John Daniel, II; Executive Director: Mr. Robert W. "Bob" Duncan; Senior Leadership
Team: Mr. Gary Martel, Mr. Tom Guess, Mr. Darin Moore, Dr. Gray Anderson, Dr. Mike
Bednarski, Ms. Rebecca Lane, Major Ryan Young, Major Scott Naff, Mr. Lee Walker

Ms. Kelci Block, Assistant Attorney General attended the Board meeting.

The Chairman opened the meeting at 9:00 am. The Chairman welcomed everyone attending and noted for the record that a quorum was present for the meeting and announced there would be a Closed Session. The Chairman called on Board member Brian Vincent to read the Mission Statement and Canine Officer Jim Patrillo to lead the Pledge of Allegiance to the flag.

**Recognition of Employees and Others:** The Chairman called on Director Bob Duncan for recognitions.

The Director introduced Ms. Laura Newell-Furniss from Hunters for the Hungry. The Director presented Ms. Newell-Furniss with a plaque from the Department in honor of her Retirement and talked about the partnership the Department has had with Laura and Hunters for the Hungry for many years.

The Director called Mr. David Whitehurst to the podium for a presentation and plaque. Mr. Whitehurst has retired recently from the Department with 44 years of service. The Director talked about the many awards and honors Mr. Whitehurst has received through his 44 years and wished him well on his retirement.

The Director recognized 3 members of the JLARC staff visiting our Board meeting. Ms. Christine Wolfe, Ms. Kate Hopkins, and Mr. Joe McMahon

#### **Approval of the October 25, 2018 Board Meeting Minutes:**

The minutes of the October 25, 2018 minutes have been distributed and posted to the website for review. The Chairman called for a motion to approve the minutes. Mr. Brown made a motion to approve the October 25, 2018 Board minutes as submitted. It was seconded by Dr. Parker. Ayes: Dear, Parker Claiborne, Terwilliger, Butterworth, Vincent, Washington, Boyd, Brown

### **Public Comments (Non-Agenda Items):** The Chairman called for Public Comments

- Ms. Erin Ward of Fairfax, VA spoke regarding the Proposed Regulations (Little Hunting Creek)
- Mr. Randolph J. Myers of Northern, VA spoke regarding the Proposed Regulations (Little Hunting Creek)
- Ms. Claire Kluskens of Alexandria, VA spoke regarding the Proposed Regulations (Little Hunting Creek)
- Ms. Debbie Pittman of Northumberland, VA spoke regarding Dog Deer Hunting
- Mr. Judge Carlton of Charlotte Court House, VA spoke regarding Dog Deer Hunting
- Mr. William Birch of Champlain, VA spoke regarding Dog Hunting
- Mr. John Lynch of Caret, VA spoke regarding Hunting from Roads
- Ms. Kathy Funk of Stuarts Draft, VA spoke regarding a Separate Elk Tag for Hunting
- Mr. Sean McGowan of McDonough, GA spoke regarding Officer concerns

### **Committee Meeting Reports:**

### Wildlife, Boat, and Law Enforcement Committee:

The Chairman called on Mr. Ryan Brown to report on the Wildlife, Boat, and Law Enforcement Committee.

Mr. Brown reported that the Wildlife, Boat, and Law Enforcement Committee had met on Wednesday, January 23, 2019 and called on Dr. Gray Anderson to present the Commercial Harvest of Snapping Turtle Regulation.

After discussion and comments, the Chairman thanked Dr. Anderson for his presentation.

The Chairman called for a motion, Mr. Brown made a motion, Mr. Chairman, I move that the Board adopt the proposed regulation amendments for the commercial harvest of snapping turtles as presented by staff, with an effective date of March 1, 2019, to align with the permits issuance and harvest period. It was seconded by Ms. Terwilliger. Ayes: Brown, Butterworth, Washington, Boyd, Claiborne, Vincent, Parker, Dear, Terwilliger

Mr. Brown called on Dr. Gary Costanzo to present the Proposed Migratory Bird Regulations.

After discussion and comments, the Chairman thanked Dr. Costanzo for his presentation.

The Chairman called for a motion, Mr. Boyd made a motion, Mr. Chairman, I move that the Board adopt the preliminary 2019-2020 Migratory Game Bird Season and Bag Limit recommendations as presented by staff, for advertisement to the public. It was seconded by Mr. Brown. Ayes: Brown, Butterworth, Washington, Boyd, Claiborne, Vincent, Parker, Dear, Terwilliger

Mr. Brown called on Dr. Gray Anderson to present the Public Scoping Period Summary.

After discussion and comments, the Chairman thanked Dr. Anderson for his presentation.

### Public Comments on Agenda Items:

- Ms. Stefanie Kitchen from the VA Farm Bureau Federation spoke regarding the Public Scoping Period
- Mr. Mack Smith from Lexington, VA spoke regarding Bear Damage

Mr. Brown advised the Board that The Elk Management Plan was tabled in Wildlife, Boat, and Law Enforcement Committee until the March 20, 2019 Wildlife, Boat, and Law Enforcement Committee meeting.

#### Public Comments on Agenda Items:

- Ms. Stefanie Kitchen from the VA Farm Bureau spoke regarding The Elk Management Plan
- Mr. Jason Carter from Daleville, VA spoke regarding The Elk Management Plan

Mr. Brown called on Dr. Gray Anderson for a Clinch Mountain WMA Update.

After discussion and comments, the Chairman thanked Dr. Anderson for his update.

Mr. Brown called on Ms. Jaime Sajecki for a presentation on the Black Bear Program.

After discussion and comments, the Chairman thanked Ms. Sajecki for her update.

### Public Comments on Agenda Items:

- Mr. Hunter Thrasher of Buchanan, VA spoke regarding Bear Management
- Mr. Richard Sprinkle of Buchanan, VA spoke regarding Bear Management

Mr. Brown called on Dr. Gray Anderson for an update on CWD (Chronic Waste Disease)

After discussion and comments, the Chairman thanked Dr. Anderson for his update.

### Finance, Audit, and Compliance Committee:

The Chairman called on Dr. Mamie Parker to report on the Finance, Audit, and Compliance Committee meeting.

Dr. Parker reported that the Finance, Audit, and Compliance Committee met on Wednesday, January 23, 2019 and called on Mr. Darin Moore for a presentation.

Mr. Moore presented the Boat Registration and Title Proposal.

After discussion and comments, the Chairman thanked Mr. Moore for his presentation.

The Chairman asked for a motion, Dr. Parker made a motion, Mr. Chairman, I move that the Board adopt the original fee increase proposal for Boat Registration and Titles.

#### This includes:

- An increase for all boat registrations, duplicate registration, change in boat motor, and duplicate title by \$5; and
- An increase for title, supplemental lien title, and transfer by \$3

It was seconded by Mr. Brown. Ayes: Dear, Brown, Claiborne, Terwilliger, Butterworth, Vincent, Washington, Boyd, Parker

Mr. Moore continued with the FY19 First Quarter Finance Report and an Audit Update.

After discussion and comments, the Chairman thanked Mr. Moore for his presentations.

#### **Education, Planning, and Outreach Committee:**

The Chairman called on Mr. Brian Vincent for a report of the Education, Planning, and Outreach Committee.

Mr. Vincent reported that the Education, Planning, and Outreach Committee had met on Wednesday, January 23, 2019 and Mr. Lee Walker, and Ms. Carol Heiser and Ms. Paige Pearson had updates and presentations on Recreational Boating and Fishing Foundation (RBFF) Lapsed Boating Retention Report, Native Plants for the Capital Region and Updates on the Virginia Wildlife Magazine and notes from the Field and Social Media.

The Chairman thanked Mr. Vincent for his report.

### **Closed Session:**

The Chairman called on Mr. Brown to read the Closed Session Motion. Mr. Vincent seconded the motion. Ayes: Dear, Parker, Terwilliger, Claiborne, Butterworth, Vincent, Washington, Boyd, Brown.

The Board went into Closed Session at 1:15 pm.

### Closed Meeting Motion January 24, 2019

Mr. Chair,

I move that the Board go to into a closed meeting pursuant to Section 2.2-3711.3 of the Code of Virginia for discussion or consideration of the acquisition of real property for a public purpose, or of the disposition of publicly held real property, where discussion in an open meeting would adversely affect the bargaining position or negotiating strategy of the Board, with respect to:

(i) Real property located in: Carroll, Madison, and Chesterfield Counties

And Finally, pursuant to Section 2.2-3711.A.1 of the Code of Virginia for discussion or consideration of employment, assignment, appointment, promotion, performance, demotion, salaries, disciplining, or resignation of specific public officers, appointees, or employees of the Department of Game and Inland Fisheries specifically regarding:

*(i)* The performance of the Director

This closed meeting will be attended only by members of the Board. However, pursuant to Section 2.2-3712 (F), the Board requests legal counsel, the Department Executive Director, the Deputy Director, the Real Property Managers, the Senior Legislative Analyst (JLARC), and the Principal Legislative Analyst (JLARC), as it believes their presence will reasonably aid the Board in its consideration of topics that are the subject of the meeting.

\*\*\*\*\*\*Mr. Ryan Brown did not participate in a portion of the Closed Session governed by Section 2.2-3711.A.1 of the Code of Virginia for discussion or consideration of employment, assignment, appointment, promotion, performance, demotion, salaries, disciplining, or resignation of specific public officers, appointees, or employees of the Department of Game and Inland Fisheries specifically regarding:

(i) The performance of the Director

The Board reconvened at 3:15 pm

The Board Chairman called on Ms. Terwilliger to read the Certification of Closed Meeting

Certification of Closed Meeting January 24, 2019

WHEREAS, the Board of Game and Inland Fisheries conducted a closed meeting on this date pursuant to an affirmative recorded vote and in accordance with the provisions of the Virginia Freedom Information Act; and

WHEREAS, Section 2.2-3712.D of the Code requires a certification by this Board that such closed meeting was conducted in conformity with Virginia law;

NOW, THEREFORE, BE IT RESOLVED that the Board of Game and Inland Fisheries hereby certifies that, to the best of each member's knowledge, only public business matters lawfully exempted from open meeting requirements by Virginia law were discussed in the closed meeting to which this certification resolution applies, and only such public business matters as were identified in the motion convening the closed meeting were heard, discussed or considered by the Board.

It was seconded by Ms. Butterworth. Ayes: Dear, Parker, Claiborne, Terwilliger, Butterworth, Vincent, Washington, Boyd, Brown

The Board Secretary conducted the following voice roll call vote:

Ms. Claiborne – Aye

Ms. Terwilliger – Aye

Ms. Butterworth – Ave

Mr. Vincent – Aye

Mr. Washington – Aye

Mr. Boyd – Aye

Dr. Parker – Aye

Mr. Dear - Aye

Mr. Brown – Aye \*\*

\*\*Board member Ryan Brown did not participate in a portion of the Closed Session governed by Section 2.2-3711.A.1 of the Code of Virginia for discussion or consideration of employment, assignment, appointment, promotion, performance, demotion, salaries, disciplining, or resignation of specific public officers, appointees, or employees of the Department of Game and Inland Fisheries specifically regarding;

(i) The performance of the Director

The Chairman called on Mr. Ryan Brown for motions:

Mr. Chairman, I move that the Board authorize the Director to acquire approximately 144.51 acres of land in Chesterfield County, Virginia, and such authorization shall be according to state procedures. It was seconded by Ms. Claiborne. Ayes: Dear, Parker, Claiborne, Terwilliger, Butterworth, Vincent, Washington, Boyd, Brown

Mr. Chairman, I move that the Board authorize the Director to proceed to acquire approximately 97+ acres of land in Madison County, Virginia, and such authorization shall be according to state procedures. It was seconded by Ms. Butterworth. Ayes: Dear, Parker, Claiborne, Terwilliger, Butterworth, Vincent, Washington, Boyd, Brown

Mr. Chairman, I move that the Board authorize the Director to proceed to acquire approximately 86+ acres of land in Carroll County, Virginia, and such authorization shall be according to state procedures. It was seconded by Mr. Boyd. Ayes: Dear, Parker, Claiborne, Terwilliger, Butterworth, Vincent, Washington, Boyd, Brown

<u>Director's Report</u>: The Chairman called on Mr. Bob Duncan for his report. Mr. Duncan reported on:

- The Director called on Major Bryan Young for a Law report concerning the National Wild Turkey Federation Leadership Banquet where Officer Wes Billings was recognized as Officer of the Year.
- Major Young reported that the OPS Section (Office of Professional Standards) has begun using an Electronic Commendation complaint system and from May 2018 until December 2018 (63 Commendations calls were received and 3 negative calls were received)
- Major Young reported that Law Enforcement has begun a Game Warden/CPO
   Appreciation Retiree program and during September and October had reached out to the 121 retirees.
- Announced April 27, 2019 as the date for the VA One Shot Turkey Hunt

#### **Chairman's Report:**

The Chairman thanked everyone for their attendance at today's meeting and thanked staff for the work and for their presentations.

The Chairman asked if anyone had any questions or comments, hearing none, the Chairman announced the next Board meeting will be Thursday, March 21, 2019 and Dr. Parker made a motion to adjourn the Board meeting at 3:35 pm.

Respectfully submitted, /s/ Frances Boswell

# VIRGINIA DEPARTMENT OF GAME AND INLAND FISHERIES

# 2019-2020 MIGRATORY GAME BIRD HUNTING SEASONS – FEDERAL FRAMEWORKS AND STAFF RECOMMENDATIONS



















### **VIRGINIA DEPARTMENT OF GAME AND INLAND FISHERIES**

# PRELIMINARY FEDERAL FRAMEWORKS AND STAFF PROPOSALS FOR 2019-20 MIGRATORY GAMEBIRD SEASON DATES AND BAG LIMITS

TABLE OF CONTENTS	Page
	3
Dove Federal Framework and Staff Recommendation	4
Rail Background Information	5
Rail Federal Framework and Staff Recommendation	6
Gallinule and Moorhen Framework and Staff Recommendation	7
Woodcock Background Information	8
Woodcock Federal Framework and Staff Recommendation	9
Snipe Background Information	10
Snipe Federal Framework and Staff Recommendation	11
September Teal Facts	12
September Teal Federal Framework and Staff Recommendation	13
Fact Sheet – Waterfowl Hunters and Harvest	14
Fact Sheet – Status of Ducks	15
Changes in Mallard Bag limits in the Atlantic Flyway	16
Youth and Veterans Waterfowl Hunting Days	17
Duck Season	18
Merganser and Coot	19
Special Sea Duck Season	20
Fact Sheet – Status of Resident Canada Geese	21
September Canada Goose Season	22
Fact Sheet – Status of Migrant Canada Geese	23
Canada Goose Populations and Hunt Zones	24
Canada Goose Seasons	25
Fact Sheet – Status of Light Geese	26
Light Goose Season	<u> </u>
Light Goose Conservation Order Season	28
Fact Sheet – Status of Atlantic Brant &Tundra Swan	29
Atlantic Brant Season	
Tundra Swan Season	31
Falconry	32
	<b>~</b> _

# **Doves**

### **Mourning Dove Background Information and Population Status**

There are three dove management units (or flyways) across the country, including the Eastern (EMU), Central (CMU) and Western (WMU) Management Units. Virginia is in the EMU.

- Population trends in the EMU based on the Breeding Bird Survey (BBS):
   10-yr (2008-2018): stable population trend.
   Long term (1966-2018): increasing trend.
- <u>Dove Banding Study</u> Annual program (since 2003) to leg-band over 500 doves annually in VA, and 33,000 nationwide. Data provides estimates of movements, survival and harvest rates that are used to develop hunting regulations.
- <u>Harvest Strategy</u>: New Harvest Strategy adopted in 2014 allowed an increase from 70 to 90 days of hunting for doves. Daily bag limit remains at 15 birds (up from 12 in 2009).
- Data from HIP (past 3-yr avg.): Hunters = 16,800 Harvest = 246,100

#### **Recent Seasons**

Year	Season Dates (all	70 days until extended	to 90 days in 2014-15)
2018-2019	Sept. 1 – Oct. 28	Nov. 21 – Nov. 28	Dec. 22 – Jan. 14
2017-2018	Sept. 2 – Oct. 29	Nov. 22 – Nov. 29	Dec. 23 – Jan. 15
2016-2017	Sept. 3 – Oct. 30	Nov. 19 – Nov. 27	Dec. 24 – Jan. 15
2015-2016	Sept. 5 – Nov. 1	Nov. 21 – Nov. 29	Dec. 24 – Jan. 15
2014-2015	Sept. 1 – Oct. 31	Nov. 22 – Nov. 30	Dec. 27 – Jan. 15
2013-2014	Sept. 2 – Oct. 14	Oct. 19 – Nov. 2	Dec. 31 – Jan. 11
2012-2013	Sept. 1 – Oct. 13	Oct. 17 – Oct. 27	Dec. 28 – Jan. 12
2011-2012	Sept. 3 – Oct. 10	Oct. $25 - Nov. 5$	Dec. 26 - Jan. 14
2010-2011	Sept. 4 – Oct. 11	Oct. 20 – Nov. 6	Dec. 27 – Jan. 8
2009-2010	Sept. 5 - 26	Oct. $7 - Nov. 7$	Dec. 25 – Jan. 9
2008-2009	Sept. 1 - 27	Oct. 4 – Oct. 31	Dec. 27 – Jan. 10
2007-2008	Sept. $1 - 29$	Oct. 5 – Oct 27	Dec. 26 – Jan. 12
2006-2007	Sept. $2 - 23$	Oct. $7 - Nov. 4$	Dec. 28 – Jan. 15
2005-2006	Sept. $3 - 24$	Oct. $8 - Nov. 5$	Dec. 27 – Jan. 14
2004-2005	Sept. $4 - 25$	Oct. 9 – Nov. 6	Dec. 28 – Jan. 15
2003-2004	Sept. $1 - 27$	Oct. $8 - Nov. 8$	Dec. 31 – Jan. 10
2002-2003	Sept. 2- 28	Oct. $9 - Nov. 9$	Jan. 1 – Jan. 11
2001-2002	Sept. 1 - 29	Oct 13 – Nov. 10	Dec. 29 – Jan. 9
2000-2001	Sept. $2 - 30$	Oct $7 - Nov. 4$	Dec. 30 – Jan. 10
1999-2000	Sept. $4 - 25$	Oct. $2 - Nov. 6$	Dec. 25 – Jan. 5
1998-1999	Sept. 5 - 26	Oct. $3 - Nov. 3$	Dec. 25 – Jan. 9
1997-1998	Sept. $1 - 27$	Oct. $4 - Nov. 1$	Dec. 24 – Jan. 6
1996-1997	Sept. 2 - 28	Oct. 4 - Nov. 2	Dec. 23 - Jan. 4
<u> 1995-1996</u>	Sept. 2 - 30	Oct. 2 - Oct. 31	Dec. 23 - Jan. 2

#### **DOVE**

### FEDERAL FRAMEWORKS

OUTSIDE DATES: September 1, 2019 - January 31, 2020

Hunting dates may run consecutively or be split into no more than three (3) segments.

<u>SEASON LENGTH</u>: Not more than 90 days.

BAG LIMIT: 15 daily and 45 in possession. Daily bag

limit can be composed of mourning doves and white-winged doves, singly or in

combination

SHOOTING HOURS: Between ½ hour before sunrise and

sunset daily (State may select ½ day

shooting in any segment).

### **STAFF RECOMMENDATION**

SEASON DATES: September 2 - October 27 (56 days)

November 27 - December 4 (8 days) December 24 - January 18 (26 days)

SHOOTING

HOURS: September 2 Noon until sunset

September 3 – October 27 ½ hr before sunrise to sunset.

November 27 – December 4 ½ hr before sunrise to sunset.

December 24 - January 18 ½ hr before sunrise to sunset.

BAG LIMIT: 15 daily and 45 in possession. Composed of mourning doves and

white-winged doves, singly or in combination

# **Rails**

### **Background Information and Population Status**

- <u>Harvest</u> Comprised predominantly of clapper rails (85%), some sora (14%), and small number of Virginia rails taken. Clappers are mostly local VA birds, some are migrants from NJ, NY, and other salt marsh areas.
- Nesting Clapper rails nest from May through June, with re-nesting in July/August. Late nesting rails have broods that do not reach flight stage until August or September. This occurs in years when 1<sup>st</sup> nests are flooded by spring storms/tides and re-nests contribute significantly to production. Therefore, we generally wait until the second week of September to open the rail hunting season. The key to setting the season is to bracket the greatest number of high tides possible.
- Harvest Data Avg. No. hunters = 490, Avg. Harvest = 4,300 (HIP, past 10-yr avg.)

### **Past Seasons**

1 ast	ocusons -	
Year	Season Dat	tes (all 70 days)
2018	Sept. 8 - Nov. 16	
2017	Sept. 9 – Nov. 17	
2016	Sept. 10 - Nov. 18	
2015	Sept. 8 - Nov. 16	
2014	Sept. 8 – Nov. 16	
2013	Sept. 7 - 28	Sept. 30 – Nov. 16
2012	Sept. $8 - 29$	Oct. $1 - Nov. 17$
2011	Sept. 10 – Oct. 1	Oct. $3 - Nov. 19$
2010	Sept. 8 – Oct. 2	Oct. $4 - Nov. 17$
2009	Sept. 8 – Oct. 3	Oct. $5 - Nov. 17$
2008	Sept. 10 – Nov. 18	
2007	Sept. 10 – Nov. 17	
2006	Sept. 8 – Nov. 16	
2005	Sept. 12 – Nov. 19	
2004	Sept. 13 – Nov. 20	
2003	Sept. 10 – Nov. 18	
2002	Sept. 9 - Nov. 16	
2001	Sept. 11 – Nov. 19	
2000	Sept. 13 – Oct. 2	Oct. 11 – Nov. 29
1999	Sept. 10 – Oct. 12	Oct. 22 – Nov. 27
1998	Sept. 9 – Oct. 24	Nov. $2 - \text{Nov. } 25$
1997	Sept. 15 - 27	Oct. 8 - Dec. 3
1996	Sept. 16 – Oct. 17	Oct. 24 - Nov. 30
<u>1995</u>	Sept. 11 – Oct. 14	Oct. 21 – Nov.25

# RAILS (Clapper, King, Sora, Virginia)

### FEDERAL FRAMEWORKS

OUTSIDE DATES: September 1, 2019 - January 26, 2020

SEASON LENGTH: 70 days, straight or 2 segments.

BAG LIMIT: Clapper/King 15 daily, 45 possession

Sora/Virginia 25 daily, 75 possession

SHOOTING HOURS: 1/2 hour before sunrise until sunset daily

### STAFF RECOMMENDATION

SEASON DATES: September 7 - November 15 (70 days)

BAG LIMIT: Clapper/King: 15 - counted together daily, 45 poss.

Sora/Virginia: 25 - counted together daily, 75 poss.

SHOOTING HOURS: 1/2 hour before sunrise until sunset

NOTES: - This recommendation provides 30 days of 3-ft or greater lunar tides.

- Non-Toxic shot is required for Rail and Snipe hunting in Virginia.

# **GALLINULE AND MOORHEN**

### FEDERAL FRAMEWORKS

OUTSIDE DATES: September 1, 2019 - January 26, 2020

SEASON LENGTH: 70 days, straight or 2 segments.

BAG LIMIT: 15 daily, 45 in possession (singly or in the

aggregate)

SHOOTING HOURS: 1/2 hour before sunrise until sunset daily

# **STAFF RECOMMENDATION**

SEASON DATES: September 7 – November 15 (70 days)

BAG LIMIT: 15 daily, 45 in possession (singly or in the aggregate)

SHOOTING HOURS: ½ hour before sunrise until sunset

# Woodcock

### **Background Information and Population Status**

- Harvest Strategy revised in 2011, established 3 regulatory options (Liberal, Moderate and Restrictive). Annual regulation based on the 3-year mean of the singing ground survey index. For 2019-20, Harvest Strategy calls for Moderate Regulation (45 days/3 birds).
- Singing-ground survey (SGS) in Eastern Management Region:
  - 1 year trend (2017-2018): stable
  - 10 year trend (2009-2018): 1.41% decline per year.
  - Long-term (1966-2018): 1.18 % decline per year.
- The 2017 recruitment index for the U.S. portion of the Eastern Region (1.34 jv/ad female) was 5.6% below the 2017 index and 17.3% below than the long-term index.
- Research suggests that hunting has little effect on population trend, but habitat is limiting.
- Virginia is cooperating in a Flyway-wide study of woodcock movements, migrations and habitat use. From 2018-2020, GPS transmitters will be attached to birds to follow their movements.
- In Virginia, season split into two segments to provide some opportunity for early hunting in western areas, and later hunting in central and eastern areas.

  Avg. No. hunters = 1,430 Avg. Harvest = 2,337 (HIP, past 10-year avg.)

### **Recent Seasons** (bag limit has been 3 birds)

<u>Year</u>	Season Dates		<u>Days</u>
2018-2019	Oct. 27 – Nov. 2	Dec. 8 – Jan. 14	45
2017-2018	Nov. 20 – Dec. 8	Dec. 21 – Jan. 15	45
2016-2017	Oct. $29 - Nov. 4$	Dec. 9 – Jan. 15	45
2015-2016	Nov. 23 – Dec. 5	Dec. 15 – Jan. 15	45
2014-2015	Nov. 24 – Dec. 6	Dec. 15 – Jan. 15	45
2013-2014	Oct. 26 – Nov. 1	Dec. 5 – Jan. 11	45
2012-2013	Oct. $27 - Nov. 2$	Dec. 6 – Jan. 12	45
2011-2012	Oct. 29 – Nov. 12	Dec. 16 – Jan. 14	45
2010-2011	Oct. 30 - Nov. 13	Dec. 27 – Jan. 10	30
2009-2010	Nov. $7 - 21$	Dec. 26 – Jan. 9	30
2008-2009	Nov. $8 - 22$	Dec. 20 – Jan 3	30
2007-2008	Oct. $27 - Nov. 10$	Dec. 22 – Jan. 5	30
2006-2007	Nov. $4 - 18$	Dec. 23 – Jan. 6	30
2005-2006	Nov. $12 - 26$	Dec.17 – Dec 31	30
2004-2005	Oct. $30 - \text{Nov. } 13$	Dec.18 – Jan. 1	30
2003-2004	Nov. $1 - 15$	Dec. 20 – Jan. 3	30
2002-2003	Nov. $2 - 16$	Dec. 21 - Jan. 4	30
2001-2002	Nov. 3 - 17	Dec. 22 - Jan. 5	30
2000-2001	Nov. 4 - 18	Dec. 23 - Jan. 6	30
1999-2000	Oct. 30 - Nov. 13	Dec. 18 - Jan. 1	30
1998-1999	Oct. 31 - Nov. 14	Dec. 19 - Jan. 2	30
1997-1998	Nov. 1 - Nov. 15	Dec. 20 - Jan. 3	30
1996-1997	Oct. 28 - Nov. 23	Dec. 18 - Jan. 4	45
<u>1995-1996</u>	Oct. 30 - Nov. 25	Dec. 20 - Jan. 6	45

# WOODCOCK

### **FEDERAL FRAMEWORKS**

OUTSIDE DATES: October 1, 2019 - January 31, 2020

SEASON LENGTH: 45 days, straight or 2 segments.

BAG LIMIT: 3 daily, 9 in possession.

SHOOTING HOURS: ½ hour before sunrise until

sunset daily.

# **STAFF RECOMMENDATION**

SEASON DATES: November 20 – December 8 (19 days)

December 21 – January 15 (26 days)

BAG LIMIT: 3 daily, 9 in possession

 $\underline{\text{SHOOTING HOURS:}} \quad 1\!\!/_{\!\!2} \text{ hour before sunrise until sunset}$ 

# **Snipe**

# **Background Information**

- Season generally set to overlap duck season. There are relatively few snipe hunters in VA and most snipe are taken opportunistically by other migratory bird hunters.
- Harvest Data (HIP, past 10-yr avg.): No. hunters = 470, Harvest = 810

# **Recent Seasons**

Kecent Sea	<u> </u>	
<u>Year</u>	Season Date	es (all 107 days)
2018-2019	Oct. 5 – Oct. 8	Oct. 21 – Jan. 31
2017-2018	Oct. 6 – Oct. 9	Oct. 21 – Jan. 31
2016-2017	Oct. 7 – Oct. 10	Oct. 21 – Jan. 31
2015-2016	Oct. 9 – Oct. 12	Oct. 21 – Jan. 31
2014-2015	Oct. 10 – Oct. 13	Oct. 21 – Jan. 31
2013-2014	Oct. 10 – Oct. 14	Oct. 22 – Jan. 31
2012-2013	Oct. 4 – Oct. 8	Oct. 22 - Jan. 31
2011-2012	Oct. 6 – Oct. 10	Oct. 22 – Jan. 31
2010-2011	Oct. 7 – Oct. 11	Oct. 22 – Jan. 31
2009-2010	Oct. 8 – Oct. 12	Oct. 21 – Jan. 30
2008-2009	Oct. 9 – Oct. 13	Oct. 22 – Jan.31
2007-2008	Oct $4 - Oct. 8$	Oct. 22 – Jan. 31
2006-2007	Oct 4 – Oct. 9	Oct. 23 – Jan. 31
2005-2006	Oct $5 - \text{Oct.} 10$	Oct. 24 – Jan. 31
2004-2005	Oct 7 – Oct 11	Oct. 22 – Jan. 31
2003-2004	Oct. 8 – Oct 11	Oct. 21 – Jan. 31
2002-2003	Oct 9 – Oct 12	Oct. 21 – Jan. 31
2001-2002	Oct. 10 - Oct. 13	Oct. 22 - Jan. 31
2000-2001	Oct. 11 - Oct. 14	Oct. 21 - Jan. 31
1999-2000	Oct. 6 - Oct. 9	Oct. 21 - Jan. 31
1998-1999	Oct. 7 - Oct. 10	Oct. 20 - Jan. 30
1997-1998	Oct. 8 - Oct. 11	Oct. 21 - Jan. 31
1996-1997	Oct. 9 - Oct. 12	Oct. 21 - Jan. 31
1995-1996	Oct. 11 - Oct. 14	Oct. 21 - Jan. 31

# **SNIPE**

### **FEDERAL FRAMEWORKS**

OUTSIDE DATES: September 1, 2019 - January 31, 2020

SEASON LENGTH: 107 days, straight or 2 segments

BAG LIMIT: 8 daily, 24 possession

SHOOTING HOURS: ½ hour before sunrise until sunset

### STAFF RECOMMENDATION

SEASON DATES: October 11 - October 14 (4 days)

October 21 - January 31 (103 days)

BAG LIMIT: 8 daily, 24 in possession

SHOOTING HOURS: ½ hour before sunrise until sunset

# SEPTEMBER TEAL SEASON FACT SHEET - 2019

- Special teal seasons were initiated in late 1960's to provide harvest opportunities on blue-winged and green-winged teal. When the blue-winged teal breeding population (BPOP) is above 3.3 million, a 9-day season can be offered. If the BPOP exceeds 4.7 million, a 16-day season can be offered.
- Blue-winged teal are one of the earliest migrants. Many pass through Virginia from late August through October, prior to the opening of the late duck season.
- Green-winged teal are also early migrants and arrive in September and October. However, some Green-wings remain through the winter depending on weather conditions.
- Virginia has held a special September teal season since 1999 (see dates listed below). The season was initially held only in the area east of I-95 because there are greater numbers of teal and teal hunters in the coastal plain. Even in the coastal plain, teal are not widespread, and the harvest has been relatively small. The season was expanded in 2011 to provide some teal hunting opportunity in the area west of I-95.

	Season Dates	Season Dates
<u>Year</u>	East of I-95	West of I-95
2018	Sept. 17 – 30	Sept. 21 - 30
2017	Sept. 16 – 30	Sept. 21 - 30
2016	Sept. 17 – 30	Sept. 21 - 30
2015	Sept. 17 – 30	Sept. 21 - 30
2014	Sept. 17 – 30	Sept. 22 - 30
2013	Sept. 16 – 30	Sept. 23 - 30
2012	Sept. 17 – 29	Sept. 24 - 29
2011	Sept. 19 – 30	Sept. 26 - 30
2010	Sept. 20 – 30	na
2009	Sept. 21 – 30	na
2008	Sept. 20 – 30	na
2007	Sept. 17 – 26	na
2006	Sept. 15 – 25	na
2005	Sept. 16 – 24	na
2004	Sept. 16 – 25	na
2003	Sept. 13 – 23	na
2002	Sept. 14 – 24	na
2001	Sept. 15 – 25	na
2000	Sept. 14 – 23	na
1999	Sept. 16 – 25	na

Average Annual Harvest: 669 teal

# SEPTEMBER TEAL SEASON

### **FEDERAL FRAMEWORKS**

OUTSIDE DATES: September 1 – September 30, 2018

SEASON LENGTH: Up to 16 days

BAG LIMIT: 6 daily, 18 in possession (Blue-winged

and Green-winged teal only)

SHOOTING HOURS: 1/2 hour before sunrise to sunset

### **STAFF RECOMMENDATION**

SEASON DATES: September 17 – September 30 (14 days)

HUNT AREA: East of I - 95

September 21 – September 30 (10 days)

HUNT AREA: West of I - 95

BAG LIMIT: 6 daily, 18 in possession (Blue-winged and

Green-winged teal only).

SHOOTING HOURS: 1/2 hour before sunrise to sunset

### FACT SHEET - Waterfowl Hunters and Harvests - 2019

- Liberal duck seasons (60 days, 6 bird bag limit) and resident goose seasons have resulted in high waterfowl harvests in Virginia during the past ten years. Harvest has averaged ~134,260 ducks and ~57, 500 Canada geese from 2013-2017, compared to 114,770 ducks and 25,000 geese during the 1990's. The long season length and liberal bags offer greater opportunity and a greater cumulative harvest over the course of the season.
- Waterfowl hunter numbers in Virginia have been generally stable since the late 1990's. Since 1999, the Harvest Information Program (HIP) has been used to estimate hunter effort and harvest. The average number of duck and goose hunters over the past 3 years, as measured by HIP, was 15,700 and 13,666 respectively.
- Conditions during the 2017-2018 season were relatively favorable for waterfowl hunting although
  extreme cold temperatures during the beginning of January pushed many wintering waterfowl farther
  south. This resulted in a higher duck harvest than the previous year and above the 5-year average.
  Estimated Canada goose harvest on the other hand was lower than the previous year and but still
  slightly above the five year average.
- The total estimated duck harvest during the 2017-2018 season in Virginia (145,200) was 15% higher than the previous year (126,000) and 8% above the past 5-year average (134,260).
- During the 2017-2018 season mallards were the most commonly harvested duck in Virginia, followed by wood ducks, bufflehead, gadwall and black duck, which compromised the top 5 harvested species. The mallard harvest in Virginia in 2017-2018 (43,200) increased by 10% from 2016-2017, and was 11% higher than the past 5-year average (38,840).
- The Canada goose harvest in Virginia in 2017-2018 (60,000) was less than the previous season (84,400) and 4% higher than the past 5-year average (57,500).

### FACT SHEET - The Status of Ducks - 2019

**Mid-Continent Areas**: Annual precipitation is the most important factor influencing the quantity and quality of nesting and brood rearing habitat for prairie-nesting birds. The number of ponds counted during the USFWS May breeding waterfowl survey is used as an index for assessing waterfowl nesting habitat. In 2018, the May pond count (5.2 million) was 14% below last year's count (6.1 million), but similar to the long-term average (5.2 million).

The total duck breeding population (BPOP) estimate for the mid-continent area was 41.2 million ducks in 2018, 14% below the 2017 estimate of 47.3 million, yet 17% higher than the long-term average (1955-2017). The Breeding population estimates (BPOP), along with the percent change from last year and the long-term average, are presented below for the 10 most common species.

Species	2018 BPOP	% Change from 2017	% Change from Long- Term Avg.
Mallard	9.3 million	-12%	+17%
<b>Blue-winged Teal</b>	6.5 million	-18%	+27%
<b>Green-winged Teal</b>	3.0 million	-16%	+42%
Gadwall	2.9 million	-31%	+43%
<b>Northern Shoveler</b>	4.2 million	-3%	+62%
Northern Pintail	2.4 million	-18%	-40%
American Wigeon	2.8 million	+2%	+8%
Redhead	1.0 million	-10%	+38%
Scaup	4.0 million	-9%	-20%
Canvasback	686,000	-6%	+16%
<b>Total Ducks</b>	41.2 million	-13%	+17%

**Eastern Breeding Areas**: Conditions in much of the eastern survey area declined or remained similar relative to 2017. The region experienced mainly average precipitation since September 2017 and variable fall and winter temperatures. The entire region had well-below-average temperatures in April 2018 that continued into May in more northerly areas. Spring phenology and ice-out were generally normal to much later than normal, the latter mainly in northern Quebec and Labrador. Conditions for waterfowl production generally declined to fair or good with northern areas affected by a late thaw and localized flooding farther south.

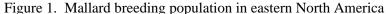
• Breeding population estimates for the 6 most common species surveyed were generally similar to or lower than last year except for Ring-necked ducks (2% above 2017). Mallards (1.1 million), Black ducks (712,000), Goldeneyes (486,000) and Green-winged teal (346,000) were slightly down from 2017 and their long term averages.

**Virginia:** Habitat conditions in Virginia during the spring of 2018 started poor with dry conditions, but significant precipitation later in the spring filled many wetlands and provided good nesting habitat. Local duck and goose production is expected to be slightly below average.

• The breeding pair estimate for Mallards (7,913) decreased significantly from the previous year's estimate (19,131). Wood duck breeding pair estimates (14,237) was similar to the 2017 estimate (15,167). Canada goose breeding pair estimates (53,447) were 32% higher than the previous year's estimate.

# **Changes in the Mallard Bag Limit in the Atlantic Flyway**

The mallard has been one of the most abundant duck species in eastern North America. However, in the past 20 years, "eastern" mallards have been on the decline. Surveys conducted since 1988 throughout eastern Canada and the northeastern U.S. have provided reliable annual estimates of the breeding population size of eastern mallards. These surveys indicate that mallard numbers have decreased steadily in the northeastern U.S., declining by about 38% since 1998. Mallard numbers in Eastern Canada have been relatively stable, but overall, the breeding mallard population in eastern North America is declining (Figure 1). About 60% of the mallards harvested in Atlantic Flyway states are derived from the northeastern US. There has also been a significant decline in the mallard harvest in the Atlantic Flyway (around 40%, Figure 2), a direct result of this population decline.



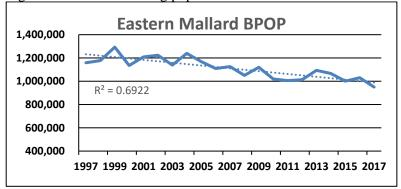
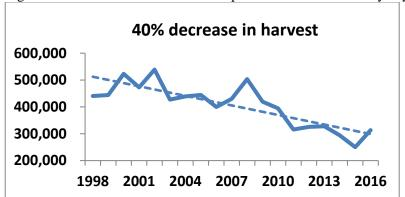


Figure 2. Mallard Harvest in the U.S. portion of the Atlantic Flyway



Given the current eastern mallard population size, the expected harvest from a 60-day season with a 4-mallard limit would result in harvest rates that exceed the ability of the current eastern mallard population to replace itself. Population models suggest that reducing the bag limit to 2 mallards will reduce the harvest by 25%, and should achieve a sustainable harvest level. Therefore, the Atlantic Flyway and the U.S. Fish and Wildlife Service have agreed to reduce the bag limit from 4 to 2 mallards (only 1 hen) beginning with the 2019-20 hunting season in the Atlantic Flyway. In addition, a new harvest strategy is being developed that will help guide future hunting season regulations based on current mallard population dynamics.

# YOUTH and PROPOSED\* VETERANS WATERFOWL DAYS

### Guidelines for the Youth Days and the proposed\* Veterans Days include:

- 1. States may select 2 days per duck-hunting zone, designated as "Youth Waterfowl Hunting Days," in addition to their regular duck seasons.
- 2. Youth Days must be held outside of any regular duck season on a weekend, holidays, or other non-school days when youth hunters would have the maximum opportunity to participate.
- 3. The days could be held up to 14 days before or after any regular duck season frameworks or within any split of a regular duck season.
- 4. The daily bag limit is the same as that allowed in the regular season and includes ducks, mergansers, coots, moorhens, gallinules, 1 Canada geese (except in Canada Goose Zones where the bag limit is higher), and 1 tundra swan (if the hunter possesses a tundra swan permit). Flyway species restrictions remain in effect.
- 5. Youth hunters must be 15 years of age or younger. Youth 12 years of age and older will need a valid Virginia state hunting license.
- 6. A licensed adult at least 18 years of age or older must accompany youth hunters into the field. This adult may not duck hunt, but may participate in other open seasons.
- 7. Recent federal legislation has proposed the addition of 2 **Veterans Waterfowl Hunting Days\*** in addition to the 2 existing Youth Waterfowl hunting days. These days would be similar to the Youth days, and guidelines for these days would be the same as those listed in numbers 1, 3 and 4 above. The Veterans days could be combined with the Youth days or held separately. As of this date (March 13, 2019), the legislation is still pending, but is expected to be finalized in the federal regulations within the next month or two.
- 8. Those allowed to participate in the special Veterans Days include Veterans (as defined in section 101 of title 38, United States Code) and members of the Armed Forces on active duty, including members of the National Guard and Reserves on active duty (other than for training).
- 9. If Veterans Days are approved prior to the date the department must submit season selections to the USFWS (April 30, 2019), the department will provide these opportunities as presented in the proposals below.

# **DUCKS**

#### FEDERAL FRAMEWORK

Outside Dates: September 21, 2019 - January 31, 2020

**Season Length:** 60 hunting days; plus 2 Youth/**Veterans\*** Waterfowl Hunt Days.

**Bag Limit:** Daily Bag limit of 6 ducks of any species except for the following

restrictions: can include no more than **2 mallards** (**only 1 hen**), 4 scoters, 4 long-tailed ducks, 4 eiders, 3 wood ducks, 2 black ducks, 2 canvasback, 2 scaup, 2 redheads, **1 pintail**, 1 mottled duck, 1 fulvous whistling duck.

Closed season on harlequin duck.

The possession limit is three times the daily bag limit.

NOTE: There is an option to include mergansers in the general duck bag or leave them as a separate bag (see Merganser framework page 10). If included in the general duck bag, the

restriction on 2 hooded mergansers would apply.

**Split Season Options:** 3-way split season, no zones

**Shooting Hours:** 1/2-hour before sunrise until sunset daily

### STAFF RECOMMENDATIONS

**Season Length:** 60 hunting days; plus 2 Youth/**Veterans\*** Waterfowl Hunting Day

**Season Dates:** October 11 - 14 (Black Duck closed) (4 days)

November 20 – December 1 (12 days) December 19 – January 31 (Friday) (44 days) (60 days)

October 26, February 8 – Youth/**Veterans\*** Waterfowl Days

**Bag Limit:** Daily Bag limit of 6 ducks of any species except for the following

restrictions: can include **no more than 2 mallards (only 1 hen)**, 4 scoters, 4 long-tailed ducks, 4 eiders, 3 wood ducks, 2 black ducks (except closed Oct. 11 - 14), 2 canvasback, 2 scaup, 2 redheads, **1 pintail**, 1 mottled duck,

1 fulvous whistling duck,.

Closed season on harlequin duck.

The possession limit is three times the daily bag limit.

**Shooting Hours:** 1/2-hour before sunrise until sunset daily

<sup>\*</sup>Veterans Days have been proposed for the 2019-20 waterfowl hunting seasons, but as of this date have not been finalized in the federal regulations. If Veterans Days are approved prior to the deadline to submit season selections to the USFWS (April 30, 2019), the department will provide these opportunities as presented in the above proposals.

# **MERGANSER AND COOT**

# **MERGANSER**

### FEDERAL FRAMEWORK

**Option A** 

<u>Season Length:</u> 60 hunting days

Outside Date: September 21, 2019 - January 31, 2020

Bag Limit: 5 birds daily, of which only 2 birds may be a hooded merganser

(15 in possession, only 6 of which may be hooded mergansers)

Option B

To be included into the general duck bag. If included in the general duck bag, the restriction on 2

hooded mergansers would apply.

### **STAFF RECOMMENDATIONS**

**Option A** 

**Season Dates:** To coincide with general duck season

**Bag Limit:** 5 birds daily, of which only 2 birds may be a hooded merganser

(15 in possession, only 6 of which may be hooded mergansers)

# **AMERICAN COOT**

FEDERAL FRAMEWORK

**Season Length:** 60 hunting days

Outside Date: September 21, 2019 - January 31, 2020

**Bag Limit:** 15 birds daily (45 in possession)

**STAFF RECOMMENDATIONS** 

**Season Dates:** To coincide with general duck season.

**Bag Limit:** 15 daily (45 in possession)

# SPECIAL SEA DUCK SEASON IN SEA DUCK ZONE\*

#### FEDERAL FRAMEWORK

### SEA DUCKS (SCOTER, LONG-TAILED DUCK, AND EIDER)

<u>Season Length:</u> 60 hunting days, run consecutively

Outside Dates: September 15, 2019 - January 31, 2020

<u>Bag Limit:</u> 5 birds per day (15 in possession), may include no more than

4 scoters, 4 eiders or 4 long-tailed ducks.

### **STAFF RECOMMENDATION**

### SEA DUCKS (SCOTER, LONG-TAILED DUCK, AND EIDER)

Season Dates: November 9 – January 7 (60 days)

In the Sea Duck Zone delineated below

<u>Bag Limit:</u> 5 birds per day (15 in possession), may include no more than

4 scoters, 4 eiders or 4 long-tailed ducks.

\* Sea Duck Zone: Those waters at a distance greater than 800 yards from any shore, island or emergent vegetation in the following area: the ocean waters of Virginia, the tidal waters of Northampton and Accomack Counties, and the Chesapeake Bay and each of its tributaries up to the first highway bridge. Back Bay and its tributaries are not included in the Sea Duck Zone.

<u>Note</u> - Sea ducks cannot be taken in the Sea Duck Zone after January 7. Sea ducks can, however, be taken during the regular duck season (Oct. 11-14, Nov. 20-Dec. 1 and Dec. 19–Jan. 31) in all other areas outside of the sea duck zone (i.e.: within 800 yards of any shore, island or emergent vegetation...), since they are included in the regular season duck bag. No more than 4 scoters, 4 eiders or 4 long-tails can be included in the regular season daily limit of 6 ducks.

# FACT SHEET - The Status of Resident Canada Geese - 2019

- The resident Canada goose population increased significantly in Virginia during the 1980's and 1990's, and peaked at 264,000 geese in the late 1990's. This population caused significant conflicts with human and wildlife populations, and management actions were taken to reduce their numbers. The current population estimate is 141,693 (+/- 30,000) in Virginia and near 1 million in the Atlantic Flyway.
- Special resident goose hunting seasons were initiated in 1993 to help manage this population and to provide recreational opportunities for hunters. These seasons occur prior to the arrival of most migrant geese (~Sept. 25 in Virginia), or in areas where there are fewer migrant geese. The Federal Framework allows Virginia to conduct a statewide September Resident Goose season from September 1-25.
- There are fewer migrant geese in the western portions of Virginia, and special "Goose Hunting Zones" have been established that allow more liberal seasons in areas with more resident Canada goose.
- Special resident goose hunting seasons have been very popular, and have increased hunter participation and resident goose harvests. These seasons have been very effective in managing resident goose populations and helping to meet statewide population objectives.
- In areas where hunting is not feasible, other options including Depredation Orders (Airport, Agricultural, and Nest and Egg Depredation Orders) have been implemented to help manage resident goose conflicts.

Year	Population Estimate *	September Harvest
2018	132,633 +/- 24%	Na
2017	142,167 +/- 21%	5,500
2016	158,200 +/- 19%	Na
2015	150,651 +/- 22%	6,100
2014	130,503 +/- 26%	7,500
2013	144,910 +/- 26%	10,700
2012	158,267 +/- 28%	9,700
2011	165,022 +/- 28%	14,700
2010	147,313 +/- 29%	15,600
2009	145,019 +/- 29%	16,800
2008	157,560 +/- 29%	17,500
2007	154,030 +/- 27%	13,600
2006	136,700 +/- 27%	11,100
2005	129,486 +/- 26%	10,100
2004	143,741 +/- 25%	17,000
2003	186,753 +/- 23%	14,800
2002	218,719 +/- 24%	14,300
2001	218,384 +/- 27%	11,800
2000	227,164 +/- 32%	10,800
1999	261,554 +/- 34%	11,400
1998	264,867 +/- 35%	12,200
1997	249,612 +/- 34%	10,500
1996	181,813 +/- 36%	10,000
1995	151,043 +/- 39%	5,500

<sup>\*3-</sup>year running average

# SEPTEMBER CANADA GOOSE

### FEDERAL FRAMEWORKS

OUTSIDE DATES: September 1 – September 25, 2019

BAG LIMIT: 15 daily, 45 in possession

SHOOTING HOURS: ½ hour before sunrise to sunset (except as

provided for in special hunting options \*)

\* SPECIAL HUNTING OPTIONS: Allows the use of electronic calls, unplugged shotguns and extended shooting hours (1/2 hr after sunset) when **no other** waterfowl seasons are open.

### **STAFF RECOMMENDATION**

SEASON DATES: September 1 – September 25 (25 days)

BAG LIMIT: 10 daily, 30 in possession

HUNT AREA: Statewide

SHOOTING

HOURS: East of I-95

September 1 - 16:  $\frac{1}{2}$  hr before sunrise to  $\frac{1}{2}$  hr after sunset.

September 17 - 25:  $\frac{1}{2}$  hr before sunrise **to** sunset.

West of I-95

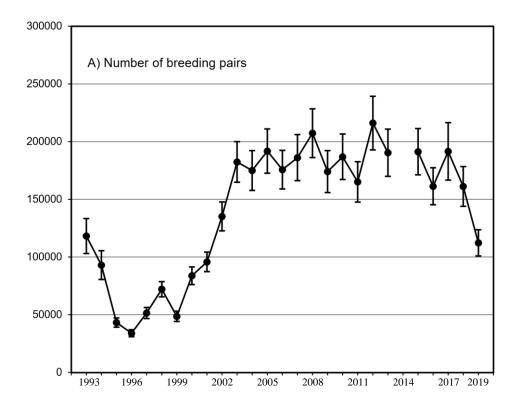
September 1– 20: ½ hr before sunrise to ½ hr after sunset.

September 21 - 25: ½ hr before sunrise to sunset.

<u>NOTE</u>: Staff is not recommending the options of using electronic calls or unplugged shotguns for hunting geese in the September season.

# FACT SHEET- The Status of Migrant Canada Geese - 2019

- Migrant Canada geese from the Atlantic Population (AP) declined significantly from 1985-1995. The hunting season was closed in 1995 to allow the population to recover. Goose numbers rebounded quickly and a limited season (6 days with a 1-bird bag) was held in both 1999 and 2000.
- As the population increased, hunting regulations were liberalized. The season was extended to 30 days in 2001, then 45 days in 2002, and 50 days in 2012. The bag limit was increased to 2 per day in 2004 and has remain at 50 days with a 2 goose daily limit since then.
- However, annual productivity has been below average for 5 of the past 6 years, and adverse weather conditions on the nesting grounds in Canada resulted in very poor production in 2018. The breeding population has declined over the past several years (see graph below) and dropped again in 2018 to 112,000 breeding pairs.



• Due to the "bust" in production this year and the declining population trend, the Atlantic Flyway Council recommended reducing the hunting season on AP geese for the 2019-20 season. The season in our AP Goose Zone in Virginia will be restricted to 30 days with a 1-goose daily limit. Canada goose seasons in the other two goose zones in Virginia (Southern James Bay (SJBP) and Resident Zones) will be unchanged from last year.

# **Canada Goose Populations and Hunt Zones**

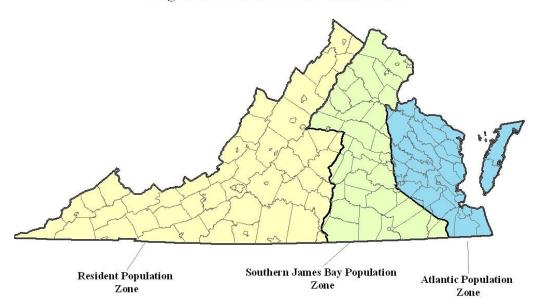
- There are 4 subpopulations of Canada geese in Virginia. These include the Atlantic Flyway Resident Population (RP) along with three migrant goose populations, the North Atlantic Population (NAP), the Southern James Bay Population (SJBP), and the Atlantic Population (AP). The majority of our migrant geese (~82%) are from the AP, about 18% are from the SJBP, and <1% are from the NAP.
- Recent research and banding analyses have enabled us to better delineate the distribution and migration corridors used by these different subpopulations, and to establish separate hunting zones based on the percentage of migrant geese in each zone. These zones include the:

Atlantic Population (AP) Hunt Zone – The area east of the Stafford/King George County line from the Potomac River south to the Rappahannock River, then west along the Stafford County line to Interstate 95, then south along I-95 to Route 460 in Petersburg, then southeast along Route 460 to Route 32 in the City of Suffolk, then south to the North Carolina border.

Southern James Bay Population (SJBP) Hunt Zone — The area to the west of the AP Hunt Zone boundary and east of the following line: the "Blue Ridge" (Loudoun County-Clarke County line) at the West Virginia-Virginia Border, south to Interstate 64 (the Blue Ridge line follows county borders along the western edge of Loudoun-Fauquier-Rappahannock-Madison-Greene-Albemarle and into Nelson Counties), then east along Interstate Rt. 64 to Route 15, then south along Rt. 15 to the North Carolina line.

**Resident Population (RP) Hunt Zone** – The portion of the state west of the SJBP Hunt Zone.

### Virginia's Canada Goose Hunt Zones



# **CANADA GOOSE**

# FEDERAL FRAMEWORKS

### ATLANTIC POPULATION ZONE (AP):

**Season Length:** 30 hunting days

Outside Dates:

Bag Limit:

November 15 – February 5

1 bird daily (3 in possession)

#### **SOUTHERN JAMES BAY POPULATION ZONE (SJBP)**

**Outside Dates and Season Length:** 

**Regular Season:** November 15 – January 14 (up to 40 hunting days)

**Extended Season:** January 15 – February 15

**Bag Limit:** 3/day (9 in possession) through January 14

5/day (15 in possession), January 15 to February 15

**RESIDENT POPULATION ZONE (RP):** 

Outside Dates: November 15 – March 10

**Season Length:** 80 hunting days

**Bag Limit:** 5 birds daily (15 in possession)

NOTE – All seasons also include White-fronted geese along with Canada geese.

### STAFF RECOMMENDATIONS

### **ATLANTIC POPULATION ZONE: (AP)**

**Season Dates:** December 21 – December 29 (9 days)

**January 11 – January 31** (21 days)

**Bag Limit:** 1 goose per day (3 in possession)

**Shooting Hours:** 1/2-hour before sunrise until sunset daily

#### SOUTHERN JAMES BAY POPULATION ZONE (SJBP)

**Season Dates:** 

**Regular Season:** November 20 – December 1 3/day (12 days)

December 19 – January 14 3/day (27 days)

**Extended Season:** January 15 - February 15 5/day (32 days)

**Shooting Hours:** 1/2-hour before sunrise until sunset daily

**RESIDENT POPULATION ZONE: (RP)** 

Season Dates: November 20 – December 1 (12 days)

December 19 - February 24 (68 days)

**Bag Limit:** 5 birds daily (15 in possession)

**Shooting Hours:** 1/2-hour before sunrise until sunset daily

**NOTE** – All seasons also include White-fronted geese along with Canada geese.

# FACT SHEET - Status of Light Geese (Greater and Lesser Snow Geese, and Ross's Geese) - 2019

- The majority of the "Light" geese found in the Atlantic Flyway are Greater Snow Geese, while less than 5% are Lesser Snow Geese, with even smaller numbers of Ross's Geese.
- The Greater Snow Goose population is monitored on spring staging areas along the St. Lawrence Valley in Quebec. The 2018 population estimate was 877,000 geese (+/- 11%), which is 17% higher than last year but similar to the long-term average.
- The principal nesting areas for greater snow geese are on Bylot, Axel Heiberg, Ellesmere, and Baffin Islands, and on Greenland. They winter along the Atlantic Coast from New Jersey to North Carolina.
- Breeding conditions were below average on Bylot Island in 2018. Nesting phenology was delayed due to thick winter snow pack and cool weather in June, and predation levels were high during egg laying due to decreased lemming abundance. Nest initiation date (14 June) and first hatching date (11 July) were later than long-term averages (12 June and 9 July, respectively; 1998–2018).
- Over the last 30 years, snow goose populations have increased almost ten-fold. A shift from feeding almost exclusively in marshes to feeding more on agricultural grains has allowed them to expand their range and habitat use. This shift has also allowed them to return to their breeding habitats in better physical condition, which has led to increased productivity.
- This population boom has resulted in ecological degradation on their breeding, migration and wintering areas. It has also let to conflicts with agricultural interest. Snow geese can cause damage to these habitats by pulling up plant roots and denuding marshes of vegetation.
- Current hunting regulations for snow geese are as liberal as Federal Frameworks will allow and include a 107-day season that runs from October to January, and a bag limit that was increased from 15 to 25 in 2010. Liberal seasons have helped increase the harvest, however, the population is still quite large and concerns remain about detrimental impacts these birds are having on breeding and wintering habitats.
- A Conservation Order (CO) was established in 2009, and authorizes the use of alternative management strategies (unplugged shotguns, electronic calls, shooting to ½ hour after sunset, no daily bag limit) to further increase the harvest of snow geese in the Atlantic Flyway. The number of hunters participating in this season in Virginia has averaged 292 per year and the harvest has averaged 652 snow geese per year.

# **LIGHT GOOSE SEASONS**

#### **REGULAR LIGHT GOOSE SEASON**

#### FEDERAL FRAMEWORK

**Season Length:** 107 hunting days

October 1, 2019 - March 10, 2020

**Split Season Option:** 3-way split season

**Bag Limit:** 25 birds daily (no possession limit)

#### **STAFF RECOMMENDATIONS**

Season Dates: October 17 – January 31 (107 days)

**Bag Limit:** 25 birds daily (no possession limit)

# LIGHT GOOSE CONSERVATION ORDER

#### FEDERAL FRAMEWORK

Outside Dates: When no other waterfowl seasons are open

**Bag Limit:** No daily or possession limit

**Special Hunting Methods:** Electronic calls, unplugged shotguns and extended

shooting hours to one-half hour after sunset only in areas and at times when other waterfowl seasons

are closed.

**Special Requirements:** States participating in the Conservation

Order are required to monitor hunter participation, effort, and success.

#### STAFF RECOMMENDATION

<u>Conservation Order Zone:</u> The same as the AP Canada Goose Zone - The area east of the Stafford/King George County line from the Potomac River south to the Rappahannock River, then west along the Stafford County line to Interstate 95, then south along I-95 to Route 460 in Petersburg, then southeast along Route 460 to Route 32 in the City of Suffolk, then south to the North Carolina border.

Season Dates: February 1 – April 5, 2020 (65 days)

**Bag Limit:** No daily or possession limit

**Special Hunting Methods:** Electronic calls, unplugged shotguns and extended

shooting hours to one-half hour after sunset.

**Special Requirements:** Hunters participating in the Conservation Order

<u>must register</u>, keep a record of their harvest and participation, and return a harvest report form within two weeks following the close of the season.

### FACT SHEET - Status of Atlantic Brant and Tundra Swan - 2019

- **BRANT.** The main breeding areas for Atlantic Brant are in the Eastern Canadian Arctic on Baffin, Southampton, and Ellesmere Islands. Most brant winter along the Atlantic Coast from MA to NC.
- The 2019 Mid-Winter Survey count of brant in the Atlantic Flyway (120,109) was 30% lower than the 2018 estimate and was well below the past 5-year average (135,344). The low MWS count was coupled with very low productivity during the 2018 nesting season. Fall productivity surveys indicated only 1.5% young (n=30,500), which is 92% below the long-term average.
- As specified in the Brant Hunt Plan, the framework for the 2019-20 hunting season is based on the 2019 mid-winter count. The low count this year has resulted in a reduction in the brant hunting season framework, which will shorten the season to 30 days with a 2-bird/day limit (it was 60 days with a 2-bird/day limit in 2018-19).
- TUNDRA SWANS. The Eastern Population of tundra swans nest in arctic tundra areas from Alaska, east to Hudson Bay and Baffin Island. These birds winter in coastal areas from Maryland to North Carolina.
- There were 92,819 eastern population tundra swans counted on the 2019 Mid-Winter Survey, which was 17% lower than the 2018 count, and drops the 3-year running average to 107,907.
- Similar to other arctic nesting species (AP Canada Geese and Atlantic Brant), productivity for Tundra swans in 2018 was well below average in 2018.
  - Prior to this year, eight states in the U.S. hunted tundra swans including Alaska, Utah, Montana and Nevada in the Pacific Flyway, North Dakota and South Dakota in the Central Flyway, and North Carolina and Virginia in the Atlantic Flyway.
- In 2019-20, Delaware will initiate it's first tundra swan hunting season.
- Starting in 2019-20, the allocation of hunt permits in the Atlantic Flyway will be split between the 3 states that will have tundra swan hunting seasons (DE, VA, NC), in proportion to the number of swans in each state. North Carolina will be allocated 6,115 permits, Virginia will be allocated 801 permits, and Delaware will be allocated 84 permits.
- The tundra swan hunting season in Virginia is authorized and conducted as specified in the Atlantic Flyway Tundra Swan Management Plan and Hunt Plan, with limits and guidelines as specified under an MOU with the U.S. Fish and Wildlife Service.

# **ATLANTIC BRANT**

#### FEDERAL FRAMEWORK (change from January 2019)\*

Season Length: 30 hunting days\*

Outside Dates: September 21, 2019 - January 31, 2020

**Split Season Option:** 2-way split season

**Bag Limit:** 2 bird daily (6 in possession)

# **STAFF RECOMMENDATIONS**

**Season Dates:** December 21 - December 29

January 11 - January 31

**Bag Limit:** 2 birds daily (6 in possession)

# **TUNDRA SWAN**

#### FEDERAL FRAMEWORK

**Season Length:** 90 hunting days

October 1, 2019 - January 31, 2020

Virginia may issue up to <u>801 permits</u> and must obtain harvest and hunter participation data. Each permittee is authorized to take one (1)

tundra swan per season.

**Bag Limit:** One per permittee per season

# **STAFF RECOMMENDATIONS**

Season Dates: November 20 - January 31

Bag Limit: One per permittee per season

**Hunt Area:** All counties and portions of counties east of U.S. Route I- 95 and south

of the Prince William/Stafford county line in Chopawamsic Creek at

Quantico Marine Corps Base.

**NOTE:** VDGIF will issue no more than 801 swan-hunting permits to holders of a valid Virginia hunting license. Only hunters with a valid 2019-2020 tundra swan-hunting permit issued by VDGIF shall be authorized to hunt tundra swans. Each permittee will be authorized to take one tundra swan during the season. Swan hunting permits are non-transferable and are valid for use only by the person to whom issued. Permits must be in the immediate possession of the permittee while swan hunting. Immediately at the time and place of kill, successful hunters must permanently record the month and day of kill on their permit and attach it to their swan. The VDGIF is required to obtain hunter participation and harvest information to offer this Tundra Swan hunting season. **Hunters are** required to complete the tundra swan hunt questionnaire (survey) and submit their results to the **Department by February 15, 2020.** Those who fail to submit their results are ineligible for future drawings.

# **FALCONRY**

#### FEDERAL FRAMEWORK

**Season Length:** No more than 107 on any species (Gun and Falconry combined)

Outside Dates: September 1 - March 10

Bag Limit: 3 daily (9 in possession)

**Hawking Hours:** ½ hour before sunrise until sunset.

**STAFF RECOMMENDATIONS** 

**Dove:** September 2 – October 27

November 27 – December 4 December 24 – January 31

Rail, Gallinule, Moorhen: September 7 – December 22

**Woodcock:** October 17 – January 31

**Snipe:** October 11 - 14

October 21 – January 31

**Canada Goose:** September 1 - September 25

November 20 – December 1 December 19 - February 24

September 17 - September 30


Ducks, Mergansers, Coot: October 11- 14

November 20 – February 14

**Brant and Snow Goose:** October 17 – January 31

**NOTE:** Recommended dates based on adoption of preceding gun season proposals; if amended, staff requests permission to calculate permissible dates for each species within the allowable federal framework.

# VIRGINIA ELK MANAGEMENT PLAN 2019–2028



**JANUARY 2019** 



#### **About the Authors**

The Virginia Elk Management Plan was written by the elk program staff of the Virginia Department of Game and Inland Fisheries (DGIF), in collaboration with research partners from Virginia Polytechnic Institute and State University and the Elk Stakeholder Advisory Committee (SAC). The SAC was comprised of citizens, primarily from within southwest Virginia, chosen to represent the diverse interests of constituents with an interest in elk management issues. A description of the process used to develop this management plan is presented in the Introduction; a listing of SAC members is presented in Appendix A.

#### Acknowledgements

Appreciation is extended to Virginia citizens for their continuing interest and participation throughout the development and review of this document. We thank elk managers in Eastern states for sharing their wisdom and insights. We also thank the Department of Fish and Wildlife Conservation in the College of Natural Resources and Environment at Virginia Polytechnic Institute for guiding the planning process, developing and analyzing surveys, and conducting reviews of multiple working drafts. We thank the DGIF Administration and Board of Directors for their support through all phases of development of the Elk Management Plan.

Financial assistance from the U.S. Fish and Wildlife Service, through the Wildlife and Sport Fish Restoration Program (Project WE99R) supported the development of this plan.



#### Citation

Virginia Department of Game and Inland Fisheries. 2019. Virginia elk management plan, 2019–2028. Virginia Department of Game and Inland Fisheries, Richmond, Virginia, USA.

This publication is available at http://www.dgif.virginia.gov.

#### **EXECUTIVE SUMMARY**

North American elk (*Cervus canadensis*) are the only species of the sub-family *Cervinae* found naturally in the New World. Taxonomically related species that dominate Europe (red deer [*Cervus elaphus*]) and having sub-species in Asia, the elk's persistence in the Western Hemisphere is a testament to its adaptability which allow it to survive in diverse habitats, in isolated populations, and to its ability to travel great distances to find needed resources. Elk arrived in North America after crossing the Bering Strait land bridge some 120,000 years ago, much later than other New World deer (*Capriolinae*) (e.g. white-tailed deer [*Odocoileus virginianus*] and mule deer [*Odocoileus hemionus*]), but prior to the arrival of humans who also used this same land bridge. Long before European settlers first arrived, evidence suggests a special connection existed between elk and native inhabitants — they depended on elk for food, worshiped them as deities, honored them in rituals, and depicted them in early cave art and on family crests.

In North America, subsistence hunting of elk has persisted for more than 16,000 years. Nearly all native cultures in North America hunted them, due in part to the wide distribution of this animal. At the peak of its establishment in North America, the elk's range stretched from the Pacific to the Atlantic Oceans, and from Canada in the north to Mexico in the south. During the period of rapid human population growth of the late 1600s and early 1700s, elk populations began to decline, especially in the East. The transition from subsistence hunting to market hunting created an unregulated, for-profit form of hunting that exploited elk populations for their meat and hides. Due primarily to this over-exploitation, elk in the eastern U.S. became extinct by 1880. Elk in Virginia fared similarly — the last native elk in Virginia was harvested several years prior to the start of the Civil War in 1855.

Soon after the creation of Virginia Department of Game and Inland Fisheries (DGIF), restoration of elk within the Commonwealth became a priority. In the early 1900s, elk were released in 15 counties across the state, eventually creating a population of about 300 individuals by 1922. However, due to a number of factors (e.g., poor initial release site selection, poor habitat quality, poaching, over-harvest), the population withered and, by 1970, elk no longer were found in Virginia.

In 1997, Kentucky's Department of Fish and Wildlife Resources initiated a 5-year plan with the intent to restore elk in the eastern 1/3 of the state; during this period, the agency released over 1,540 elk. Given the proximity of this activity to Virginia, DGIF, in collaboration with Virginia Tech, conducted a study to assess the feasibility of restoring elk to the Commonwealth. This study, completed in 2000, examined both the biological and socioeconomic aspects of a restoration, with an intent to identify locations where successful population establishment and public support both would be high. Although habitat suitable to meet the needs of elk did exist within the Commonwealth, the potential for human-elk conflict and concerns for disease introduction ultimately forestalled any attempts to begin re-establishment in Virginia over the next decade.

However, by 2000 a number of elk had dispersed from Kentucky into adjacent Virginia counties, and attempts to capture and return them to Kentucky proved impractical. In an attempt to prevent elk from becoming established in Virginia, DGIF allowed elk of either sex to be harvested during all deer hunting seasons beginning in 2001. Despite these measures, several small herds of elk found refuge in Virginia near the Kentucky border. With growing interest in

elk - and no disease detections a decade after Kentucky's first elk reintroduction- a new paradigm in elk management developed.

A growing desire developed to receive some benefits associated with an elk herd becoming more evident in Virginia. By 2009, interest in elk prompted a new evaluation of southwest Virginia as a potential area for elk, and the DGIF Board directed the agency to develop an operational plan for the restoration of elk. Consequently, in 2011 the hunting of elk was prohibited in Buchanan, Dickenson, and Wise Counties. Starting in 2012 and continuing into 2014, DGIF released 75 elk within an Elk Restoration Area (ERA), comprised of three counties: Buchanan, Dickenson, and Wise, and imposed a prohibition on the harvest of any elk within said zone; however all elk releases were confined to reclaimed mined lands in Buchanan County only. Outside the ERA, it was and still is legal to harvest an elk under a valid deer tag. Although DGIF subsequently advertised a proposal to significantly expand the area of protection afforded to elk, the proposal was withdrawn before it could be enacted.

Since 2014, the elk population in Virginia has grown, and with this increase has come challenges and opportunities. Given the controversy associated with elk restoration in Virginia, and an expressed recognition of need for having an elk management plan similar to those already adopted by DGIF for white-tailed deer, black bear (*Ursus americanus*), and wild turkey (*Meleagris gallopavo*), DGIF contracted Virginia Tech in 2016 to initiate a facilitated public involvement process leading to the development of the Virginia Elk Management Plan.

This 10-year management plan lays out how DGIF intends to manage a sustainable population of elk for the benefit of all constituents of the Commonwealth. The agency sought professional input and the shared wisdom of wildlife managers from other eastern states where elk recently have been established to help guide management. However, the core of the plan reflects value choices expressed by a diverse array of stakeholders from across both public and private sectors who may be affected by or have interest in elk. To accomplish this, a 17-member Stakeholder Advisory Committee (SAC) was convened to represent the interests of a cross section of stakeholders, including hunters, agricultural and livestock producers, homeowners, forest landowners, animal and ecological health interests, business and tourism industries, motorists, and local, state, and federal agencies. The SAC was responsible for identifying the goals that should drive elk management in Virginia. DGIF staff with technical expertise in matters related to elk management comprised an Elk Technical Committee, which was responsible for developing the objectives and strategies to attain the goals set forth by the SAC and to assure that management is consistent with sound biological foundations and with Virginia Code and regulations. Additional public input obtained via a survey of stakeholders and through advertisement of the draft plan for broad public review has been incorporated to create the final plan. Resource managers and researchers external to DGIF provided technical feedback on the draft plan. The plan was presented to, and endorsed by, the DGIF Board of Directors on 2019.

Following is a brief summary of the guiding principles and goals for elk management in Virginia over the next 10 years. A complete and detailed presentation of objectives and strategies is available in the "Mission, Goals, Objectives and Strategies" section of this plan.

#### OVERARCHING GUIDING PRINCIPLES FOR ELK MANAGEMENT

- 1. Elk should be managed as a wild, free-roaming public resource that meets the needs, and interests of Virginians using methods that are:
  - innovative,
  - fiscally responsible,
  - flexible,
  - adaptive,
  - proactive,
  - transparent,
  - technically and scientifically sound,
  - more natural than artificial,
  - safe,
  - ethical.
  - · humane, and
  - based on continuing public input and involvement.
- 2. For the purposes of this plan, Buchanan, Dickenson, and Wise Counties are designated as the Elk Management Zone (EMZ) of Virginia and shall be referenced as such in all relevant documentation and regulations. Outside the EMZ, no resident elk are recommended during the tenure of this plan.
- 3. No more reintroductions of elk from outside Virginia are planned or recommended at this time.
- 4. Any deviations from the goals or guiding principles specified in this plan will require public review and involvement of both the Elk Stakeholder Advisory Committee (SAC) as well as technical guidance from the Elk Technical Committee (ETC).

#### **GOAL STATEMENTS:**

Goal statements, as presented in this plan, purposefully align with the agency's recently revised mission and vision statements. Goals for elk encompass many of the same broad values associated with all wildlife, as expressed in the agency's mission and vision, but provide additional detail as to how and when each goal is to be attained.

CONSERVE GOAL 1: Manage elk in a manner that maintains a healthy and viable population within the EMZ. (pg. 91 - 94)

Objectives, with associated strategies, direct DGIF to:

- determine what constitutes a minimum viable elk population and the requisite habitat needs of such a population;
- assure that a minimum viable elk population exists within the Elk Management Zone, unless an official response to a mitigating circumstance (e.g., disease outbreak) warrants reducing the population below the defined minimum threshold.

**CONSERVE GOAL 2:** Manage local elk populations in ways that balance:

- the current desires and expectations of Virginia's geographically and culturally diverse human populations regarding both the costs and benefits related to elk,
- the integrity and needs of a biologically diverse and sustainable ecosystem, and
- anticipated future ecological needs and societal demands. (pg. 95 100)

Guiding Principles for Conserve Goal 2:

- Recreational hunting is the preferred management approach to managing elk populations.
- No more reintroductions of elk from outside Virginia or expansion of the EMZ boundaries are planned or recommended at this time.
- Growth of the elk population within the EMZ should occur primarily through natural reproduction and dispersal.

Objectives, with associated strategies, direct DGIF to:

- minimize negative impacts inflicted by elk on ecosystem functioning that adversely affect the maintenance of a biologically diverse and native ecosystem;
- reexamine and, where necessary, adjust elk population management approaches to meet Cultural Carrying Capacity (CCC);
- maintain or increase the number of hunters sufficient to accomplish stated elk population management objectives via retention, recruitment, or reactivation.

Conserve Goal 3: Consistent with the attainment of the plan's conserve, protect, and connect goals, manage elk in ways that provide balanced benefits and enjoyment derived from elk-related activities via publicly accessible recreation opportunities for all wishing to pursue them.  $(pg.\ 100-106)$ 

Objectives, with associated strategies, direct DGIF to:

- strategically increase access to the elk resource for participants in elk-related activities;
- increase participation, as measured using metrics of participant visitation, in non-hunting recreational opportunities associated with elk within the Elk Management Zone and, when opportunities become available, for hunting;
- improve satisfaction of hunting and non-hunting-based elk recreationists;
- define, and where necessary modify, how recreational elk hunting will take place to meet hunter satisfaction and population goals throughout Virginia;
- improve adoption and sustainability of recreational elk hunting behaviors that embody fair chase and ethical harvest.

CONNECT GOAL 1: Consistent with the plan's other goals, improve understanding and knowledge of the options, tools, and strategies available to manage elk while promoting awareness of elk, their role in the ecosystem, and their conservation. (pg. 107 - 109)

Objectives, with associated strategies, direct DGIF to:

• increase the public's knowledge about and understanding of elk management, elk life history and behavior, and their role in the ecosystem.

PROTECT GOAL 1: Minimize and mitigate local and regional human-elk conflicts. Promote a shared public-agency responsibility for managing conflicts, consistent with the attainment of other stated goals. Hunting is the preferred damage management approach, wherever feasible and safe to do so. (pg. 109-114)

Objectives, with associated strategies, direct DGIF to:

- minimize as much as possible the risk of elk-related disease outbreaks that may threaten humans or domestic animals;
- ameliorate and/or mitigate elk damage to agricultural operations, residential properties, industries, and private landowners as measured by calls for assistance from, and damage response services provided to, the affected parties;
- minimize elk-vehicle collisions, as measured by aggregated police and insurance company incidence reports;
- minimize injuries associated with elk-related recreation, as reflected in a reduction of the number of physical encounters and injuries reported.

# TABLE OF CONTENTS

EXECUTIVE SU	UMMARY	3
Overarchin	ng Guiding Principles for Elk Management	5
Goal State	ments:	5
INTRODUCTIO	ON	13
What The \	Virginia Elk Management Plan Is	14
How The P	lan Was Developed	14
	Figure 1. Area of focus in developing Virginia's Elk Management Plan are shaded light go Counties outlined in red identify those that comprise the Elk Restoration Area, where the elk currently is prohibited. Colored areas in adjoining states signify counties where restored (pink, blue, and purple) or where restoration is proposed and ongoing (yellow	the hunting of elk have been
Plan Forma	at	17
Plan Flexib	ility	17
Acknowled	gements	18
ELK HISTORY	IN VIRGINIA	18
Pleistocene	e to Pre-colonial	18
	Figure 2. Route of ancestral colonization and current consensus of pre-Colonia distribution of North American elk ( <i>Cervus canadensis</i> ) and red deer ( <i>Cervus elaphus</i> ). not depict presence of intentional introductions outside the native ranges (from Towei 2002).	This map does
1600-1900		20
	Figure 3. Display of the pre-colonial range of native elk ( <i>Cervus canadensis</i> ) in Virgin ecoregions (colored areas).	nia's different 20
1900–1996	5	20
	Figure 4. Estimated human population of Virginia (including Native Americans a immigrants), by year, from initial landing of European settlers at Jamestown in 1620 census (U.S. Census Bureau 1960).	
	Figure 5. Locations where Elk were restored to Virginia. None of the Rocky Mountain from Yellowstone National Park, either by private citizens (from 1913) or the Virginia E Game and Inland Fisheries (between 1916 and 1935) survived beyond 1970.	
	Table 1. Year, county, specific release location, and number of elk released in Yellowstone National Park, either by private citizens (in 1913) or by the Virginia Departs and Inland Fisheries (from 1917 to 1935).	_
The Gile	s-Bland Herd	23
	Table 2. Hunting season length (days), estimated number of participating hunters, and	number of elk

harvested primarily from the Bland-Giles herd in Virginia between 1922 and 1960. All elk in this population derive from animals obtained from Yellowstone National Park and released after 1917.

Data for 1922-1925 include 9 counties where elk were found, whereas, after 1926, data are restricted only to the Bland-Giles Range. Estimates of total harvest do not include poached elk or elk harveste for crop damage.
The Botetourt-Bedford herd
Figure 6. Depiction of the elk restoration area and location of release sites used in the restoration of elk in Kentucky from 1997–2002 (map obtained from the Kentucky Elk Management Plan [KDFW 2015]).
Table 3. Harvest of elk, recorded by sex, from 10 counties in southwest Virginia from 2000 to 201
Figure 7. Output from an analysis of biological suitability (high, medium, low) based on habitat an land use characteristics as part of a feasibility study of restoring elk in Virginia (from McClaffert 2000).
2009–Present
Table 4. Number of adult female and male elk and elk calves translocated from Kentucky to Buchana County, Virginia, from 2012-2014.
K RESTORATIONS IN THE EASTERN UNITED STATES
OLOGY AND ECOLOGY
Introduction 3
Table 5. Summary data for states and provinces in eastern North America that have considered and/o enacted some activity related to the restoration of elk following its extirpation from its native rang
Table 6. Number (n) and percent (%) of Virginians responding to the prompt "Please tell me how we you are informed in the following areas related to elk:" Respondents indicated their knowledge of a 4-point Likert-type scale; the number in parentheses is the numeric value assigned to each responsion for coding purposes.
Physical Characteristics
Habitat Requirements
Food and Resource Use
Figure 8. Classification of North American ungulate feeders based upon their utilization of woody of herbaceous vegetation (reproduced from Hoffmann 1982).
Table 7. Frequency of occurrence (%) of food types found in fecal samples from elk inhabitir southwestern Kentucky from 2002-2003 (from Schneider et al. 2006).
Artificial Feeding
Home Range and Movements
Movements
Figure 9. Average seasonal home range size of bull (blue) and cow (red) elk in Virginia during 2012 $2017.1^*$ = significant difference at $n = 0.05.1^*$ at $n = 0.01$

	Figure 10. GPS radio-collar locations for 75 elk fitted with GPS transmitters for the period 2012-20 in and adjacent to the Buchanan County, Virginia, release site. Animal locations that left the Restoration Area are enlarged and colored (blue left Virginia, yellow entered other Virginia counti Virginia's coal region is outlined in green, and major waterways are portrayed in blue.	Ξlk
Population	Dynamics	39
Reprodu	ction and Breeding	39
Survival	and Causes of Mortality	40
	Figure 11. Source and percent (with 95% confidence) of total elk calf (0-1 years) mortality in easter (black bars) vs. western (gray bars) North America; significant differences among regions are indicated by non-overlapping error bars (from Keller et al. 2015).	
	Figure 12. Locations (counties, captive cervid facilities) in North America where Chronic Wasti Disease has been detected. Map by USGS, National Wildlife Health Cent (http://www.nwhc.usgs.gov/disease_information/chronic_wasting_disease/).	_
Population	on Viability, Genetic Diversity, and Growth	43
	Figure 13. Estimated projected population size for elk in Virginia, given different potential rates growth ( $\lambda$ ), as derived using 2017 population status data.	of 45
ELK SUPPLY		46
Habitat and	d Land Use	46
	Figure 14. Distribution of reclaimed, abandoned, and current mine lands (green) in southweeld Virginia. Navigable waterways are shown in blue.	est 46
	TABLE 8. Human population density (people/square mile), presented by a county's rank in the sta and selected attributes of agricultural standing, as reflected in the county's absolute (and quartirank among counties in Virginia.	
	Figure 15. Location and spatial distribution of land classified as "farmed land" (comprised of Land C and Land Cover types: cultivated crops, hay, or pasture [shaded yellow]) and "developed land (shaded red) in 10 counties in southwest Virginia. Number superimposed over each county indicate the proportion of total land area (%) in that county classified as "farmed land." The map we generated using data from the 2011 USGS land-use and land cover database.	d" es
	Table 9. Percent of total land area in a county in 6 classifications of land use for 10 counties southwest Virginia. Data for mining obtained from 2010 report by the Virginia Department of Mini and Minerals. Area of developed, herbaceous, forest, and wetland are derived from the 2011 U Geological Survey, National Land Cover Dataset (NLCD); farmland data obtained from a (2007) Virgin Base Mapping Program.	ng .S.
Access		49
	Figure 16. Distribution (shaded purple) and percent of total land area in a county designated "public land" or managed as public hunting land within 10 southwest Virginia counties. Navigal waterways are shown in blue.	
ELK-RELATED	DEMANDS AND EXPECTATIONS	50
	Figure 17. Distribution of land in public ownership across the U.S. as of 2016.	51

Hunting D	Pemand	52
	Table 10. Costs (\$) associated with acquisition of elk hunting tags for residents and non-reside whether preference points are awarded in states where elk hunting is permitted. Costs prefelect 2016 fee structures, as reported on state agency websites.	
	Table 11. Expressed public support for the use of regulated recreational hunting to man populations in Virginia among respondents (n = 3178) to a 2017 telephone survey. Respondentiantly were residents of southwest Virginia and indicated preference using a 4-point scale, to which numerical values were assigned (i.e., Strongly Support = 1, Strongly Oppose = 4	ondents nt Likert
Viewing D	Demand	56
Demand fo	for Collecting	57
Economic	Expectations	57
	Table 12. Estimated economic benefits and costs per year (\$) associated with a hypothet restoration in Virginia. Estimates were based on data from other elk restoration efforts in t and calculated using 2000 dollars (McClafferty 2000).	
Elk Conflict		60
	Table 13. Reports of confirmed elk-related damage in Virginia investigated since 2000, prese type of damage, location (county), outcome, and year in which incident occurred.	nted by 60
Agricultura	al damage	60
Disease		61
	Figure 17. Estimated density of cattle (#/km²) and relative rank among 95 Virginia counties for production (in parentheses) for 10 counties in the area of elk management planning for southwest Virginia (red outline). (Data from 2012 USDA National Agricultural Statistics Services)	ocus of
	Table 14. Species of wildlife tested in Michigan between 1996 and 2001 that resulted in condetection of TB. All species listed currently have wide distribution throughout Virginia (excellent extracted from Schmitt et al. (2002).	
	Figure 18. Areas affected by Chronic Wasting Disease (CWD) in West Virginia, Penns Maryland, and Virginia as of 2017. Each positive location is surrounded by 1,2,3,4 and 5-mile form concentric disease management areas for each state. Reproduced from Crum, J. (WV D presented at the Interstate CWD meeting in State College, PA, June 19, 2018.	rings to
Fencing an	nd property damages	65
Vehicle da	amages	65
Mine-land	Reclamation Concerns	66
Other Dan	nage	66
Ecosystem	n Impacts	66
Social Consid	derations	67
Public Opi	inions About Elk	68
	Figure 19. The percent of respondents from 3 different geographic locations who indicate	d their

agreement to the statement: "In general, you support having elk in southwest Virginia."

	Table 15. Respondents' preference for the number of elk in different locations in Virgin Respondents indicated their preference on a 5-point Likert-type scale which were assigned numer values (1 = increase significantly, 5 = Decrease Significantly). The letter "n" represents the number respondents.	ical
	Table 16. Number and percent of respondents of different stakeholder groups who supported increase in the size of the elk population in different geographic locations within Virginia. The left "n" represents the number of respondents.	
Manageme	nt Considerations, Expectations, and Timelines: Perspectives of Elk Managers	71
	Figure 20. Phase of elk management of eastern U.S. states in 2017, including those that have decided not to proceed with a restoration (pink). Gray labelled states have not formally evaluated an restoration in the past 25 years, but may have had elk in the past. All colored states (with exception of VA) are represented in the manager survey (Hurst and Parkhurst 2018b).	elk
	Table 17. Number and percentage of managers of eastern elk populations who indicated the management consideration was "very important."	at a 73
	Table 18. The phase of elk program management during which managers of elk populations in East believed consideration of a management priority was important.	the 75
ELK MANAGEI	MENT OPTIONS	76
Introductio	n	76
Habitat Ma	nagement	76
Regulated H	Hunting	77
Managing H	Human-elk Conflicts	78
	Table 19. Recommended short- and long-term approaches to decrease human-elk conflicts in Nexico (from Smallidge et al. 2015).	lew 79
Education		79
Aversive Co	onditioning	80
Fencing		81
Trap and Re	elocation	81
Kill Permits		82
Financial Co	ompensation	82
Appraisal of M	Management Options By Managers in Eastern States	83
Public Prefere	ences On Conflict Management	85
ELK MANAGEI	MENT PLAN: MISSION, GOALS, OBJECTIVES, AND STRATEGIES	86
INTRODUCT	TION	86
Conceptual	izing Interactions Among the Plan's Goals	87
	Figure 21. Conceptual model of the interrelationships among goals in the Elk Management Plan.	88

Figure 22. Modified conceptual model illustrating how management at a local sometimes different desired outcomes to be achieved in parts of the region while still attain balance across the larger region.	
Overarching Guiding Principles for Elk Management	90
Elk Management Plan — Conserve Goal 1	91
Elk Management Plan — Conserve Goal 2	94
Elk Management Plan — Conserve Goal 3	99
Elk Management Plan — Connect Goal 1	106
Elk Management Plan — Protect Goal 1	109
LITERATURE CITED	115
APPENDICIES	125
APPENDIX A: MEMBERS OF THE ELK STAKEHOLDER ADVISORY COMMITTEE	125
APPENDIX B: DGIF ELK TECHNICAL COMMITTEE MEMBERS	126
APPENDIX C: ELK RESTORATION IN NEIGHBORING AND OTHER STATES.	127
Eastern Kentucky	127
Great Smoky Mountains, North Carolina	128
Northeastern Tennessee	128
Southern West Virginia	129
APPENDIX D: UNANTICIPATED OUTCOMES AND UNMATERIALIZED EXPECTATIONS OF AN ELK	RESTORATION. 130
APPENDIX E: COMMENTS RECEIVED FROM PUBLIC	132
APPENDIX F: RANKING GOAL OBJECTIVES	147

#### INTRODUCTION

North American elk are returning to the eastern United States landscape and, in the process, are drawing public attention due to the opportunities and challenges they present, whether perceived or real. Until their extirpation from the East during the 1800s, elk were a prominent component of the native eastern forest landscape. Poor management (e.g., excessive harvest) and changes to habitat associated with human population expansion drove elk to regional extinction. However, recent elk restoration programs in several states in the Cumberland Plateau have returned this species to the ecosystem. In partnership with the Rocky Mountain Elk Foundation (RMEF), Kentucky Department of Fish and Wildlife Resources, and the US Department of Agriculture, the Virginia Department of Game and Inland Fisheries (DGIF) re-established a herd of elk to Buchanan County, Virginia. The released elk, as well as individuals that dispersed naturally from Kentucky and Tennessee, are located primarily in

Virginia counties that immediately border Kentucky and now represent the core of a sustainable population. Because of their renewed presence, and the associated management challenges they bring, an elk management plan is needed to provide guidance on how best to attain desired benefits while properly addressing negative consequences associated with elk.

The DGIF, under the direction of a Governor-appointed Board of Directors, is charged specifically by the General Assembly to manage the state's wildlife resources, as expressed through legal mandates embodied in the Code of Virginia. In response to these mandates, the agency's prominent activities involve management of wildlife species (§29.1-103), public education (§29.1-109), law enforcement (§29.1-109), and establishment of regulations (§29.1-501).

To clarify the role and responsibilities of DGIF in managing Virginia's wildlife, the Board of Directors recently adopted a revised mission:

- Conserve and manage wildlife populations and habitat for the benefit of present and future generations.
- Connect people to Virginia's outdoors through boating, education, fishing, hunting, trapping, wildlife viewing, and other wildlife-related activities.
- Protect people and property by promoting safe outdoor experiences and managing human-wildlife conflicts.

#### WHAT THE VIRGINIA ELK MANAGEMENT PLAN IS

The Virginia Elk Management Plan is the first comprehensive document that describes the history, general biology, and current status of elk in Virginia. Through its presentation of broad goals and specific objectives, the plan also establishes the future directions or emphases DGIF intends to take in its management of the elk herd in southwest Virginia (counties of Bland, Buchanan, Dickenson, Lee, Russell, Scott, Smyth, Tazewell, Washington, and Wise [SWVA]) over the next decade. Although this plan focuses primarily on SWVA, its scope provides necessary management guidance for all areas in the commonwealth beyond the SWVA region for the next 10-year period.

A clear presentation of goals and objectives for elk ensures that Board members, DGIF staff and administration, and interested stakeholders all have a consistent understanding of what management actions are needed, how and when they will be accomplished, and why such management actions are necessary. However, the purpose of this plan is to provide strategic guidance for the management of elk rather than to establish specific and detailed directions — it is not, and never was intended to be, an operational plan. Although this plan has similarities to other management plans adopted and implemented by DGIF (e.g., for deer, black bear, wild turkey), it differs significantly from those plans in that it addresses issues relating to management of a completely extirpated species currently being restored, and reflects a framework consistent with the agency's new mission and vision statements.

#### HOW THE PLAN WAS DEVELOPED

In accordance with the Public Trust Doctrine, wildlife resources in each state are held in public trust and managed for residents by the state's designated wildlife agency. In Virginia, like most other states, DGIF follows the North American Model of Wildlife Conservation (Organ et al. 2012) to assure that fish and wildlife populations are available to all citizens and are managed sustainably in keeping with sound science, the expressed value choices of stakeholders, and for non-commercial purposes. To assist the agency in ensuring that this plan purposefully incorporates public input as a means to identify what those value choices may be, DGIF collaborated with the Department of Fish and Wildlife Conservation at Virginia Polytechnic Institute and State University to conduct, on the agencies behalf, a facilitated public involvement process leading to development of a draft plan. The team from the Department of Fish and Wildlife Conservation provided guidance and administrative support for the planning process, organized and facilitated all planning meetings, and assisted with administrative and logistical support (e.g., creating and maintaining an informational website, drafting meeting minutes, facilitating inter-group communication, disseminating mailings, final editing of the draft plan).

Although the focus of discussion during plan development largely was constrained to considering opportunities and challenges that exist within geographic areas of the Commonwealth that currently support or have the potential to support elk, this plan is designed to be implemented as a 10-year statewide management plan. Early in the process, DGIF decided to center attention primarily on the area where elk currently exist and where elk potentially might disperse during the plan's tenure (Figure 1). As such, most interaction with the public centered on 10 SWVA counties (Figure 1). The public involvement process consisted of multiple opportunities for individuals with interest in elk to offer input for consideration. Initially, a series of 10 focus group discussion sessions was conducted during May and June of 2016 with invited representatives of affected stakeholder groups within the 10-county region. Of the 230 invitees, 74 participated, identifying and describing a suite of opportunities and challenges perceived to exist with elk. These perceptions and comments provided useful information that helped properly frame the issues and associated values that would form the basis of later deliberations in the planning process. During the summer of 2017, a telephone survey (Hurst and Parkhurst 2018a) of approximately 3,200 individuals (of which about 2,600 individuals from within the 10-county region and another 618 individuals from outside the region responded) provided additional public input on perceptions and expectations related to elk in Virginia.

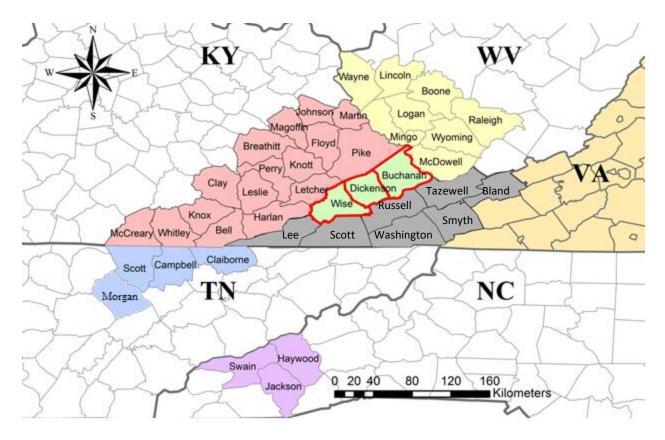


Figure 1. Area of focus in developing Virginia's Elk Management Plan are shaded light green and gray. Counties outlined in red identify those that comprise the Elk Restoration Area, where the hunting of elk currently is prohibited. Colored areas in adjoining states signify counties where elk have been restored (pink, blue, and purple) or where restoration is proposed and ongoing (yellow).

A critical component of the planning process was the creation of a Stakeholder Advisory Committee (SAC), a group of 17 representatives from key stakeholder groups, with the possibility of being affected by elk, from across the Commonwealth, but with an emphasis on entities within SWVA (Appendix A). Individuals selected to participate on the SAC included representatives for hunters, agricultural commodity and livestock producers, homeowners, forest landowners, animal and ecological health interests, business and tourism industries, motorists, and local, state, and federal agencies. The charge given to this panel was to develop the broad management goals that would guide elk management in Virginia for the next decade while reflecting the value choices important to stakeholders. The SAC met periodically between October 2016 and March 2018 to develop the plan.

Another key element to the planning process was the involvement of an Elk Technical Committee (ETC), composed of DGIF biologists and staff members with expertise related to elk management (Appendix B). The ETC had several specific charges:

- provide, as needed, scientific information and technical feedback to the SAC during that panel's deliberations;
- develop the historical and technical background information on elk biology and management in Virginia upon which this plan is built (as presented in subsequent chapters in this document);

- develop the specific management objectives and potential strategies to achieve the goals set forth by the SAC while reflecting the value choices expressed by the public; and
- assist in the writing of the draft final plan.

To provide additional technical guidance and insight to the ETC, a survey (Hurst and Parkhurst 2018b) was conducted of Elk Project Leaders and biologists from 12 other eastern states where elk have been restored or where restoration was considered, but not conducted. Responses from 35 biologists described their perspectives on challenges that were anticipated, actually encountered, or never materialized, as well as opportunities that came to fruition versus those that were expected but never emerged following their State's elk restoration. The comments of professionals conveyed a "real world" perspective that proved valuable to the ETC in its deliberations, with specific reference to the timing of when management outcomes could be expected.

Public review and comment on a draft Elk Management Plan occurred during the month of September 2018. To maximize public input, information instructing the public of the need for feedback was made available via news releases in and media interviews with large market and local newspapers, articles in the DGIF Outdoor Report, and information posted on the DGIF web site. At the close of the public comment period, 218 individuals submitted 202 unique comments via the DGIF web site, at the 3 public meetings held to discuss the plan, and via e-mail, or written correspondences. The SAC and ETC reviewed all comments and made revisions to the draft plan deemed appropriate based on the public feedback. A summary of the comments received, and actions taken in response, are provided in Appendix E. The Virginia Elk Management Plan 2019–2028 was presented to, and endorsed by, the DGIF Board of Directors on \_\_\_\_\_\_\_ 2019.

#### **PLAN FORMAT**

The Virginia Elk Management Plan 2019–2028 includes sections on the history of elk in Virginia, biology and ecology of elk, and program status (supply and demand) of elk in Virginia. Within the context of the DGIF mission statement, 5 management goals are presented to address the conservation of elk, connecting people with elk, and working with the public to protect them and their property from elk related damages. Specific objectives have been established for each goal to help guide attainment, and numerous preferred strategies suggest how each objective should be achieved.

#### PLAN FLEXIBILITY

This plan, as written, provides latitude to DGIF to adapt its management approaches as necessary to address specific social, environmental, technical or administrative need changes over the 10-year planning period, but any such changes will remain consistent with the plan's expressed goals. As the elk population continues to grow and potentially expands to other areas within Virginia, unanticipated management challenges or opportunities may arise that require unique responses not currently portrayed in the plan. Because goals represent the value choices the public has defined for this plan, it is unlikely that these broad guidance statements would

change within the tenure of the plan; in fact, goals, as presented in any previous management plans adopted by the agency, never have been modified during the effective period of those plans. Should a change in a defined goal be deemed necessary, the agency will initiate a new public involvement process to review the implications of the change and to re-examine the public value choices associated with the goal revision. In contrast, in other wildlife plans objectives or, more commonly, strategies have been amended to respond to changing circumstances. Although those involved in the planning effort have tried to anticipate such events and provide appropriate guidance, implementation of some suggested strategies may not occur, whereas, in particular situations, use of other strategies may be necessary to achieve the desired outcome. Prior to making any changes to an objective or set of strategies, as presented in this plan, DGIF will submit said modifications to the ETC and SAC for review and endorsement, but not initiate a larger public solicitation for comment. A summary of any changes adopted will be provided on the agency website and as an addendum to the plan.

#### **ACKNOWLEDGEMENTS**

If a plan of this type is to be successful, it must represent the values and interests of Virginians and provide opportunity for direct public involvement in its development. Members of the SAC (Appendix A) volunteered many hours of their personal time, engaged in meaningful discussions, and provided a strong voice for DGIF constituents for whom they served as representatives. In addition, many citizens throughout the state participated in group discussions, answered surveys regarding their opinions and feelings, and reviewed and provided feedback on the draft. We genuinely thank everyone who participated in this process.

We would like to acknowledge the efforts of the Virginia Tech facilitation team, Dr. Jim Parkhurst and Zach Hurst, for their guidance of the public involvement process, meeting moderation, survey design and implementation, and assistance in drafting the final plan document. We thank members of the ETC who created the technical aspects of the plan and whose review of the final draft improved its final form. We also greatly appreciate the assistance provided by our colleagues from throughout the eastern U.S. whose combined decades of experience provided us valuable advice and technical insight that helped produce the best management plan possible.

#### **ELK HISTORY IN VIRGINIA**

#### PLEISTOCENE TO PRE-COLONIAL

All deer species (cervids) evolved from a common ancestor somewhere in central Asia (Baker 1984). Cervids inhabiting North America today arose from two movements of animals from Asia to what now is Alaska via the Bering Strait Land Bridge. The first influx involved deer originating from Asia that eventually evolved into what are known today as white-tailed deer (*Odocoileus virginianus*), mule deer (*Odocoileus hemionus*), and other South American species. Approximately 120,000 years ago, a second wave brought members of the genus *Cervus* from Asia and Europe to North America, from which the elk or Wapiti (*Cervus* 

canadensis) arose. Much of the original elk lineage still resides in China and Asia, where it diverged genetically and geographically from the red deer (*Cervus elaphus*), which dominated eastern Asia and Europe (Figure 2).

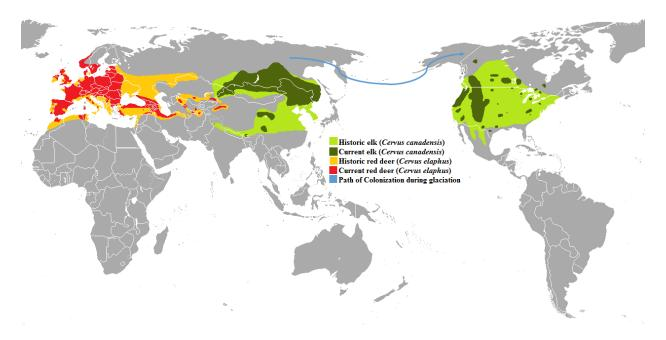


Figure 2. Route of ancestral colonization and current consensus of pre-Colonial (c.a. 1400) distribution of North American elk (*Cervus canadensis*) and red deer (*Cervus elaphus*). This map does not depict presence of intentional introductions outside the native ranges (from Toweill and Thomas 2002).

Prior to European colonization of North America, an estimated 10 million elk roamed the continent, including much of Virginia (Figure 2). Given their ability to adapt to a wide diversity of habitats, the number and distribution of elk surpassed those of white-tailed deer at that time. Elk populations appeared to be limited only by an inability to find sufficient cover for thermoregulation or quality forage.

Historically, taxonomists described 6 subspecies of elk in North America, Rocky Mountain, Tule, Roosevelt, Manitoban and two which are considered to be extinct (the Eastern elk and the Merriam's elk). Others taxonomically placed elk together with the red deer. Today, scientists distinguish elk as a separate species from red deer and, based on genetics, recognize fewer subspecies. The number of specimens used to distinguish sub-speciation in elk are too few to provide a rigorous distinction of possible subspecies (Meredith et al. 2007, Wilson and Mittermeier 2011, Brook et al. 2016).

Prior to the early 1600s, Native Americans hunted elk for their meat and hides. They also fashioned the bones, teeth, antlers, internal organs, hooves, fat, and brain of elk into cookware, clothing, shelter, toys, tools, weapons, currency, or ornaments, or used them in religious activities.

#### 1600-1900

Bison, deer, and elk were all abundant in Virginia when the first Europeans arrived at Jamestown. Although elk inhabited nearly all areas of the state west of the "fall line," they were most abundant west of the Blue Ridge Mountains (Figure 3). Concurrent with the rapid growth of Virginia's human population (Figure 4), populations of game animals, including elk, declined as a result of subsistence and market hunting for meat and hides, which eventually led to their extirpation east of the 100° Meridian (McCabe 2002). Colonel G. Tuley shot the last known native elk in Virginia (in Clarke County) in 1855 and placed the animal on display in the U.S. National Museum (O'Gara and Dundas 2002). Trails created and maintained over time by elk still were evident years after their extirpation. The names of many locations and geographical features throughout the East and here in Virginia are testament to the historical presence of, and importance afforded to, elk in the region (e.g., Elk Garden in Russell County).

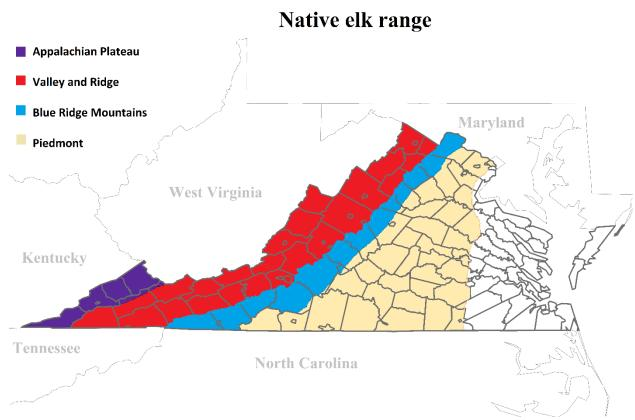


Figure 3. Display of the pre-colonial range of native elk (*Cervus canadensis*) in Virginia's different ecoregions (colored areas).

#### 1900-1996

At the turn of the century, attitudes and values associated with wildlife began to change. Congress effectively ended market hunting with the passage of the Lacey Act in 1900, which

established regulations on the harvest and transport of wildlife. A growing conservation movement led to the establishment of agencies at both the state and national level tasked with protecting natural resources. At the same time, private organizations and foundations began to promote adoption of values and a conservation ethic associated with hunting and fishing that encouraged fair-chase and discouraged waste (many of which became guiding principles of the North American Model of Wildlife Conservation). In Virginia, the DGIF was established by General Assembly in 1916 and became the agency with primary responsibility for management of the state's wildlife resources.

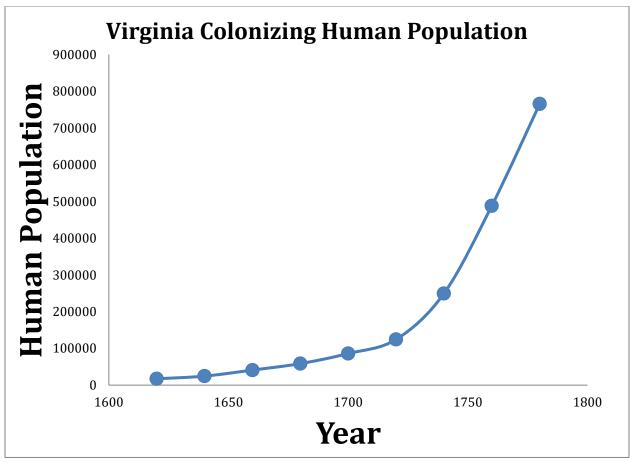


Figure 4. Estimated human population of Virginia (including Native Americans and all known immigrants), by year, from initial landing of European settlers at Jamestown in 1620 until the 1780 census (U.S. Census Bureau 1960).

One of first activities initiated and authorized by DGIF was the importation of elk from Yellowstone National Park (Baldwin and Patton 1938). However, according to Gwynn (1977), private citizens already had released a small number of elk in Virginia by 1913, but little information exists about the number or location of these early releases. Beginning in 1917, 140-150 elk transported from Yellowstone were released in Virginia (Figure 5); at least 25 of these animals died in transit. Elk initially were released in 9 counties west of the Blue Ridge and in 2 counties in eastern Virginia (Wood 1943). Then, in 1922, DGIF released an additional 43 translocated elk, split between sites in Botetourt (6) and Giles (37) Counties (Table 1; Wood

1943). Typically, elk were released in groups of 6-8 immediately after transit or after a short period of confinement (Baldwin and Patton 1938). Because biologists knew little about the habitat requirements of elk, restoration often was unsuccessful as the sites selected for release did not provide suitable habitat (Wood 1943). An example of poor site selection was the placement of elk outside their historic range in the sand dunes of Cape Henry in Princess Anne County (now Virginia Beach; Figure 5). Given the lack of suitable habitat, elk released there immediately depredated truck crops, compelling authorities to destroy the small herd (Wood 1943).

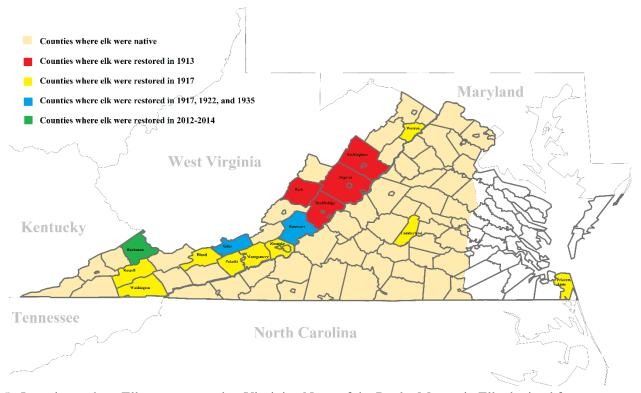


Figure 5. Locations where Elk were restored to Virginia. None of the Rocky Mountain Elk obtained from Yellowstone National Park, either by private citizens (from 1913) or the Virginia Department of Game and Inland Fisheries (between 1916 and 1935) survived beyond 1970.

As early as 1918, questions began to arise about the wisdom of re-establishing elk, primarily because of agricultural complaints (Gwynn 1977). By 1922, the state's elk herd had more than doubled (O'Gara and Dundas 2002). At that time, game wardens reported herd sizes, by county, as follows: Bland - 50, Craig - 30, Giles - 70, Roanoke - 40, Russell - 30, Washington - 40, Warren - 30, and, in the mountains of Pulaski and Montgomery - "several" (Wood 1943). A 15-day bull elk season opened in 1922, as much to address conflicts as to provide sport (Baldwin and Patton 1938). However, by 1926, only two elk herds remained in Virginia, both of which were located west of the Blue Ridge Mountains: one in the mountains of Giles and Bland Counties west of Pearisburg and one along the Blue Ridge of Botetourt County near the town of Buchanan (Wood 1943). Short elk seasons (of 2-15 days each) intermittently arose from 1922-1960, hunting activity peaked in 1958 with 1,500 hunters participating (Table 2; Gwynn 1977).

Discussions about supplemental feeding these small herds grew as popularity of hunting increased, despite the small number of elk harvested (Baldwin and Patton 1938, Wood 1943). In response, the U.S. Park Service and U.S. Biological Survey (now the U.S. Fish and Wildlife Service) transported 56 additional elk from Yellowstone in 1935, six of which died in transit (McKenna 1962). Annual elk harvests thereafter ranged between 0 and 70 animals, with tallies in many seasons reaching only single-digits (Table 2; Gwynn 1977). Virginia was the only eastern state that had a regulated elk hunt during this period, until New Hampshire offered a hunt in 1941 (Wood 1943). The last official recreational hunting season for elk in Virginia occurred in 1960 in 4 counties: Giles, Bland, Botetourt, and Bedford (O'Gara and Dundas 2002).

Table 1. Year, county, specific release location, and number of elk released in Virginia from Yellowstone National Park, either by private citizens (in 1913) or by the Virginia Department of Game and Inland Fisheries (from 1917 to 1935).

Year	County	<b>Release Location</b>	Number
	Augusta	Unknown	20
1012	Bath	Unknown	25
1913	Rockbridge	Unknown	60
	Rockingham	Unknown	20
	Botetourt	Arcadia	25
	Cumberland	Near Centerville	15-20
	Giles	Mountain Lake and Sugar Run	16 (8 each)
	Montgomery	Brush Mountain	7
1917	Princess Anne	Cape Henry	17
-, -,	Pulaski	Max Mountain	Unknown
	Roanoke	Fort Lewis Mountain	8
	Russell	Unknown	Unknown
	Warren	Front Royal	Unknown
	Washington	Near Abingdon	25
1922	Botetourt and Giles	Unknown	43 (6 and 37, respectively)
1935	Botetourt and Giles	Unknown	50 (5 and 45, respectively)

#### THE GILES-BLAND HERD

From the initial 1917 translocation, 8 elk initially were placed in the Giles-Bland area and kept in enclosures from February until later that spring before being released (Wood 1943). From the 1922 shipment, fewer than 20 of the 37 elk placed in Giles survived due to natural or human-caused mortality. After the 1935 release, farmers who resented having more elk occupy their land participated in a period of unlawful killings. Once these elk retreated to more remote areas, the killing ceased (Wood 1943).

The 39,000-acre Giles-Bland elk range, a remote area encompassing the Dismal, Mill, and Nobusiness Creek drainages, had been left relatively unscathed by timbering, but the forests were burned regularly to manage the underbrush (Wood 1943). Elk regularly occupied small remnant glades created by early settlers and farmers, sites where producers had placed salt for cattle, old mined areas, high elevation pastures and fields, bog and pond edges, and burned-over tracts. Winter and summer ranges were similar, except that elk often moved higher on the ridges

and occupied northern slopes more frequently in summer. Although elk occasionally foraged in agricultural fields located on these higher slopes, they rarely descended into the more heavily farmed valleys. High elevation fields were an important component of the elk range, presumably because grazing areas were adjacent to thick forest cover (Wood 1943).

Biologists of that time considered the Giles-Bland elk herd a successful anomaly, given the large number of failed restoration attempts elsewhere in the East (Wood 1943). However, despite that optimism, this herd displayed <10% annual growth over the period from 1917-1941, a rate lower than that observed in the West and Midwest. Hunting, both legal and illegal, appeared to be limiting population growth and expansion. Marginal habitat quality and small range size caused elk to emigrate from the area, another significant limiting factor to population growth (Wood 1943). Wood (1943) estimated that 75 elk occupied the Giles-Bland range (50 cows, 15 bulls, 15 calves) in the early 1940s; the herd grew to approximately 125 elk by the late 1950s (Virginia Game Commission 1958). Gwynn (1977) reported the last elk sighting in this area occurred in August 1970.

Table 2. Hunting season length (days), estimated number of participating hunters, and number of elk harvested primarily from the Bland-Giles herd in Virginia between 1922 and 1960. All elk in this population derive from animals obtained from Yellowstone National Park and released after 1917. Data for 1922-1925 include 9 counties where elk were found, whereas, after 1926, data are restricted only to the Bland-Giles Range. Estimates of total harvest do not include poached elk or elk harvested for crop damage.

Year	Length (days)	Estimated # of Hunters	Total Harvest
1922-29	15	Unknown	
1930	3	Unknown	24 (-11 1022
1931	3	Unknown	~34 (all years 1922 - 1933 combined)
1932	3	Unknown	-,,
1933	3	Unknown	
1934	3	Unknown	2
1935	3	Unknown	2
1936	3	350 - 425	2
1937	3	350 - 425	4
1938	3	350 - 425	2
1939	3	350 - 425	7
1940	3	350 - 425	5
1941	3	350 - 425	4
1942	3	350 - 425	7
1943	4	Unknown	46 - 70
1944-45	3	Unknown	?
1946-55	0	Closed Season	0
1956	6	Unknown	0
1957	0	Closed Season	0
1958	2	1000-1500	12
1959	3	1000-1500	5
1960	3	Unknown	3

#### THE BOTETOURT-BEDFORD HERD

In 1917, 25 elk obtained from Yellowstone National Park were placed in an enclosure within North Creek Valley, approximately 6 miles north of the Peaks of Otter near Arcadia (Parker 1970). Elk originally were to be held over-winter until spring; however, because an elk died while in captivity, the 22 animals remaining in the pen were released prematurely. Following that release, low ridges within the Bryant Fork and Fork Mountain sections of the Blue Ridge Mountains became the core range of the herd. Agricultural lands in the immediate surrounding valleys incurred damage from elk soon thereafter. Construction of the Blue Ridge Parkway and establishment of Shenandoah National Park created a sanctuary that allowed elk to shift their range south during the 1940s toward the Peaks of Otter. The herd reached a maximum population size of about 100 elk during the mid-1940s (Parker 1970), but a persistent decline soon began. A 1964 census revealed only 39 elk (Halladay 1964, in Gwynn 1977). By the winter of 1969-70, 14 elk remained on the Peaks of Otter range and, by summer 1970, all elk had disappeared (Parker 1970, Gwynn 1977). Disease, unsustainable levels of harvest, purposeful removal of crop-depredating elk, and isolation on small, unsuitable patches of habitat all contributed to the herd's demise (Gwynn 1977, McClafferty 2000). Although some people believed that meningeal brain worm (Parelaphostrongylus tenuis), an infectious parasite hosted by white-tailed deer that often is fatal to elk, partially was responsible for the decline of elk herds in Virginia and other states (Gwynn 1977), others believed it was not a limiting factor in most populations (Wathen et al. 1997, Larkin et al. 2003). Brain worm infections certainly contributed to some mortality in elk, but the ultimate causes of the decline and eventual reason for elk's second extirpation were the lack of quality habitat and implications of human-elk conflicts.

As elk numbers were declining, extraction of mineral resources along the Cumberland Plateau during the late 1900s increased dramatically. Extraction of coal and other resources, followed by mandated land reclamation, substantially altered the Plateau's landscape and, in the process, created an ecological type that would be ideal for grazing species like elk, which require large areas of open grasslands adjacent to or interspersed with forest.

#### 1997-2009

Over a 5-year period (1997–2002), the Kentucky Department of Fish and Wildlife Resources (KDFWR) released 1,541 elk onto 8 reclaimed mine sites located within a 16-county restoration area in easternmost Kentucky (Figures 1, 6). Given the close proximity of recently restored populations of elk to Virginia's western border (see Figure 1) and the expressed concern about property damage, impacts to agriculture, and the potential for introducing disease, DGIF initiated actions to prevent the establishment of elk populations in Virginia. Although elk already were present in northcentral Tennessee, concern was especially high given the size and scope of activities in Kentucky. As anticipated, some of Kentucky's elk began dispersing into SWVA. With assistance from KDFWR biologists, DGIF initially attempted to capture any elk that immigrated and return them back to Kentucky, but this proved to be both difficult and costly. To help suppress elk establishment, DGIF began to allow the harvest of elk during the

regulated deer season, so long as harvest was in accordance with existing deer hunting regulations. Then, in 2001, the Board of Game and Inland Fisheries (the Board) liberalized hunting regulations to allow the take of either-sex elk during any open deer season throughout the state. Elk harvests varied by county and sex annually through 2011, reaching a high of 10 animals statewide in 2003 (Table 3).

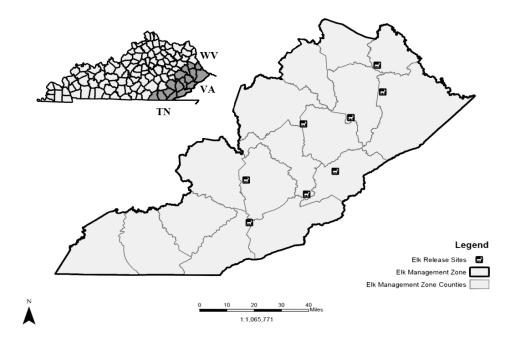


Figure 6. Depiction of the elk restoration area and location of release sites used in the restoration of elk in Kentucky from 1997–2002 (map obtained from the Kentucky Elk Management Plan [KDFWR 2015]).

The DGIF's initial attempts to keep Kentucky elk from becoming established in Virginia resulted in some stakeholders voicing dissatisfaction with that policy and instead expressing a strong interest in restoring elk. In response to growing demands to follow Kentucky's lead, DGIF collaborated with Virginia Polytechnic Institute and State University (VT) to conduct a statewide elk restoration feasibility study, funded in part by the Rocky Mountain Elk Foundation, to evaluate habitat suitability, social acceptability, costs, and benefits of establishing elk in Virginia (McClafferty 2000). This study identified 3 regions within the Commonwealth that demonstrated potential biological suitability, based on habitat and land use qualities (Figure 7). Portions of SWVA appeared to provide suitable biological habitat (rated as medium), but social considerations within the region raised concern, especially the potential for elk-human conflicts (McClafferty 2000). Although the review identified potential benefits to the region from elk-related tourism, the lack of significant public land and restrictions on recreational access were likely to impose major limitations on attaining desired benefits associated with restoration of elk in SWVA (McClafferty 2000).

Table 3. Harvest of elk	recorded by sex	. from 10	counties in southwest	Virginia from 2000 to 2011.
Tuble 3. Hai vest of elk	, recorded by ben	, 110111 10	counties in southwest	1 inglima inoini 2000 to 2011.

	200	0	200	1	200	2	200	3	200	4	200	5	200	6	200	7	200	8	2009		201	0	201	1
COUNTY	M	F	M	F	M	F	M	F	M	F	M	F	M	F	M	F	M	F	M	F	M	F	M	F
BLAND																							1	
BUCHANAN	1				1											1								
DICKENSON																								
LEE																						1		
RUSSELL				1	1	1							1											
SCOTT						3																		
SMYTH																								
TAZEWELL																					1			
WASHINGTON						1																		
WISE			2		2		8	2				1	2		1		1				1	3	1	1
M/F TOTAL	1	0	2	1	4	5	8	2	0	0	0	1	3	0	1	1	1	0	0	0	2	4	2	1
Harvest		1	3	3	9	)	1	0	(	)	1	l	3	3	2	2	1	l	0		6	5	3	3

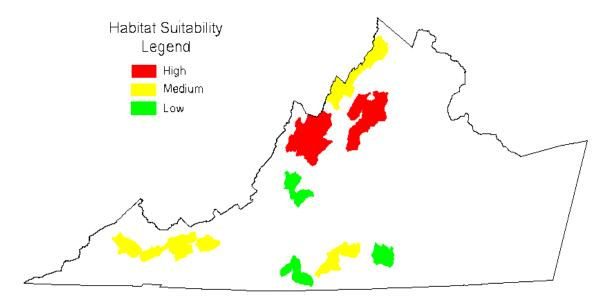


Figure 7. Output from an analysis of biological suitability (high, medium, low) based on habitat and land use characteristics as part of a feasibility study of restoring elk in Virginia (from McClafferty 2000).

#### 2009-PRESENT

Given a growing public interest in elk restoration and ongoing programs in neighboring states, the Board directed DGIF's Executive Director to explore options for elk restoration and management in the Coalfield Counties (Buchanan Dickenson, and Wise) of Virginia due to the success that Kentucky was having with elk on old mining lands. The Department established an Elk Plan Committee in the fall of 2009 to develop an elk management plan. After considering the biological, sociological, economic, and environmental implications associated with elk restoration, DGIF staff in June 2010 presented the Board with 5 potential restoration options. Without public input, staff initially recommended Option 4; an incremental stocking of 200 elk over a 3-year period:

- Option 1: *No Restoration* do not allow the elk population to grow.
- Option 2: *Passive Restoration* do not stock elk purposefully, but instead manage any existing and future immigrated elk to attain a population of 1,200 animals.
- Option 3: Active Restoration via a single stocking of 75 elk transport, introduce, and manage elk to attain a population of 1,200 animals.
- Option 4: *Active Restoration via incremental stocking of 200 elk* periodically transport and introduce, then manage elk to attain a population of 1,200 animals.
- Option 5: *Active Restoration via a single stocking of 200 elk* transport, introduce, and manage elk to attain a population of 1,200 animals.

Immediately following the June board meeting, the draft elk plan was made available on the DGIF website and a comment period was opened until August 1, 2010. A news release was sent out on June 15th listing five public meetings that would be held in SWVA. Staff also met with Buchanan, Dickenson, Wise, Scott, and Lee county officials prior to the meetings to discuss the plan, the process and to receive input and comments. All counties except Buchanan County and Scott County had concerns and indicated opposition to the restoration of elk in their county (Virginia DGIF 2010). The majority (78%) of comments received from the public favored some form of restoration, but positions on elk restoration were highly polarized. Entities voicing support for restoration came from the Buchanan County Board of Supervisors, the Scott County Board of Supervisors, the Rocky Mountain Elk Foundation, the Virginia Bowhunter's Association, the Cumberland Mountain Sportsman's Association, and the U.S. Forest Service. However, strong opposition was expressed by: the County Boards of Supervisors in Dickenson, Wise, Tazewell, and Russell Counties, the Russell County Chamber of Commerce, the Virginia Farm Bureau (and its affiliates in Russell, Scott, Franklin, and Wythe Counties), the Virginia Cattlemen's Association (and its affiliates in Smyth, Washington, and Russell Counties), the Virginia Agribusiness Council, the Coalfield Beef Cattle & Land Use Association, the Southwest Virginia Agricultural Association, the Abingdon Feeder Cattle Association, the Virginia Academy for Food Animal Practitioners, and the Virginia Department of Agriculture and Consumer Services (the State Veterinarian's Office).

However, as indicated in the draft restoration plan, to have a successful elk management and restoration program in Buchanan, Dickenson and Wise Counties, community support was essential. Given that only the Buchanan County Board of Supervisors supported elk restoration it was the DGIF staff's opinion that a conservative approach should be taken initially to further a dialogue, understanding, and acceptance of elk and their management in the three counties.

Therefore, staff changed its recommendation and recommended that the department should pursue Option 2 - Passive Restoration in an elk restoration area comprised of Buchanan, Dickenson, and Wise counties.

At its August 17, 2010, meeting, the Board acknowledged the staff's recommendation, but instead voted to pursue a derivation of Option 3, directing the agency to begin restoring 75 elk incrementally to a suitable release site in Buchanan County. From the minutes of the meeting, the Board's specific directive was:

"The Elk restoration option shall be a modification of Option 3 where DGIF would establish a pilot program for the reintroduction of elk by stocking not more than 75 elk in Buchanan County only. The goal would be to have an elk herd not to exceed 400 animals. The elk management area would include Buchanan, Dickenson and Wise counties where elk hunting would be prohibited."

Concerns about elk restoration came before the 2011 Session of the Virginia General Assembly, ultimately resulting in passage of legislation that imposed new limits on the Board. The Code of Virginia (§ 29.1-103) was modified to require "the authorization and cooperation of the local government for the locality where the introduction occurs" before the Board can "introduce any new species of game birds, game animals, or fish."

Despite these legislative actions, elk restoration proceeded, even though the Boards of Supervisors in Dickenson and Wise County continued to express their opposition. DGIF had received support from the Buchanan County Board of Supervisors and the owners of privately-held reclaimed mine land on which elk were to be released. This site offered quality habitat with ample forage and was situated in an area with low potential for negative human interactions.

Given the biological success of KDFWR's elk restoration program, the consistent absence of disease in elk detectable via laboratory testing of sampled individuals, their proximity to Virginia, and cooperation from KDFWR, DGIF elected to use elk from Kentucky's herd as the source population for its restoration effort. On May 23, 2012, 11 elk captured in Kentucky were released into a holding and acclimatization pen at the Buchanan County release site after a 90day quarantine period in Kentucky for disease surveillance and health testing. The Virginia Department of Agriculture and Consumer Services (VDACS) and the United States Department of Agriculture Veterinary Services (USDA-VS) assisted in testing each animal for bovine tuberculosis, brucellosis, blue tongue, epizootic hemorrhagic disease, Johne's disease, vesicular stomatitis, anaplasmosis, infectious bovine Rhinotracheitis, leptospirosis, and bovine viral diarrhea virus. If an animal was found dead at any point during the restoration, a full necropsy was performed and the animal was tested for CWD, brucellosis, and bovine tuberculosis. Additional releases of translocated elk from Kentucky onto the Buchanan County site occurred during 2013 and 2014, until the restoration goal of 75 elk was achieved (Table 4). The time in quarantine for captured elk was 90 days in 2012 and 2013 but was reduced to 45 days in 2014 with the permission of VDACS and USDA-VS. All adult animals released onto the Buchanan site were fitted with GPS radio transmitter collars to track movements, dispersal, survival, and habitat use.

Table 4. Number of adult female and male elk and elk calves translocated from Kentucky to Buchanan County, Virginia, from 2012-2014.

Year	Females <sup>a</sup>	Males	Calves	Total
2012	11(3)	5	4 <sup>b</sup>	20
2013	2(2)	8	0	10
2014	32(21)	13	0	45
Total	45	26	4	75

<sup>&</sup>lt;sup>a</sup> Number in parentheses represents the number of cows in that group that were pregnant at time of release.

Effective for the 2011 deer season, in 2010 the Board enacted a prohibition on the hunting of all elk within Buchanan, Dickenson, and Wise Counties, which comprised the newly designated Elk Restoration Area (ERA). The Board also prohibited the baiting and feeding of wildlife year-round within these counties. To help limit the establishment of elk populations outside the 3-county ERA, legal hunting of either-sex elk during any open deer season continued throughout the rest of the state.

Virginia's founding elk herd grew slowly the first few years, and concerns arose about whether elk that temporarily migrated out of Buchanan County received sufficient protection to assure herd growth and stability. In 2013, DGIF proposed expanding the counties where elk harvest was prohibited from the original 3 to also include Lee, Russell, Scott, and Tazewell. Public opposition to this proposal arose quickly, preventing its adoption.

In January 2012, legislation to amend and reenact §§ 29.1-100 and 29.1-529 of the Code of Virginia (relating to use of non-lethal control measures against elk) emerged from the General Assembly, granting the Director of DGIF the option to authorize non-lethal control measures against elk found to be responsible for damage. This change added all species within the Cervidae (elk and deer) to regulations and laws that pertain to deer; elk and deer essentially now would be treated the same in the Code.

The Board advertised a proposal in March 2015 to close all hunting of elk in 31 counties west of the Blue Ridge Mountains as means to enhance population growth of the Virginia elk herd. As with previous elk restoration matters, this proposal proved contentious and stimulated divergent public comments. Of the written comments received, 134 (58%) supported and 98 (42%) opposed the proposal; these comments reflected the strongly polarized positions stakeholders held regarding elk. Entities supporting the proposal included Virginia Department of Conservation and Recreation (via its Breaks Interstate Park), Lonesome Pine Chapter of Rocky Mountain Elk Foundation, Blue and Grey Chapter of Rocky Mountain Elk Foundation, and the Rocky Mountain Elk Foundation. Entities expressing opposition included the U.S. Forest Service, Virginia Department of Agriculture and Consumer Services, County Boards of Supervisors from Tazewell, Lee, Scott, Wise, Washington, and Bedford Counties, Virginia Forest Products Association, Virginia Vineyards Association, Virginia Cattlemen's Association, Virginia State Dairymen's Association, Virginia Academy of Food Animal Practitioners, and the Virginia Farm Bureau (and affiliates in Botetourt, Washington, Rockingham, and Augusta Counties). Given the concerns expressed by opponents, the Board withdrew the proposal and took no action. Instead, at their June 2015 meeting, the Board directed DGIF to develop an elk

<sup>&</sup>lt;sup>b</sup> Calf count in 2012 represents 4 pregnant cows that were captured in Kentucky, but gave birth while in captivity (these cows are *not* listed in the pregnant count).

management plan, with input from a stakeholder advisory group, to clarify elk management goals and needs in SWVA that reflect the different perspectives of the public.

### ELK RESTORATIONS IN THE EASTERN UNITED STATES

Kentucky and Virginia are not the only eastern states to have undertaken restorations. Since elk were extirpated from the area east of the 100° meridian, various states (Table 5) have attempted, with varying success, to restore elk (Witmer 1990, Enck et al. 1998, Griffin 2000, O'Gara and Dundas 2002, Popp et al. 2014). Between 1892 and 1939, entities in 36 states, the District of Columbia, Canada, and Argentina translocated over 5,200 elk obtained from the western U.S. (primarily Yellowstone National Park; Witmer 1990). Currently, 11 states and 1 Canadian province, all in eastern North America, successfully have re-established elk herds (Popp et al. 2014). Not all attempts to restore elk were conducted by an agency of a state, but instead were undertaken by private citizens or organization (Gwynn 1977, Witmer 1990, Enck et al. 1998, Griffin 2000, O'Gara and Dundas 2002, Popp et al. 2014). In recent decades, elk released in these restorations came from Canada or the states of Arizona, Idaho, Kansas, Kentucky, New Mexico, North Dakota, Oregon, South Dakota, Utah, and Wyoming (DeBerti 2006, Bowling et al. 2015). Of the existing eastern elk restoration programs, 4 are within 150 miles (240 km) of Virginia's ERA (see Figure 1). DGIF has confirmed that elk from Tennessee and Kentucky have entered Virginia and an initiated restoration in West Virginia likely will produce additional immigrants in the near future. Elk inhabiting Kentucky, Tennessee, Virginia, and West Virginia have the potential to form a metapopulation of interbreeding animals, creating a common genetic lineage in the future.

# **BIOLOGY AND ECOLOGY**

### **INTRODUCTION**

Many Virginians have limited knowledge of elk, given that these animals were not widespread across Virginia for over 150 years and reintroduced elk existed primarily in isolated and rural areas (Wood 1943). Consequently, a general lack of knowledge regarding elk and their management persists. As part of a feasibility study related to restoring elk to Virginia, McClafferty (2000) found that half (50%, n = 298) of responding Virginia residents admitted being uncertain in their knowledge of elk and about their ability to form an opinion on elk restoration (certain vs uncertain). Respondents who frequently participated in outdoor recreation were more confident in their knowledge than those who did not recreate outdoors. Since renewed consideration of restoration of elk in Virginia first began, Virginians' knowledge of elk is roughly the same. Most respondents to a 2017 survey of Virginians indicated that they were not informed (from: very informed, well informed, somewhat informed, not informed, don't know) about elk biology and behavior (53%, n = 1,698), options and strategies used to manage elk populations (64%, n = 2,044), and the laws and regulations that affect elk (63%; n = 2,021;

Table 6). When asked a series of 5 questions to test their level of knowledge about elk and elk management, respondents provided, on average, only 2.8 (median = 3) correct answers to the questions (Hurst and Parkhurst 2018a). Respondents also were unsure of the number of elk in the state; although biologists estimate that 150-200 elk were present in Virginia at the time of the survey, the median number of elk believed to be in Virginia by respondents was 300 (Hurst and Parkhurst 2018a).

Table 5. Summary data for states and provinces in eastern North America that have considered and/or enacted some activity related to the restoration of elk following its extirpation from its native range.

State/Province	Year of Extirpation (Estimated)	Date of Attempted Restoration	Number of Elk Translocated	Current Population Size (Estimated)
Alabama	early 1800s	1916	55	0
Arkansas	1840s	1981–1985 <sup>a</sup>	112	500
Florida	NA	1968	6	0
Illinois	1850	Feasibility study co	nducted; decided not to	o pursue restoration
Indiana	1930	1950s	Unknown	0
Kentucky	1850	1997-2002	1,541	11,000+
Louisiana	1842	1916	20	0
Maryland	late 1700s	Feasibility study co	nducted; decided not to	o pursue restoration
Michigan	1877	1914–1918	23	500-900
Minnesota	NA	1914–1935	27	200 b
Missouri	1865	2011–2013 a	108	130
New Hampshire	1867	1903	12	0
New York <sup>c</sup>	1847	1893-1906	332	0
North Carolina	late 1700s	2001-2002	52	150
Ohio	1875	Feasibility st	udy conducted; restora	ation pending
Ontario, Canada	late 1700s	1998–2001 a	460	900 b
Pennsylvania	1867	1913–1926	177	1,000
Tennessee	1865	2000-2008	201	450
Virginia	1855	2012-2014 a	75	200
West Virginia	1875	2016-Present	$24^{\rm d}$	Goal: 150
Wisconsin	late 1800s	1995–2016	100	250 b

<sup>&</sup>lt;sup>a</sup> Earlier restoration attempt(s) failed prior to the listed success

<sup>&</sup>lt;sup>b</sup> Population spread across several locations

<sup>&</sup>lt;sup>c</sup> New York re-evaluated restoration in mid-2000s; decided not to pursue another restoration

<sup>&</sup>lt;sup>d</sup> Currently in a multi-year active restoration effort

Table 6. Number (n) and percent (%) of Virginians responding to the prompt "Please tell me how well you are informed in the following areas related to elk: ..." Respondents indicated their knowledge on a 4-point Likert-type scale; the number in parentheses is the numeric value assigned to each response for coding purposes.

Question	•	Well ned (1)		Tell ned (2)	Some Inforn	what ned (3)	Not Inf		Dio	Know / ln't swer	Mean Score
	n	%	n	%	n	%	n	%	n	%	
Elk biology and behavior	144	4.5	339	10.5	1,031	32	1,698	52.7	9	0.3	3.3
Options and strategies used to manage elk populations	119	3.7	255	7.9	743	23.1	2,044	63.5	60	1.9	3.5
Laws and regulations that affect elk	203	6.3	308	9.6	653	20.3	2,021	62.7	36	1.1	3.4

# PHYSICAL CHARACTERISTICS

Elk display a number of physical features that allow them to adapt to diverse habitats, diets, and climatic conditions across regions. Body size and antler configurations can vary substantially depending upon an animal's inherited genetics, quality of nutritional intake, and the environmental conditions within which it resides. Despite amassing considerable knowledge about elk, especially of elk in the West, there is a significant need to learn more about ecological interactions of populations of restored elk and their physiological adaptations to climates and habitats in the East.

Elk are the second largest member of the deer family (Cervidae). A female (cow) elk can attain a weight in excess of 600 lbs. (272 kg.) (range: 375-660 lbs. [170-300 kg.]), whereas male (bull) elk occasionally top 1,000 lbs. (454 kg.) (range: 550-1300 lbs. [250-591 kg.]) (Hudson and Haigh 2002). Elk reach their full adult size and weight at 4 to 5 years of age (Hudson and Haigh 2002), but nutritional status ultimately determines size (Peek 1982). Weight in elk fluctuates throughout the year; a male may lose 20% of its body weight during the rut, whereas a female may shed 10% or more of her weight during lactation (Hudson and Haigh 2002). An adult bull elk may stand 5 ft. (150 cm.) tall at the shoulder; an adult cow will be slightly shorter, at 4 ft., 8 in. (135 cm.). Elk exhibit disproportionately long legs that enable them to move with ease over

rough terrain and through deep snow, which helps them access food resources that are not available to other wildlife (Hudson and Haigh 2002).

Elk maintain 2 distinct seasonal coats: the short reddish summer coat that is displayed between May and August is replaced by a heavier tawny-colored winter coat composed of coarse under-hairs that emerges fully in September and is shed the following May. Coat growth and shedding is triggered by hormonal response to photoperiod (day length) rather than temperature (Hudson and Haigh 2002). As is true with other deer, elk calves are born with and maintain a spotted coat throughout their first summer to help camouflage them until their first winter coat grows in.

Depending on the animal's state of maturity, males begin growing new antlers as soon as they shed the previous year's antlers, typically in March and into April. Mature bulls shed antlers earlier in the spring than do their younger cohorts. Male calves begin growing antlers when they reach 10 months old and often will display a single spike on either side in their second fall. Antler size reaches a maximum at 10 to 12 years of age, but will vary based on genetics, physical condition, and diet. The antlers of a healthy, mature bull will average about 28 lbs. (13 kg.), but can reach as much as 40 lbs. (18 kg.), and represent 6–8% of its body weight (Hudson and Haigh 2002).

Although elk have rather poor depth perception, they successfully detect motion and accommodate for visual shortcomings by using other well-developed senses. Their hearing is acute, they have an exceptional sense of smell, and their sense of taste is discriminating (especially in chemoreception) (Hudson and Haigh 2002).

# **HABITAT REQUIREMENTS**

Because of their absence from the East for over 100 years, most people view the North American elk as a "species of the West." Elk in the West typically are associated with large expanses of open public land shared with deer, cattle, horses, and other range species. Now that elk have returned to the East, this characterization of elk habitat is changing.

Elk require open areas, such as grasslands or fallow fields, where they congregate and forage by gazing. Forage quality and productivity in these habitats typically will be higher in years with abundant rainfall. The amount of open area required depends on the quality of forage available; higher quality forage reduces the percentage of open area needed. Generally, no less than 15% of an elk's home range should be open, either in one large patch or in several smaller areas (Larkin et al. 2004). Elk will also use very small areas (<1 acre [0.4 ha]) of open and/or mown grass if they can find desired forage. Openings that are partially forested or <40 acres (16 ha) in size are preferred because these sized areas allow elk to quickly escape into cover (Lyon and Christenson 2002). However, as canopy closure increases, herbaceous plant growth rates and forage quality decreases, thereby reducing suitability to elk.

Elk in Kentucky appear to be using forested lands more than expected, possibly due to increasing herd size, limitations on available acreage of suitable habitat (reclaimed mine lands), and/or because it provides cover to avoid increasing hunting pressure (Bowling et al. 2015). Elk also use forest stands to escape heat. Elk can tolerate temperatures as low as -4° F (-20° C) for extended periods and elk are well-adapted to cope with snow, but snow depth >18-24 inches (46-61 cm.) will influence habitat selection (Skovlin et al. 2002). Elk are not adapted to withstand prolonged heat (Hudson and Haigh 2002) and mature forests with a dense canopy provide shelter

for thermoregulation during the warmest parts of the day. Even with its summer coat, an elk generally will avoid being out in an open area when the temperature rises above 70° F (21° C). Elk cows, in particular, require areas where they can escape heat and birth their calf in isolation. Mature forests with a dense canopy provide this shelter, but cows will seek transitional areas between open grassland habitats and dense early successional cover as important calving sites (Peek 1982). Abundant succulent herbaceous vegetation must be available nearby to calving sites (Skovlin et al. 2002).

The quality of an elk's winter range can be a limiting factor on population growth, especially if elk do not migrate. Recent studies suggest that summer habitats and dietary quality also can be limiting (Christianson and Creel 2007). A lack of quality foods during spring and summer, a time during which resource requirements are high (e.g., lactation, antler development), can limit individual and herd conditions (Merrill 1994). Summer elk range should contain a sufficient number of large areas of diverse, high-quality forages to minimize overgrazing and allow natural plant growth and regeneration, while also providing forest cover nearby for shelter.

### FOOD AND RESOURCE USE

Elk have a 4-chambered stomach and therefore are true ruminants. They regurgitate and re-chew a cud (partially digested previously consumed forage) multiple times, extracting additional nutrients from this reprocessed food. Ruminants fall along a gradient from specialized browsers (e.g., deer) to mixed feeders (e.g., elk) to exclusive grazers (e.g., cattle; Figure 8). Being among the mixed feeders, elk can utilize a diversity of vegetative food resources as encountered on their home range.

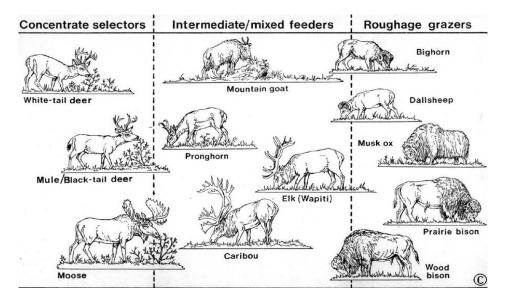


Figure 8. Classification of North American ungulate feeders based upon their utilization of woody or herbaceous vegetation (reproduced from Hoffmann 1982).

Evolutionary adaptations have allowed elk to utilize hundreds of species of plants and diverse habitats throughout their continental distribution, but their diet nearly always includes a mix of woody browse and grasses (Walters et al. 2010). From spring into early summer, elk select the most nutritious and digestible plants encountered. As grasses dry later in the summer, elk transition to forbs and legumes. In fall, woody browse material predominates their diet, but elk then shift to whichever foods are available during winter (Table 7). Relatively few studies of the diet of elk in the East have been conducted. Schneider et al. (2006) found elk in eastern Kentucky on reclaimed mine sites (similar to reclaimed mine lands in Virginia) use >40 different plant species. In areas where agriculture is prevalent, elk will consume crops opportunistically due to the high nutrition provided and ease of digestibility; corn (*Zea mays*), soybeans (*Glycine max*), winter wheat (*Triticum aestivum*), alfalfa (*Medicago sativa*), and fruit trees are foraged when accessible (DeCalesta and Witmer 1994, Schneider et al. 2006).

As noted earlier, food selection and quality can influence the movements, home range use, reproductive success (and thus population growth), and antler growth of elk (Hudson and Haigh 2002). Elk feeding on low-quality forage display lower individual weight gains, low fecundity, reduced pregnancy rates (including number of yearling cows breeding), decreased calf weight, increases in gestation times, and decreased calf survival, all of which can alter sex ratios (Cook 2002). In the eastern U.S., rainfall and the availability of water generally are not limiting and abundant quality and quantity of forage is available to elk populations. An adult elk typically requires about 10–20 lbs. (dry weight) of forage daily. Pregnant or lactating cows have greater nutritional demands and can consume 2 to 3 times more than this average, depending on the quality and availability of forage (Cook 2002).

Table 7. Frequency of occurrence (%) of food types found in fecal samples from elk inhabiting southwestern Kentucky from 2002-2003 (from Schneider et al. 2006).

Category	Summer	Fall	Winter	Spring	Annual
Grass	27	17.7	40	9.7	23.6
Forbs	34.4	21.8	23.7	26.9	26.7
Browse	23.2	41.9	17.8	46.1	32.2
Unknown	15.3	18.6	18.5	17.3	17.4

#### **ARTIFICIAL FEEDING**

Providing elk additional resources beyond what naturally is available may cause problems for an elk population. The digestive system of a ruminant relies on a symbiotic, or mutually beneficial, relationship between particular food items and certain microorganisms (bacteria, protozoa, yeasts, and fungi) that exist in the chambers of their stomach and aid in the breakdown and digestion of certain foods. The composition of this gastric microbe community changes gradually through the seasons, depending upon the availability of forage on the landscape (Hudson and Haigh 2002). When ruminants encounter forage to which they are not accustomed to at that time of the year, they cannot digest it properly due to the absence of microbes needed to help process that food type (Hattel et al. 2007). As a result, ruminants may develop acidosis (grain overload) and may die acutely or enterotoxemia (overeating disease) and may die of starvation despite having a stomach full of undigested material.

Providing supplemental feed during winter often will encourage elk to concentrate in high numbers in areas that cannot provide nutritionally adequate natural forage for the animals (Forrestal et al. 2012). Concentrating elk increases the chance of spreading disease via direct

physical contact among individuals (Schmitt et al. 2002, Rhyan and Spraker 2010) or via indirect means from exposure to infectious bodily fluids (i.e., saliva, urine, feces, etc.) and/or may expose them to higher predation risk in regions where large predators are present (Milner et al. 2014). Supplemental feeding of elk also can lead to or promote human-elk conflicts as herd size and density temporarily increase in response to the artificial resources being provided. A population sustained on supplemental resources will exceed what the habitat is able to support (i.e., the population exceeds biological carrying capacity); once this artificial support ends, the abnormally high concentration of elk often will negatively affect the native plant communities upon which the herd normally would depend, showing signs of overutilization and trampling. Furthermore, as the number of elk at a supplemental feeding site increases, the probability of elk-vehicle collisions and other human-elk conflicts increases as additional animals are drawn in from great distance to find and acquire needed resources (Inslerman et al. 2006). These ramifications explain why feeding wildlife is not recommended, and why feeding elk in Virginia is illegal.

### HOME RANGE AND MOVEMENTS

The size of an animal's home range (the area where an animal finds the food water and shelter it needs on a day to day basis and the core area(s) include places where the animal is found >50% of the time) is defined by the availability and location of its required resources, such as food, water, and shelter. Home range size also varies depending on season and the sex, age, and body condition of an animal. For elk, an average home range is about 12,000 acres (4,860 ha), but may span anywhere from 400-23,000 acres (162-9,315 ha) (Mysterud et al. 2001). Bull elk typically maintain larger home ranges than cow elk. Mature bulls in Pennsylvania displayed an average home range size of 13,120 acres (5,314 ha), whereas the range size of cows averaged 4,352 acres (1,763 ha) (Cogan 1987). Range size also can vary substantially between years. During 2004-2005 in Pennsylvania, mean home range size for bulls was 11,200 acres (4,536 ha) and 10,432 acres (4,225 ha) for cows (DeBerti 2006). Range size data for other recently restored elk populations in the East varied substantially. In Ontario, individuals of both sexes remained within an 8-sq. mile (5,120 ac; 2,074 ha) area surrounding their release site (Ryckman et al. 2010). Elk in Tennessee predominantly utilized small core areas that averaged 1,950 acres (790 ha) in size, but maintained a large home range (17,540 acres [7,104 ha]; Lupardus 2005). In Kentucky, cows used 3,954 acres (1,601 ha) annually, whereas range sizes among bulls were highly variable, spanning between 988-29,652 acres (400-12,009 ha) (Zyzik and Porter 2005, KDFWR 2008).

Between 2012 and 2017 in Virginia, elk have displayed a different home range pattern from those observed elsewhere. The average home range among males (3,710 acres [1,503 ha]) was smaller than that observed in females (5,894 acres [2,387 ha]), a condition that has remained consistent across all years (Figure 9). Home range size was smallest during the winter for both sexes (Figure 9). Home range among females was largest just prior to calving season when they travelled away from the herd to give birth, but became quite small post calving season. When young calves are sedentary (a few weeks), cows must return to feed them several times a day and will not travel far from their bedded calf, thereby reducing their range size.

#### **MOVEMENTS**

Given the widespread and ready availability of resources within habitats of the East, most biologists believe that the elk originally occupying this part of the historic range did not migrate. Similarly, elk reintroduced into eastern ranges have not displayed migratory tendencies (Irwin 2002), despite having come from populations in the West where seasonal migration is the norm. Elk in the western U.S. typically move 10-125 miles (16-201 km) seasonally, from their high-elevation summer ranges down to lower elevations that are characterized by less snow and greater available forage during winter (Berger 2004, Smith 2007, White et al. 2010). Although elk in the East exhibit small seasonal range shifts, their core areas generally remain stable.

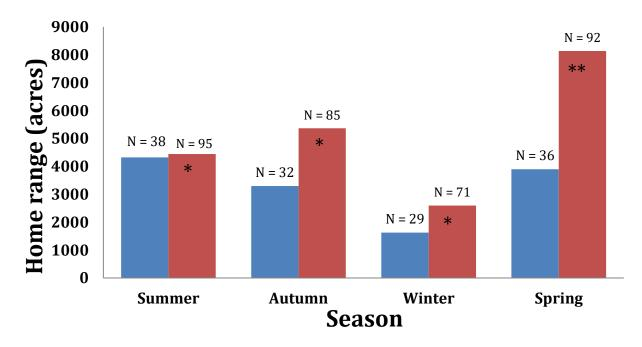


Figure 9. Average seasonal home range size of bull (blue) and cow (red) elk in Virginia during 2012–2017 (\* = significant difference at p = 0.05, \*\* at p = 0.01).

Both male and female elk will make occasional temporary excursions of up to 25 miles (40 km) from their normal home range, but nearly all will return to the same area of activity. Here in the East, long-distance movements often are associated with breeding activities rather than purposeful migrations, but young elk (1.5–2.5 years old), particularly bulls, commonly disperse considerable distances from their natal range; among elk populations in the East, dispersals typically range from 2-15 miles (3-24 km) (Ryckman et al. 2010). Most of the elk translocated from Kentucky and released in Virginia have remained in the general vicinity of the Buchanan County release site. Of the 75 animals released, 54 remained close to the release site; 21 elk travelled >5 miles (8 km) (the minimum distance needed to exit Buchanan County) and 7 elk moved >12 miles (19 km) (the minimum distance needed to exit Virginia) (Figure 10). However, because total distance travelled is not always a straight-line movement, many of these long-distance movements remained completely within Buchanan County. Only 5 animals actually left the ERA; 2 went back to Kentucky (1 of which immediately returned to Virginia), 1

went north into West Virginia, and 2 went south into Russell County but stayed to the north-west of the Clinch River and returned to the Virginia coal fields region (Figure 10).

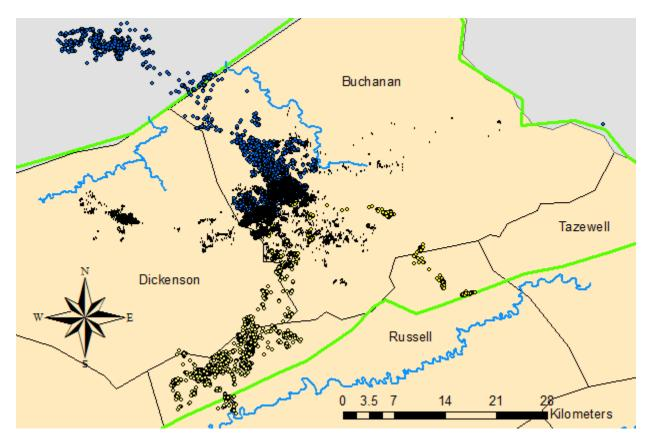


Figure 10. GPS radio-collar locations for 75 elk fitted with GPS transmitters for the period 2012-2017 in and adjacent to the Buchanan County, Virginia, release site. Animal locations that left the Elk Restoration Area are enlarged and colored (blue left Virginia, yellow entered other Virginia counties. Virginia's coal region is outlined in green, and major waterways are portrayed in blue.

#### **POPULATION DYNAMICS**

#### REPRODUCTION AND BREEDING

Unlike white-tailed deer, reproduction in elk is more prolonged, starts at an older age (i.e.,  $2\frac{1}{2}$  rather than  $1\frac{1}{2}$  years of age), and rarely produces more than a single calf; twins in elk are very rare and account for <1% of all births (Raedeke et al. 2002). As polygamous breeders, bulls begin to gather groups (harems) of cows and calves during early fall and breed from late September through early October. During the 21-day estrus cycle exhibited by cows, they are receptive for only a few hours (Hudson and Haigh 2002). In contrast to other comparably sized mammals, elk exhibit relatively short periods of gestation and lactation. Cows give birth during late May or early June after an average 247-day gestation period (range: 243 to 258 days); calving within a herd typically peaks around June  $1^{st}$  (Hudson and Haigh 2002).

Newborn calves weigh between 33-49 lbs. (15-22 kg.); males typically weigh more than females at this stage (Peek 1982, Hudson and Haigh 2002). Calves generally are weaned by 110 days, but often begin eating forage soon after birth to stimulate the development of the microflora in their rumen. By the time a calf is one year old, its average weight will be about 300 lbs. (140 kg.). At the time of birth, the sex ratio of calves favors males, even within populations that are not hunted, whereas adult populations typically display a larger female component (Raedeke et al. 2002). A typical adult sex ratio for elk ranges from 30-70 bulls per 100 cows, with fewer males in hunted populations (Geist 2002).

Food quality and availability, as well as nutritional stress brought on by changes in population density, can influence fertility rates in elk. When located on optimal habitat, newly established elk populations often exhibit high reproductive success, and breeding among yearling (1.5 years old) females is common (Raedeke et al. 2002). Adult cows (>3.5 years old) typically display annual pregnancy rates >90%, whereas the percentage of bred yearling cows averages 18%, but can vary between 0-48%. It is very rare for calves in their first fall (3-4 months of age) to breed (Raedeke et al. 2002). In Kentucky, calving rates initially were lower than anticipated (40-66%), but now have stabilized at a rate (89-92%) higher than that observed in the source herd in the West (Larkin et al. 2003). Biologists with KDFWR attribute this temporary reduction in calving rate to the stress of translocation.

In late August and after the velvet is shed from their antlers, males begin to spar and compete for dominance within the herd. Dominant bulls attract females by bugling, disseminating pheromones produced in several glands and in their urine, and wallowing in shallow mud pools (Geist 2002). Bulls undergo extreme changes in body condition prior to and during the rut, including an increase in neck size and mane length (pre-rut) and a loss of body weight of up to 20% as the rut progresses (Hudson and Haigh 2002). Male competition usually occurs without direct physical altercation, relying instead upon threats and intimidation. Mature bulls will chase subdominant bulls to restrict access to their assembled harem of cows. However, when two bulls are of equal stature, the battle for dominance often becomes a physical wrestling match using their antlers as tools of engagement. Although wounds about the neck and face are common, death rarely occurs (Geist 2002).

#### SURVIVAL AND CAUSES OF MORTALITY

In the absence of hunting, elk may live >20 years, but average life expectancy generally is lower (Peek 1982). Life expectancy in bulls (13-14 years) typically is lower than that observed in cows (may reach >21 years), due primarily to the stress, weight loss, and other physical effects of rutting activity prior to the onset of winter (Raedeke et al. 2002). The principle source of mortality in most elk populations is loss associated with hunting and wounding loss (Brodie et al. 2013). Other mortality factors include predation by large carnivores and malnutrition, especially in severe winters (Peek 1982, Raedeke et al. 2002). For elk that persist in low-quality habitat, malnutrition can be a significant factor in mortalities (Cook 2002). Early in Kentucky's restoration effort, 49% (n [the number of respondents] = 71) of the documented mortalities were due to capture-related causes, whereas auto collisions, meningeal worm infections, and poaching accounted for most non-capture related mortalities (Larkin et al. 2003).

Unlike western states where wolves (*Canis lupus*) and cougars (*Puma concolor*) are present and capable of taking down an adult elk, here in the Appalachian Region, large predators capable of pursuing an adult elk, are not present, so humans represent the primary mortality

factor for healthy adult animals. Other than hunting, the biggest natural mortality factor for most elk populations is predation on calves (Keller et al. 2015). Because the predator community in the East is limited primarily to black bears (*Ursus Americana*) and coyotes (*Canis latrans*), calf mortality due to predation is substantially lower than that observed in western North America (Figure 11; Thorne et al. 1976, Yarkovich et al. 2011, Keller et al. 2015). Among restored elk populations in the East, calf survival varied among states from 60% in North Carolina to 77% in Kentucky to a high of 82% in Pennsylvania (Keller et al. 2015). Because calf survival has strong implications on elk population viability and growth, managers often seek ways to limit calf predations (Raedeke et al. 2002, Sargeant and Oehler 2007).

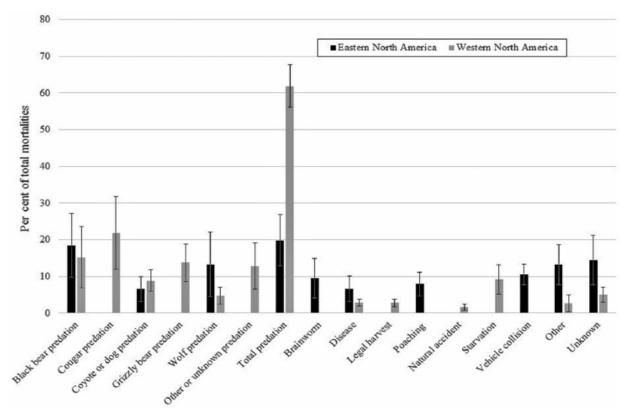


Figure 11. Source and percent (with 95% confidence) of total elk calf (0-1 years) mortality in eastern (black bars) vs. western (gray bars) North America; significant differences among regions are indicated by non-overlapping error bars (from Keller et al. 2015).

Given the lower risk of predation among adults, harvest by hunting has become an essential means to attain and maintain desired herd quality (e.g., density, sex ratio, physical condition) and optimal population size. However, elk often will change behavior following exposure to a predator-related threat, including recreational hunting (Proffitt et al. 2009). Where elk are exposed to hunting pressure, they often become more nocturnal, begin using habitats with fewer openings, increase their rates of movement, or congregate in smaller groups, all of which can affect public viewing negatively (Proffitt et al. 2009).

Disease and parasites also represent potential mortality factors for elk. Prominent among the diseases of concern with elk is Chronic Wasting Disease (CWD), an infectious, progressive, and fatal disease affecting the brain and nervous system of cervids. The infectious agent that causes CWD is a protein called a prion, which can be transmitted directly from infected to healthy animals or transmitted indirectly via either contact with infectious bodily fluids excreted by infected individuals or soil contaminated with prions deposited by infected individuals (Plummer et al. 2018). In Virginia, surveillance for CWD began in 2002 when the disease was first detected in deer east of the Mississippi River. CWD was confirmed in northwestern Virginia in 2009 (Figure 12), approximately 350 miles from the ERA, and disease management protocols have been enacted to limit its spread throughout the remainder of Virginia. In response to the presence of CWD in Virginia, DGIF instituted specific management actions, including:

- restricting movement of captive cervids (2002);
- revising CWD surveillance and response plans to address risks imposed from adjacent states (2005, 2012, 2014);
- prohibiting feeding of wildlife within the ERA and within the CWD containment area;
- restricting import of certain portions of hunter-killed cervids from areas with CWD (2005) or from enclosures intended to confine deer or elk (2013); and
- prohibiting the possession or use of deer scents and lures that contain natural deer urine or other bodily fluids used for the purposes of taking, attempting to take, attracting, or scouting wildlife (2015).

Beginning prior to the restoration, in 2001, all elk harvested via recreational hunters, dispatched, or found dead must be screened for CWD; to date, none of those examined have tested positive for CWD.

Elk used in the Kentucky restoration (and thus the source for Virginia's program) came from donor herds in Arizona, Kansas, North Dakota, New Mexico, Oregon and Utah. Prior to release, all involved elk underwent some disease testing (Bowling et al. 2015).

Meningeal worm is a native parasitic nematode for which gastropods (snails, slugs) and cervids serve as hosts. During a part of its life cycle, larvae infect cervids when a deer or elk incidentally consumes an infected gastropod. The larval parasite then is shed in their feces, exposing gastropods to infection, thus completing the life cycle. Although very common in many populations of white-tailed deer (albeit in different densities), infection with these larvae has little to no ill effects on deer, due to the larvae's different behavior in white-tailed deer compared to the behavior of the worm in elk. Thus, when elk incidentally consume affected gastropods, aberrant migration of *P. tenuis* larvae in brain tissue can result in neurological ataxia, mentation changes, emaciation, and eventual death.

Although rates of brain worm infection vary greatly, this parasite represents a known mortality risk for elk in Virginia, and therefore its effects need description and consideration in population modeling and growth expectations. Early in Kentucky's restoration program, managers attributed 23% of known non-capture related mortalities to meningeal worm and observed higher rates of prevalence in younger age classes (Larkin et al. 2003). In Michigan, brain worm accounted for only a minor portion (3%) of overall mortalities in elk, but, like Kentucky, managers reported higher mortality among young animals (Bender et al. 2005). Biologists in Missouri attributed 33% of mortalities from 2011-2013 within their restored elk herd to *P. tenuis* (Chitwood et al. 2018).

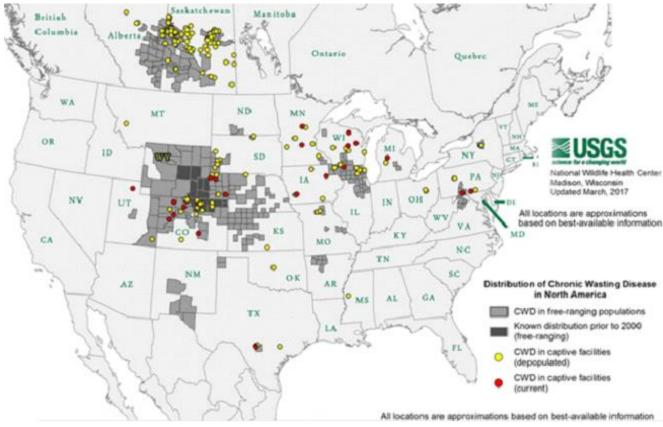


Figure 12. Locations (counties, captive cervid facilities) in North America where Chronic Wasting Disease has been detected. Map by USGS, National Wildlife Health Center (<a href="http://www.nwhc.usgs.gov/disease\_information/chronic\_wasting\_disease/">http://www.nwhc.usgs.gov/disease\_information/chronic\_wasting\_disease/</a>).

#### POPULATION VIABILITY, GENETIC DIVERSITY, AND GROWTH

If a population is to persist, without negative effects associated with inbreeding, the population must attain and maintain a minimum number of individuals. Estimates of what constitutes a "minimum viable population" (MVP) — the minimum number of animals necessary to constitute a genetically and biologically diverse population that is self-sustaining vary widely. Estimating MVP often is difficult due to factors that contribute to faulty modeling, including identifying the proper size of area over which estimation should be made and its relation to typical range size, especially in large animals (Reed et al. 2003). For elk, estimates for MVP range from a low of 50 individuals to as many as a 1,000 (McCullough et al. 1993). McClafferty (2000) suggested that MVP for a restored elk population likely falls between 90 to 500 individuals (+ 360). However, Kalb and Bowman (2017) postulated that, because cervids are highly adaptable, as few as 5-10 individuals may be sufficient to sustain a healthy population. Such low MVP numbers certainly are not desirable, but they suggest that when founding elk used in restoration efforts are genetically diverse, they likely display sufficient diversity to avert most concerns about long-term population survival. Although the exact genetic composition of Virginia's current elk population has not been determined, adequate diversity likely exists given that Kentucky (the source of animals used in Virginia's restoration) obtained animals from multiple source populations during it 5-year restoration effort. Anticipated movement between, and breeding activity among, different elk populations across Kentucky, Tennessee, Great

Smoky Mountain National Park, Virginia, and West Virginia have the potential to enhance genetic diversity, ultimately representing a meta-population within the greater Appalachian Region.

Although Virginia's founding elk population continues to grow, it cannot do so indefinitely if confined to a particular area. Elk are a density-dependent species — growth of the population will slow as the availability of essential habitat resources (primarily food) decreases in response to an increase in population size (Raedeke et al. 2002). *Biological carrying capacity* (BCC) is a metric used to describe the number of individuals of a species that a habitat can support where both the condition and health of the habitat and the animals inhabiting that area remain favorable. If the number of individuals exceeds this threshold, qualities of the habitat begin to decline (e.g., creation of a browse line from the foraging of overabundant deer), individual or herd condition begins to decline (e.g., evidence of malnutrition appears, fewer offspring produced), or both may arise. Although useful to managers as a conceptual means to estimate the maximum number of animals that management activities could allow on an area, it rarely forms the basis for establishing population management goals today. (Hui 2006). The BCC for elk in the East generally remains unknown, yet it varies considerably from habitat to habitat and from year to year. In general, as the quality of habitat increases, so does the number of elk it can support.

In theory, once a population reaches BCC, the average annual rate of population growth ( $\lambda$ ) will fall to zero. For elk, food quality and availability affect recruitment and survival of calves, resulting in a low rate of population growth when food is limited (Raedeke et al. 2002, Skovlin et al. 2002). When population density is low and resources are abundant, elk populations that are not hunted may achieve a maximum growth rate of 28% per year (Eberhardt et al. 1996). Colonizing populations of elk in California and Washington exhibited annual population growth rates of 1.30 and 1.34, respectively (Raedeke et al. 2002). Based on such rates of increase, an elk population under optimum conditions in excellent habitats could double in size every 2-3 years (Figure 13). However, ideal conditions are not the norm and elk populations typically are prone to a variety of mortality factors, which reduce population growth to between 1.10 and 1.18. Unlike white-tailed deer, which can double their population every year when inhabiting excellent habitat conditions, elk populations frequently require >4 years to double in size (Popp et al. 2014). Among restored eastern elk populations, mortalities stemming from brain worm, vehicle collisions, legal harvest, and poaching have kept  $\lambda$  below 1.15 (i.e., for every 100 animals alive at the end of a year, 115 would be expected the following year).

Examples exist where annual growth rates reach as high as 1.30, but these rates typically are not uniform across an entire state and are not sustainable, thus they reflect no more than a single year or short-term estimate (Raedeke et al. 2002). Most populations do not experience continual or consistent growth either, as rates fluctuate year to year depending on weather, habitat condition, or incidence of predation. The long-term average rate of growth of restored elk populations in the East (of those exhibiting growth) has been  $\lambda \approx 1.07$  (Figure 13). Currently Virginia biologists estimate that there are 200-250 elk in the state. Elk in areas not exposed to hunting and where natural mortality is low should display higher growth rates than exploited populations (Popp et al. 2014).

Population size and growth substantially will influence when potential benefits associated with elk (e.g., viewing, hunting) can be achieved; in general terms, benefits likely will not become viable until the population reaches a critical minimum threshold. Among programs in the East that have restored elk during the last 35 years, an average of nearly 11 years (range: 6

[KY] to 17 [AR]) passed, post- re-introduction, before the population had grown to ≥300 animals and could sustain hunting (Kentucky Department of Fish and Wildlife Resources 2018, Arkansas Game and Fish Commission 2018). Even after reaching this threshold, many of these programs restricted harvest to the take of a select number of bulls during the first few years of implementing a hunting program (Popp et al. 2014). In response to a question about unanticipated outcomes related to restoration of elk populations, managers shared their sentiment that it took longer than anticipated for them to achieve hunting goals and that, once a hunting program had been implemented, other desired goals also were delayed or affected negatively (e.g., viewing opportunities; Hurst and Parkhurst 2018b). As noted earlier, elk alter behavior in response to hunting pressure and will seek out parts of the range that provide better cover or protection against detection, which can reduce viewers' ability to find and observe elk where hunting is allowed.

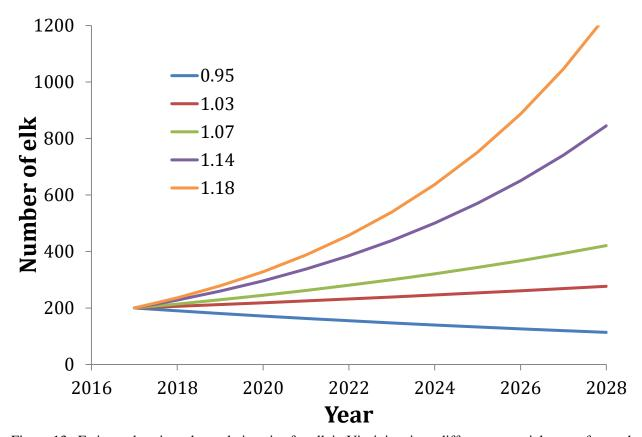


Figure 13. Estimated projected population size for elk in Virginia, given different potential rates of growth  $(\lambda)$ , as derived using 2017 population status data.

# **ELK SUPPLY**

### HABITAT AND LAND USE

The value of habitat for elk throughout SWVA depends on its current use and physical features. Because elk prefer to forage in open non-forested areas, the abandoned or reclaimed mine lands, natural gas well pads, old-field meadows, mowed grassy pastures, and agricultural lands found in this region all would be attractive to elk. Agricultural lands certainly provide an abundance of high quality forage, but use of such parcels as foraging sites by elk can lead to conflicts with producers.

A dramatic increase in the surface extraction of coal during the late 1990s and early 2000s across the Appalachians, and the subsequent land reclamation of previously mined lands, created ideal elk habitat (Figure 14). As a result, these reclaimed lands became sites where elk restoration efforts in Kentucky, Tennessee, and Pennsylvania occurred. Given the successes witnessed in these states, similar areas in SWVA and now in West Virginia are being used and are expected to perform equally well as elk habitat. Buchanan, Dickenson, and Wise Counties in Virginia possess an abundance of historic, current, and/or proposed mining sites, which should provide quality elk habitat, if properly managed. It also represents largest contiguous acreage of potentially suitable elk habitat with a low probability for human conflict.

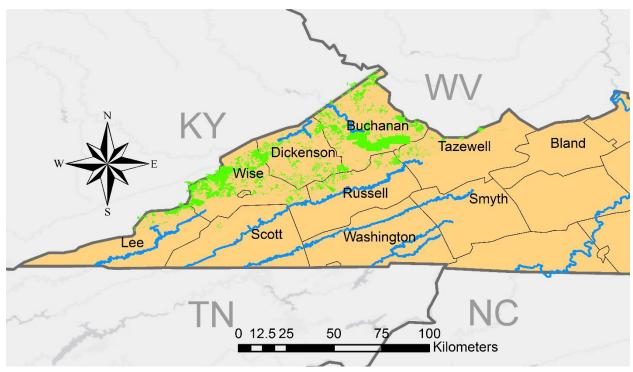


Figure 14. Distribution of reclaimed, abandoned, and current mine lands (green) in southwest Virginia. Navigable waterways are shown in blue.

Theoretically, the potential for human-elk conflict will be lowest in areas with low human population density and designated lands for the needs of elk. In comparison to other regions of the Commonwealth, SWVA exhibits some of the lowest human densities (Table 8) and

proportionally less developed land per county in the state (Table 9). Existing land use in SWVA varies considerably among counties. Within the ERA acres farmed and cattle produced both are low when compared to other counties in the region (Table 8). In contrast, lands dedicated to agriculture (corn, wheat, soybean, Christmas tree, and fruit production) and cattle farming in neighboring Tazewell, Russell, Scott, Smyth, and Washington Counties all are significantly higher (Figure 15, Table 8). In addition some growers and producers have entered small markets on small acreages where conflict could pose a greater individual impact on the owner's finances.

TABLE 8. Human population density (people/square mile), presented by a county's rank in the state, and selected attributes of agricultural standing, as reflected in the county's absolute (and quartile) rank among counties in Virginia.

County/ City	Density (people/ mile <sup>2</sup>	State Rank <sup>a</sup>	Head of Cattle	State Rank <sup>b</sup>	Acres in Forage Crops*	State Rank <sup>b</sup>	Acres Under Cultivation*	State Rank <sup>b</sup>
Bland	19	130 (4 <sup>th</sup> )	15,662	35 (2 <sup>nd</sup> )	11,176	45 (2 <sup>nd</sup> )	**	86 (4 <sup>th</sup> )
Buchanan	49	104 (4 <sup>th</sup> )	651	86 (4 <sup>th</sup> )	817	85 (4 <sup>th</sup> )	**	94 (4 <sup>th</sup> )
Dickenson	48	105 (4 <sup>th</sup> )	1,488	72 (3 <sup>rd</sup> )	1,790	71 (3 <sup>rd</sup> )	14	92 (4 <sup>th</sup> )
Lee	60	96 (3 <sup>rd</sup> )	28,376	20 (1st)	20,957	25 (2 <sup>nd</sup> )	828	57 (3 <sup>rd</sup> )
Russell	64	94 (3 <sup>rd</sup> )	55,987	7 (1 <sup>st</sup> )	26,305	19 (1st)	386	72 (3 <sup>rd</sup> )
Scott	43	110 (4 <sup>th</sup> )	28,259	21 (1st)	24,599	21 (1 <sup>st</sup> )	225	79 (4 <sup>th</sup> )
Smyth	73	85 (3 <sup>rd</sup> )	65,365	4 (1st)	28,169	15 (1st)	660	63 (3 <sup>rd</sup> )
Tazewell	89	75 (3 <sup>rd</sup> )	37,199	15 (1st)	21,437	23 (1 <sup>st</sup> )	DD	78 (4 <sup>th</sup> )
Washington	99	70 (3 <sup>rd</sup> )	67,259	3 (1st)	40,325	5 (1st)	381	74 (4 <sup>th</sup> )
Wise	104	68 (3 <sup>rd</sup> )	2,587	68 (3 <sup>rd</sup> )	2,587	68 (3 <sup>rd</sup> )	35	90 (4 <sup>th</sup> )
City of Norton	538	44 (2 <sup>nd</sup> )	NA	NA	NA	NA	NA	NA
City of Bristol	1,348	29 (1 <sup>st</sup> )	NA	NA	NA	NA	NA	NA

<sup>&</sup>lt;sup>a</sup> Out of 133 counties and independent cities

<sup>&</sup>lt;sup>b</sup> Out of 98 counties

<sup>\*</sup> Corn used as an index for acres under cultivation. Other commodities vary in scale by region.

<sup>\*\* =</sup> insufficient data available

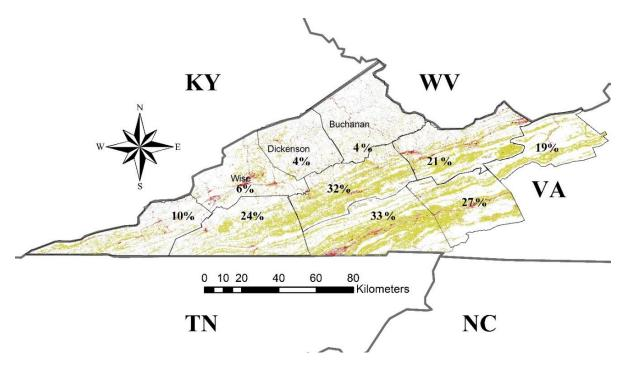


Figure 15. Location and spatial distribution of land classified as "farmed land" (comprised of Land Use and Land Cover types: cultivated crops, hay, or pasture [shaded yellow]) and "developed land" (shaded red) in 10 counties in southwest Virginia. Number superimposed over each county indicates the proportion of total land area (%) in that county classified as "farmed land." The map was generated using data from the 2011 USGS land-use and land cover database.

Table 9. Percent of total land area in a county in 6 classifications of land use for 10 counties in southwest Virginia. Data for mining obtained from 2010 report by the Virginia Department of Mining and Minerals. Area of developed, herbaceous, forest, and wetland are derived from the 2011 U.S. Geological Survey, National Land Cover Dataset (NLCD); farmland data obtained from a (2007) Virginia Base Mapping Program.

County	Farmlands	Developed	Forests	Herbaceous	Mine Land	Wetlands & Water
Bland	19%	3%	76%	2%	0%	0%
Buchanan	4%	9%	79%	6%	2%	0%
Dickenson	4%	7%	80%	7%	1%	1%
Lee	10%	7%	62%	20%	1%	0%
Russell	32%	7%	56%	4%	0%	0%
Scott	24%	8%	61%	7%	0%	0%
Smyth	27%	5%	66%	2%	0%	0%
Tazewell	21%	8%	64%	6%	0%	0%
Washington	33%	8%	57%	2%	0%	0%
Wise	6%	8%	68%	11%	6%	0%

#### ACCESS

When land is in private ownership, habitat management is at the discretion of the owner (or designated manager). Across the 3-county ERA, the majority of land is in private ownership (Figure 16). Although habitat quality frequently reflects the level of investment made by owners, ownership also has significant implications on access. Having access to areas where elk reside will be a critical determinant of whether Virginians are going to realize certain benefits associated with elk restoration. As a part of the study conducted to produce this management plan, a recently completed telephone survey of landowners who owned >10 acres in SWVA found that 33% (n = 413) of landowners currently granted non-family individuals access to their land for wildlife viewing. Of those who allowed access, 2% (n = 7) charged a fee to do so. The survey also found that 48% (n = 605) of these landowners currently allowed hunters access to their land for hunting; only 4% (n = 23) charged hunters a fee for this access (Hurst and Parkhurst 2018a).

Now that an elk herd is becoming established in SWVA, many (58%, n = 727) of these same respondents expressed a likelihood ("somewhat likely" to "very likely") that they would allow access to their land in the future for wildlife viewing purposes. Although most landowners (82%, n = 598) indicated they probably would not charge potential viewers a fee, the mean assessment among those who expressed an intent to require payment was \$23.95 (median = \$12.50) per user per visit (Hurst and Parkhurst 2018a).

A different trend emerged when questioning landowners who held >10 acres in SWVA regarding whether they would provide access to elk hunters; many (47%, n = 582) indicated they likely would not allow access to their land for hunting. However, of those likely to provide access, most (74%, n = 383) indicated little likelihood of charging hunters an access fee to hunt elk; in fact, 67% (n = 348) of respondents stated no intent at all to charge an access fee. Of those likely to charge a fee to hunt elk, the mean fee charged per visit would be \$217.78 (median = \$100) (Hurst and Parkhurst 2018a).

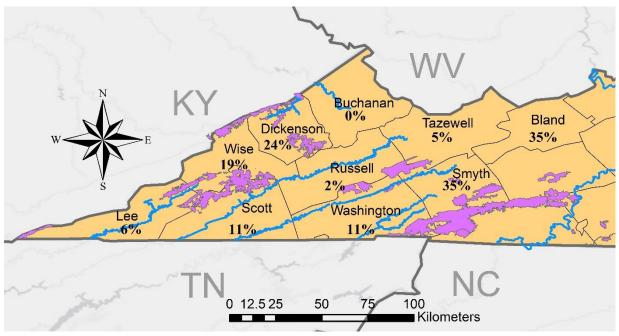
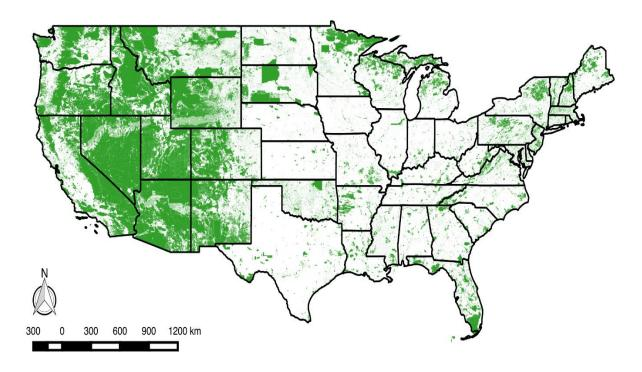


Figure 16. Distribution (shaded purple) and percent of total land area in a county designated as "public land" or managed as public hunting land within 10 southwest Virginia counties. Navigable waterways are shown in blue.

# ELK-RELATED DEMANDS AND EXPECTATIONS

As managers restore elk populations in the East, they are confronting an array of realities that can create significant management challenges, some of which have the potential to influence whether certain desired benefits can be attained and by whom. Unlike their counterparts in the West, one of the more serious issues managers face is ownership of lands on which elk herds exist. In western states, where elk predominantly are dispersed across vast tracts of public land (Figure 17), managers work primarily with a relatively small number of governing entities or agencies to formulate management strategies, and involvement with private individuals occurs mostly with owners of large tracts. Given this ownership pattern, recreationists typically have easy access to the elk resource. In contrast, land ownership patterns in the East are very different. The amount of land in public ownership is much less in the East (Figure 17), so a considerable proportion of the suitable elk habitat likely lies in private hands. Working with private owners to develop meaningful management strategies is made more difficult when other attributes of private ownership are examined — a trend toward smaller parcel size (and hence a need to work with many owners), high turnover in land ownership, significant disparity among owners in management goals and objectives, few parcels receiving any form of land management, and far greater population densities. The ability to reach consensus on desired management goals and outcomes is far more complicated as the number of parties involved increases.



Source: U.S. Geological Survey, Gap Analysis Program (GAP). May 2016. Protected Areas Database of the United States (PAD-US), version 1.4 Combined Feature Class.

Figure 17. Distribution of land in public ownership across the U.S. as of 2016.

Similar disparities exist when contrasting the likelihood of human-elk interactions between the West and East. Given the strong migratory behavior western elk display (i.e., occupying high elevation publicly-owned ranges in late spring, summer, and early fall, and returning to the more urbanized valleys primarily during winter), the likelihood of direct human-elk interaction is low throughout portions of the year. The incidence of human-elk interactions is more related to migration routes and seasonality overall. Given the suite of eastern land ownership attributes discussed above, together with the reality that easterners are generally less familiar with elk, the likelihood for human-elk interaction is greater. Although this may afford certain advantage relative to tourism interests (close proximity to population centers, associated infrastructure, and facilitated mobility), the potential for conflict is also greater.

Therefore, decisions on how best to manage the elk resource must be based on an evaluation that identifies benefits that might be attained (and by whom) from having elk, as well as an assessment of the potential risks and/or costs borne by those who live in close proximity with elk. In many cases, decision-making requires some form of prioritization or weighting potential costs and benefits in ways that accurately reflect the values and desires expressed by Virginia's various stakeholders.

As part of the recently completed telephone survey (Hurst and Parkhurst 2018a), Virginians were asked to identify how important they viewed various considerations when making decisions about managing elk. This list of potential considerations was ranked by the percent of respondents who indicated each was important (either "very important" or "somewhat important" in guiding management decision-making (number in parentheses = % indicating "important"):

1) private property rights and access issues (64%);

- 2) opportunities to use elk for education (62%);
- 3) the right of elk to exist as part of ecosystem (58%);
- 4) the desires of residents (57%);
- 5) impacts and costs of damage from elk (51%);
- 6) opportunities to view elk (49%);
- 7) impact elk may have on changing residents' way of life (43%);
- 8) opportunities to hunt elk (40%);
- 9) economic profitability (33%).

Interestingly, residents from within the 3-county ERA placed greater importance on all considerations (except "opportunities to hunt elk" and "impacts and costs of damage from elk") than did residents from other parts of Virginia — local residents placed similar importance on the 2 exception considerations. All respondents, regardless of location, viewed "the right of elk to exist as a part of the ecosystem" as important (Hurst and Parkhurst 2018a).

Only minor differences in ranked importance of considerations emerged when distinctions among stakeholder groups were examined. The most prominent difference in one's view of what constituted an important management consideration occurred between people who identified themselves as a hunter or conservationist and those who identified themselves as a home gardener, forester, or agricultural producer. Hunters and conservationists viewed "opportunities to view elk" as more important than (91% vs. 76%) did home gardeners, foresters, or agricultural producers. Hunters and conservationists also considered "opportunities to hunt elk" (92% vs. 71%) as more important than did home gardeners, foresters, or agricultural producers. Apart from this attitudinal departure, respondents in all stakeholder groups revealed similar ratings of importance for the listed considerations.

#### HUNTING DEMAND

In spite of the decline in the number of licensed deer hunters nationally, state agencies do not have concerns about having sufficient hunting effort to manage elk properly. In fact, the demand for opportunities to hunt elk, including in the East and in Virginia specifically, has increased dramatically. The number of hunters across North America who pursued elk increased from 552,773 in 1975 to 834,402 in 1995, a 51% increase (Toweill and Thomas 2002). Elk hunters throughout the U.S. are willing to pay a fee to enter lotteries in the hope of drawing an elk tag, knowing that additional fees will come if a tag is drawn (Table 10). States that manage elk populations in the East cannot satisfy the existing demand for elk hunting, given the relatively small number of elk on the landscape. Kentucky, a state that has become attractive among elk hunters due to the size of its herd, now receives about 70,000 tag applications (@ \$10.00 each) every year, but, to assure population viability, can provide only 900–1,000 tags to hunters (Kentucky Department of Fish and Wildlife Resources 2018). In Tennessee's first elk hunt (2009), nearly 10,000 individuals applied (@ \$10.00 each) to secure 1 of 6 available tags; now in the 9<sup>th</sup> year of Tennessee's program, elk hunters will be competing (@ \$12.00 each) for 14 available tags (Tennessee Wildlife Resources Agency 2018). Similar demand exists in Pennsylvania, where 25–30,000 hunters annually apply (@ \$10.70 each) for about 100 elk tags (Pennsylvania Game Commission 2018). In Wisconsin's first elk hunt after their restoration, the state drew 38,500 in-state applications for an elk tag.

DGIF anticipates that the demand for elk hunting in Virginia, from both residents and non-residents, would be similar to that witnessed in other eastern states and that demand will exceed the availability of elk tags. In a recent survey of licensed Virginia hunters, many respondents indicated that, if given the opportunity, they would travel to SWVA to hunt elk during an open season (54% [n = 471] during firearms, 44% [n = 358] during muzzleloader, 35% [n = 278] during archery) (DGIF Hunter Survey 2016). A telephone survey of Virginians conducted as a part of the development of this management plan found that 75% (n = 917) of hunters who predominantly reside in SWVA were likely to travel to Buchanan County expressly to hunt wild elk (Hurst and Parkhurst 2018a). A higher percentage (76%, n = 784) of respondents from SWVA were likely to travel within the region to hunt elk than were respondents (69%, n = 131) from outside of the 10-county area likely to come to SWVA.

Reasons to explain why the demand to hunt elk in Virginia remains high are numerous and diverse. People like to hunt elk for the recreational value it affords, the challenge presented, to experience nature while hunting, the opportunity to tag a trophy-quality animal, the opportunity to use different hunting methods (e.g., archery, various firearms), and for sustenance (Peterson 2004). The fact that elk meat, like that of most other wild cervids, is low in fat and high in protein contributes to its value among hunters. Additionally, given the size of an elk when compared to white-tailed deer, the return per effort in terms of volume of meat obtained is substantially greater for each elk harvested (on average, an elk will yield ~40% of the live weight of the animal in deboned meat [Field et al. 2003]). Thus, especially for hunters who have limited time available to hunt, successfully taking an elk "fills the freezer" quicker than pursuing deer.

Recent national polling found that 74% of Americans surveyed expressed support for recreational hunting, and 95% believed people should be allowed to hunt if they do so legally (Responsive Management 2011). Results from our recent telephone survey of Virginians mirrored this national trend, where most Virginians (83%, n = 2843) indicated they supported the use of recreational hunting to manage elk populations (Table 11; Hurst and Parkhurst 2018a). However, support varied depending on whether the respondent hunted. In our recent telephone survey, 76% (n = 1496) of all respondents believed preserving the tradition and heritage of hunting elk in Virginia was important ("Very Important" or "Somewhat Important"), whereas 91% (n = 1108) of hunters indicated this was important. Most respondents (89%, n = 2841) also supported ("Very Important" [59%] or "Somewhat Important" [30%]) the opportunity to hunt elk for food. In contrast, the opportunity to take a trophy animal was less acceptable to the public, as only 57% (n = 1816) believed this was an important reason to hunt elk (28% "Very Important," 29% "Somewhat Important"); because one-third of all respondents (33%, n = 1069) responded "Not at All Important," trophy hunting is likely to be a divisive issue.

Table 10. Costs (\$) associated with acquisition of elk hunting tags for residents and non-residents and whether preference points are awarded in states where elk hunting is permitted. Costs presented reflect 2016 fee structures, as reported on state agency websites.

State	Resident Lottery Entry	Resident Tag	Non-resident Lottery Entry	Non-resident Tag	Preference Points? a
Alaska	None	In tag <sup>b</sup>	None	300.00	NA
Arizona	13.00	148.00	15.00	665.00	Yes
Arkansas	35.00	In tag	NA	NA	No
California	8.13	445.35	8.13	1361.20	Yes
Colorado	30.00*	49.00	40.00*	629.00	Yes
Idaho	None	30.75	None	416.75	NA
Kansas	12.81	302.50	NA	NA	Yes
Kentucky	10.00	30.00	10.00	400.00	No
Michigan	5.00	100.00	NA	NA	Yes
Minnesota	4.00	287.00	NA	NA	No
Montana	2.00*	20.00	20.00*	851.00	Yes
Nebraska	8.50	160.00	8.50	459.00++	Yes
Nevada	10.00	138.00	10.00	1218.00	Yes
New Mexico	None	69.00	None	787.00	No
North Dakota	5.00	30.00	NA	NA	Yes
Oklahoma	5.00	51.00	5.00	306.00	Yes
Oregon	8.00	46.00	8.00	549.00	Yes
Pennsylvania	10.70	25.00	10.70	250.00	Yes
South Dakota	10.00	185.00	NA	NA	Yes
Tennessee	10.00	27.00	10.00	300.00	Yes
Utah	10.00*	285.00	10.00*	800.00	Yes
Washington	None	50.40	None	497.00	Yes
Wyoming	5.00	52.00	14.00	577.00	Yes
MEAN	10.64	120.52	13.03	609.76	

<sup>&</sup>lt;sup>a</sup> Preference points are given to lottery entrants who do not draw a tag, as means to increase the applicant's odds of drawing a tag in the future

b "In tag" indicates there are no additional fees associated with an elk tag apart from the state hunting license

<sup>\*</sup> Application applies only to high target/ high demand areas

<sup>++</sup> requires guided access to private lands, no public hunting for out-of-state residents.

Table 11. Expressed public support for the use of regulated recreational hunting to manage elk populations in Virginia among respondents (n = 3178) to a 2017 telephone survey. Respondents predominantly were residents of southwest Virginia and indicated preference using a 4-point Likert scale, to which numerical values were assigned (i.e., Strongly Support = 1, Strongly Oppose = 4).

Strongly (1			ewhat ort (2)	Some Oppo	ewhat ese (3)	Strongly (4			Know / fuse	Mean Value
n	%	n	%	n	%	n	%	n	%	
1734	54%	929	29%	269	8%	247	8%	41	1%	1.7

In addition to the limitation that small population size (and hence a limited number of tags) may impose on an agency's ability to meet existing hunting demand, securing adequate access to elk also is likely to be a constraint. If elk hunters are to be successful, they must have access to the areas that elk inhabit. In western states, hunters traditionally have had access to large tracts of public land, such as those managed by the U.S. Forest Service and the Bureau of Land Management, or on state-owned or state managed lands (some lands are leased, and enhanced for public hunter access). Additionally, hunters may choose to pay a fee to gain entry to private lands where elk reside. Knight (2016) recently found such access fees paid to private landowners can reach as high as \$7,000 per participating individual and thus can represent significant revenue for landowners who provide quality habitat.

As noted earlier, land ownership patterns in the East present unique and sometimes contentious challenges. Unlike in the West, where large contiguous tracts of public land provide millions of acres of land for public use, less public land is available to hunters in the East, (Figure 17), parcel sizes are smaller, and tracts often are not as contiguous. Consequently, access to the elk resource represents a potentially serious issue that may affect an agency's ability to manage elk.

Restoration efforts that occur on or in close proximity to private land present both opportunities and challenges. Income driven opportunities exist for landowners who assess some form of access fee on individuals seeking an opportunity to hunt elk. The challenge lies in a hunter's ability to pay such fees to gain access to the private properties where elk may exist. In areas where the demand for access outpaces the supply of publicly accessible lands or where nominal fees exist, concern arises that elk hunting, in effect, may become restricted or available only to those who can afford paying the high fees landowners might charge for access.

However, not all believe access, or the lack thereof, is a significant impediment to elk management in the East. In a survey of elk managers from the East, most (86% [weighted average], n=21.5) strongly (59%) or somewhat (27%) agreed with the statement "In general, individuals wishing to gain access to elk in my state currently can do so via public lands and/or private lands with landowner permission." Additionally, many (46% [weighted average], n=1

11.1) managers strongly (21%) or somewhat (25%) disagreed with the statement "Hunters being denied access to private lands where elk exist inhibits our ability to meet our state's elk population management goals." Many of these states started elk programs with large parcels of public lands dedicated in-part to their elk restoration efforts. Up to 50% or more of some states "elk areas" are comprised of publicly held or managed lands (D.M. Kalb, unpublished data). When asked if their agency had implemented any efforts or programs to help facilitate access to private lands for elk hunting, 60% (n = 6) of responding managers in the East indicated their agency had no special programs.

Nevertheless, many state agencies have tried to increase access to private lands through a variety of options, including issuing elk tags to owners who allow access, and imposing special registration fees or surcharges on license sales devoted to establish access via a lease or rental agreement with private landowners. Some agencies have sponsored or organized programs that connect hunters with private landowners to improve harvest. Examples of such state programs include:

- Idaho- E-PLUS program
- Michigan- HAP (hunter access program)
- Washington- "feel free to hunt" and "register to hunt" programs
- Wyoming- Access Yes
- Oregon- Access and Habitat Program
- Kentucky- Voucher Cooperator Elk Permit Program

### VIEWING DEMAND

Ecotourism is the fastest growing segment of the tourist industry and, within 5 years, is projected to constitute 25% of all global travel (Williams 2014). The United States Fish and Wildlife Service (USFWS) (2017) reported that 1 in 3 Americans enjoys watching wildlife, and over 86 million Americans (~26%) claim to participate in wildlife watching. Many of those who participate in wildlife watching, and drive this ecotourism demand, want to view unique, rare, and threatened animals in natural and sustainable habitats (Fiorello and Bo 2012). An estimated 23.7 million people reported making specific travel plans to participate in wildlife watching, an increase of over 25% in the last 5 years (USFWS 2017). People who traveled to see wildlife averaged 14 days per year away from home and spent an average of \$87 per day while away from home (USFWS 2017). As a result, wildlife watching in the U.S. currently supports a \$75.9 billion industry that generates about 500,000 jobs (USFWS 2017).

Given that most restored elk herds in the East are within approximately 1-2 hours of an urban center, they have the potential to draw wildlife viewers who want to experience a species that has not existed in some areas for over 100 years. The tourism draw in the East increases when elk reside in scenic landscapes, affording viewing experiences similar to those traditionally available only via travel to western states. Tourism officials in Tennessee reported that visitors came from 12 different states in 2007 to view their elk herd (SEKTDA 2007). Representatives of the Great Smoky Mountains National Park observed that visitations nearly doubled following the release of elk in NC (from 65,000 to a high of 124,000 visits), which they partially attributed to the presence of elk (SEKTDA 2007). Officials in the Town of Benezette, PA, (year-round human population of 350) reported tallying 1,300 visitors a day during the height of the fall bugling season in 1997 (Lord et al. 1999, SEKTDA 2007).

In a 2016 survey of licensed hunters in Virginia, 35% (n=277) expressed a likelihood that they would travel to Buchanan County in SWVA specifically to view elk (VDGIF Hunter Survey 2016). Among the general public, though, interest in potentially viewing elk is stronger; 63% (n=2039) of participants in our telephone survey and who reside within the 10-county SWVA region indicated they were likely to travel to Buchanan County for the express purpose of viewing wild elk (Hurst and Parkhurst 2018a). Residents of Buchanan, Dickenson, and Wise Counties were more likely (71%, n=566) to travel to view elk than were respondents (60%, n=369) from outside the 10-county area.

Although there appears to be demand for, and support of, elk viewing, potential impediments exist that will need to be addressed if this potential is to be realized. As is true regarding hunting, viewers also must have access to sites where elk can be viewed. Some of the same resolutions used to improve hunting access may be applicable for wildlife viewers. However, apart from the issue of access, additional challenges exist in providing the basic hospitality and related infrastructural development required to meet the needs of visitors coming to SWVA to see or hear elk. Recent improvements in the availability of restaurants, lodging, and other hospitality needs within the region contributed to an increase in tourism bookings (e.g., at cabins at Adventure Outdoors Wildlife Viewing Center). Additional investment may be required in the types of infrastructure needed to maximize the viewing industry potential. However, as Fiorello and Bo (2012) acknowledge, investment in infrastructure development to promote ecotourism can create other issues for a community; they advise that ecotourism must be well planned, purposeful, and reliant on sound environmental decisions that assure protection of the very resource that draws tourists. Additionally, as ecotourism grows, the character of community that residents are accustomed to may change; therefore, decision-making must be community-based to empower local residents an opportunity to determine how the community will respond to the impacts imposed by tourists (Fiorello and Bo 2012).

### **DEMAND FOR COLLECTING**

Hunting for and collecting the shed antlers of elk have become important ways people interact with elk and experience the outdoors in the early spring. Shed antlers of any size are a prized find for most collectors. Elk sheds sell for about \$12 per pound, more if collected as a matching set, and are prized by artists, craftsmen, and gift shops who offer retail products made from these antlers (Steele 2015). The opportunity to collect elk sheds potentially extends the amount of time people will visit the region and interact with the elk resource.

## **ECONOMIC EXPECTATIONS**

Elk have the potential to provide economic benefits to areas where elk populations are established (Walters et al. 2010, Cox 2011). Revenue flowing into communities where elk exist comes from direct and indirect (value-added) sources typically not available prior to the reestablishment of elk. Walters et al. (2010) observed that communities also can realize considerable revenue growth from restaurants, bed and breakfasts, guiding services, hotels, and other tourism-based facilities where the elk resource is marketed appropriately. Economic

potential often is measured as value per elk or value per acre of habitat used by elk. By applying a standardized multiplier, the indirect economic impact derived from hunters and viewers can more than double these estimates (to as much as \$600-800 per elk). For example, estimates of value derived from hunting elk vary regionally; managers in Kentucky (2014) calculated a value of \$291 of direct expenditure per elk pursued for harvest and \$595 value-added expenditures per elk, whereas in Montana (2016), estimated value was \$411 per elk and \$839 in value-added expenditures per elk. Obviously, the value attributed to elk within a region depends upon the health and size of the herd as well as the amount of support of and importance placed on that resource by the local community. Approximately 2.3% (nearly \$900 million) of Montana's economy is associated with hunting, fishing, and wildlife watching (MDFWP, 2004). The Montana Department of Fish, Wildlife, and Parks derives about 53% of its annual budget from the sale of elk licenses alone, not including fees associated with drawing a tag or entering a lottery or funding associated with Pittman-Robertson federal funds (MDFWP 2004). Montana's elk herd is significantly larger than the size Virginia's will reach. In an attempt to estimate potential value in Virginia, McClafferty (2000) examined both costs and benefits associated with elk and determined a value-added economic potential from hunting alone of approximately \$300 per elk (Table 12). Virginia hunters telephone survey revealed that hunters who expressed a likelihood to make a trip to hunt elk in SWVA indicated a willingness to pay on average \$332 (median = \$150) to gain access to private lands on which to hunt elk (Hurst and Parkhurst 2018a).

Similar economic potential theoretically exists regarding revenues attributed to wildlife viewing. As noted earlier, officials in the Town of Benezette, PA, reported tallying 1,300 visitors a day during the height of the bugling season, each of whom spent an average of \$10–20 per person per day; in 1997, the economic influx for the community was >\$1 million per year (Lord et al. 1999, SEKTDA 2007). Recent efforts have been undertaken to capture more income from tourists via the strategic development of elk-related products and activities (FERMATA 2002). Donovan and Champ (2009) estimated that viewing associated with the winter feeding grounds for the ~250 elk on the Jewell Meadows Wildlife Area in Oregon netted \$6.5 million annually. Among the estimated 20,000 visitors to this site each year, the average distance traveled was 135 miles (round trip) and participants spent an average of \$369 per trip. McClafferty (2000) estimated potential value-added expenditures associated with viewing elk in Virginia would be \$284 per elk (Table 12). Viewers also may experience access-related expenditures not accounted for in these estimates, but, as revealed in recent survey work, Virginians who expressed a desire to travel to view elk were willing to pay on average \$28 (median = \$10) to gain access to private lands to view elk (Hurst and Parkhurst 2018a).

Table 12. Estimated economic benefits and costs per year (\$) associated with a hypothetical elk restoration in Virginia. Estimates were based on data from other elk restoration efforts in the East and calculated using 2000 dollars (McClafferty 2000).

	Value/ Animal	Value/ Hectare <sup>f</sup>	Total Value <sup>g</sup>
Economic Benefits/year			
Hunting <sup>a</sup>	\$299.79	\$1.50	\$149,895
Tourism <sup>b</sup>	\$284.40	\$1.42	\$142,200
Total Benefits	\$584.19	\$2.92	\$292,095
Economic Costs/year			
Crop Damage <sup>c</sup>	\$45.33	\$0.23	\$22,665
Elk-vehicle Collisions <sup>d</sup>	\$26.54	\$0.13	\$13,274
Management Costs <sup>e</sup>	\$266.67	\$1.33	\$133,333
Total Costs	\$345.33	\$2.21	\$169,272
Overall Value of Elk/year	\$238.86	\$0.71	\$122,823

<sup>&</sup>lt;sup>a</sup> Hunting income (per animal in the population) includes primary expenditures for license and application fees, guide services, and service fees for lodging and food, based on experiences in Michigan (SEAFWA 1997).

Other economic impacts might accrue to a community in a region that supports elk. In Montana, landowners reported changes in assessed property value related to the presence of elk; 21% of landowners realized an increase in property value, 2% reported a decrease, and 77% saw or expected no change in property values (Lacey et al. 1993). In addition, fees paid to access private lands for elk hunting and viewing can provide significant revenue for landowners who maintain quality habitat. Although only 4% of property owners in Montana allowed big game hunting on their property, those who did averaged between \$1,000–\$5,000 annually from leases or fees paid by hunters to gain access (Lacey et al. 1993). Organized elk hunts in Montana on private lands currently range from \$2,950–\$11,000 per individual per hunt (D.M. Kalb, unpublished data). In Kentucky, 39% of hunters reported using a guide service as means to gain access to productive elk habitat, and 4 of every 5 hunters paid some form of a fee to access private lands (Bowling et al. 2015). Because the majority of property in SWVA is in private ownership, as an elk herd becomes established, a considerable opportunity may exist for landowners to acquire income from access fees or other funds available through cost-share programs to improve elk habitat on their property to benefit hunting and wildlife viewing.

<sup>&</sup>lt;sup>b</sup> Tourism includes all primary expenditures paid by visitors traveling to view elk in Pennsylvania (SEAFWA 1997).

<sup>&</sup>lt;sup>c</sup> Crop damage is based on PA's worst reported year (1982) (SEΛFWA 1997).

<sup>&</sup>lt;sup>d</sup> Elk/vehicle collision costs are based on Michigan's estimated \$3,000 of property damage/ collision and 3 collisions/81,000 ha/year (SEAFWA 1997)

<sup>&</sup>lt;sup>e</sup> Management costs are estimated from Michigan's annual budget, and include habitat improvement, hunt season administration, and personnel needs (Parker 1990)

f Value/ha is based on 1 elk/200 ha of habitat.

<sup>&</sup>lt;sup>g</sup> Total value is based on 100,000 ha of elk range and a density of 1 elk/200 ha.

### ELK CONFLICT

In addition to the potential economic benefits that elk may provide, some level of negative impact also should be anticipated. As Virginia's elk population grows, conflicts inevitably will arise. Therefore, the challenge DGIF faces is to reduce or eliminate elk conflicts prior to, and as they occur. Beginning in 2000, when elk first dispersed into Virginia from Kentucky, DGIF began to record all elk-related conflicts, including damage to agricultural crops, fences, gardens and landscaping, and golf courses as well as vehicle collisions, disease detections, and ecological changes. Of prime concern to residents of SWVA is the potential of damage to agriculture, specifically the cattle industry, which is an important economic driver for the region. Damage reports for crops or agricultural-related industries and elk-vehicle collisions have been minimal (Table 13). Additionally, among the elk tested for CWD, bovine tuberculosis, and brucellosis since surveillance began in 2012, all test results to date have been negative.

Table 13. Reports of confirmed elk-related damage in Virginia investigated since 2000, presented by type of damage, location (county), outcome, and year in which incident occurred.

Damage Type	Location	Resolution	Year
Vehicle strikes (5)	Wise (3) Rus (1) Buch (1)	All elk killed, no personal injuries	2001-2017
Farm tobacco sticks	Russell	Technical assistance	2000
Plastic weed barrier	Scott	Technical assistance	2005
Family garden (3)	Buchanan	Electric Fence install (DGIF & RMEF staffs)	2014, 16, 18
Dwarf apple trees (2)	Buchanan	Snow fencing installed	2015- 2016
Elk tangled in swing set	Buchanan	Elk humanely dispatched	2016
Sport field pugging	Buchanan	Technical assistance provided	2016, 17
Elk blocking access to house Buchanan		Elk was hazed off of property to acceptable location	2017
Fence damage (2)	Buchanan	Education about fence styles and repairs	2017, 18
Planted tree browse	Wise	Kill permit for deer (primary contributor)	2019

# **AGRICULTURAL DAMAGE**

Damage to agriculture occurs when elk consume or trample crops or plots of forage plants (e.g., alfalfa). Elk are attracted to agricultural crops for their high nutritional quality and ease of digestion, especially during periods when natural forage is not readily available (Walters et al. 2010). Crop damage is more likely to occur in fields close to forest edges. However, population density of elk within the local area typically influences the likelihood for crop damage (Lacey et al. 1993, Hegel et al. 2009). Elk are more likely to forage on larger farms, that display significant acreage in readily accessible crops, and especially farms that irrigate.

Elk are attracted to stored hay used to provide winter forage to cattle, especially as naturally available winter food resources become limited. When stored hay bales are not fenced or otherwise protected, elk can consume, damage, and/or unroll entire bales while foraging. If elk repeatedly gain access to unprotected stored food sources, large numbers of elk may begin to congregate near these reserves, becoming habituated to human activity and increasing the potential interaction between elk and cattle.

Another form of damage to agriculture inflicted by elk is "horning," where, in the late summer or early fall, bull elk rub their antlers against small trees and shrubs to remove the antlers' velvet coating or to leave a scent mark. Nurseries, fruit orchards, and tree farms can incur significant damage from antler rubbing, which may kill affected plants if completely girdled. The incidence of horning activity is greater in populations that exhibit a higher bull ratio in the elk population (Miller et al. 1987). Rubbing damage also may have negative impacts on forest succession, plant composition, and age class structure due to the preferences bulls demonstrate when selecting plants to rub (Maas-Hebner et al. 2005). Elk prefer conifers, especially spruce (*Picea sp.*), when rubbing and scraping velvet from antlers (Maas-Hebner et al. 2005).

Many states track damages associated with elk. In Utah, elk ranked 7<sup>th</sup> in terms of the total number of complaints received for damage to alfalfa crops behind gopher, deer, hare, squirrel, prairie dog, and waterfowl (Messmer and Schroeder 1996). Approximately 12% of all wildlife damage claims submitted in Colorado involved elk, which then constituted 17% of the state's overall annual financial payout on damage claims (Colorado Parks and Wildlife 2016). Among Eastern states with restored elk populations, Pennsylvania and Wisconsin estimated costs for total annual damage attributed to elk at <\$2,000 and <\$1,000, respectively (Witmer and Cogan 1989, Koele and Balgooyen 2015). Damage from elk in Wisconsin comprised <1% of all wildlife complaints (Koele and Balgooyen 2015).

### **DISEASE**

Concern about disease in elk encompasses three major areas: 1) disease within the elk population and its potential transmission to other wildlife, 2) transmission of disease from elk to domestic animals, most notably livestock, and 3) transmission of disease from elk to humans. The DGIF works cooperatively with other agencies (e.g., VDACS, U. S. Department of Agriculture [USDA]) to conduct surveillance for the presence of pathogens of concern in wildlife populations, monitor the geographic and inter-species spread of disease among wildlife populations, and to mitigate as much as possible the transmission of pathogens from wildlife to humans and/or domestic animals.

With elk, several prominent diseases are of greatest concern, given the potential they have to inflict significant economic and ecologic impacts on wildlife and domestic livestock. This is especially true given the economic importance of the cattle industry in SWVA (Table 8; Figure 17). In addition to the direct economic losses an individual producer might incur from treating or culling affected animals exposed in a disease outbreak, a key concern of Virginia's cattle industry focuses on the potential loss of the state's various "disease-free" statuses. The loss of any of these disease-free status labels directly affects market value for all cattle producers in that region or the state as a whole. Such was the case following an outbreak of bovine tuberculosis (*Mycobacteriurn bovis*; TB) in Michigan (Brook and McLachlan 2006), where the

total economic impact from loss of status was estimated in the millions of dollars per year (Miller et al. 2013). USDA protocol mandates continuous follow-up testing within the infected area, and subsequent euthanasia of infected livestock, until the region is declared "disease-free" for TB again, a process that may take years. Despite the concerns about potential disease outbreaks associated with elk, Brook (2009) observed that Manitoban farmers maintained a positive attitude toward elk based on their realization that other potential economic benefits could be reaped, such as hunting related income, from having a well-managed elk population.

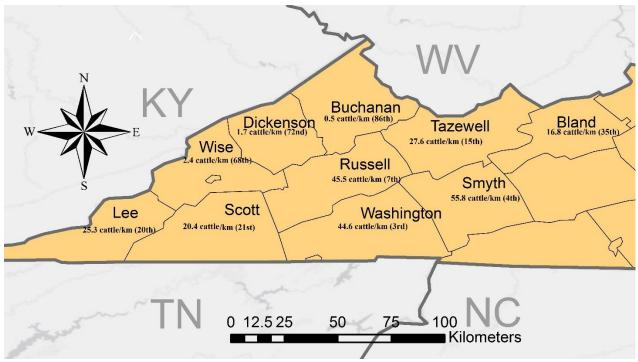


Figure 17. Estimated density of cattle (#/km²) and relative rank among 95 Virginia counties for cattle production (in parentheses) for 10 counties in the area of elk management planning focus of southwest Virginia (red outline). (Data from 2012 USDA National Agricultural Statistics Service).

TB is a disease that can have serious negative effects on a cattle industry. Elk and a variety of other native wildlife species (e.g., deer, raccoons(*Procyon lotor*), opossums (*Didelphis virginiana*), bobcats (*Felus rufus*), coyotes (*Canis latrans*), foxes (*Vulpes vulpes*), bears)), as well as domestic animals (e.g., goats, pigs, dogs, cats), are known to harbor or potentially be a vector of TB (Schmitt et al. 2002), thus, accurate detection and tracking of responsible hosts can be difficult. TB has been confirmed in at least two North American wild elk populations: the Riding Mountain area of Manitoba, Canada, and central Michigan. Bovine TB has been diagnosed in a variety of species in Michigan since 1994 (Schmitt et al. 2002: Table 14).

Another disease of potential consequence to the cattle industry is brucellosis (*Brucella abortus*), which causes cows (both elk and bovine) to spontaneously abort fetuses. Brucellosis is currently circulating within some elk populations in western states (Thorne et al. 2002), but has not been detected in any restored elk populations in the East. Brucellosis has become a prominent issue in populations of free-ranging elk and bison in the Greater Yellowstone Area (GYA) of Wyoming, Montana, and Idaho, and, as is frequently the case, the bacterium initially spilled over from domestic cattle to wildlife where it is now established (Thorne et al. 2002). It

has since spilled back from wildlife to cattle. Brucellosis transmission generally occurs via contact with an aborted fetus or expelled placental tissue (Thorne et al. 2002). Several behavioral traits exhibited by most female elk to reduce detection by predators also reduce the probability of transmission of brucellosis from elk to domestic livestock. Examples include breaking away from the herd to give birth in isolation, intensively cleaning the calf soon after birth, and consumption of any remnant tissues associated with the birthing process (Rhyan and Spraker 2010). Transmission becomes amplified when the normal behavior of female elk is disrupted by the unnatural concentration of elk on or near the winter feeding grounds during the calving season (Cross et al. 2015). Although a vaccine exists to minimize brucellosis infections in cattle, attempts to vaccinate elk against the disease have not yet proven effective (Olsen et al. 2006). (Olsen et al. 2006). The milder winters inherent to Virginia (when compared to western elk ranges), and the ban on feeding within the EMZ, minimizes the likelihood of transmission.

Table 14. Species of wildlife tested in Michigan between 1996 and 2001 that resulted in confirmed detection of TB. All species listed currently have wide distribution throughout Virginia (except elk). Data extracted from Schmitt et al. (2002).

Species	Tested	Positive	Percentage
Black bear (Ursus americanus)	153	4	2.61%
Bobcat (Felis rufus)	53	4	7.55%
Coyote (Canis latrans)	291	13	4.47%
Opossum (Didelphis virginiana)	261	2	0.77%
Raccoon (Procyon lotor)	220	2	0.91%
Red fox (Vulpes vulpes)	18	2	11.11%
Elk (Cervus canadensis)	3500	1	0.03%
White-tailed deer (Odocoileus virginianus)	64,423	370	0.57%

Chronic Wasting Disease (CWD) also poses a potential threat to species in the deer family, including elk but most notably white-tailed deer. Virginia currently is 1 of 25 CWD confirmed states (and 2 Canadian Provinces, Figure 12); the disease has been detected thus far only in white-tailed deer in Shenandoah and Fredrick counties in the Commonwealth (Figure 18). In response, DGIF has established a CWD containment area (which also includes Warren and Clark counties), implemented an enhanced monitoring and sampling program, minimize the chance of infected carcasses and high-risk carcass parts from leaving the CA, and enacted liberal harvest opportunities to reduce populations of deer in the affected region. A widespread CWD outbreak among free-roaming cervids could have negative consequences on DGIF's ability to sustainably manage deer and/or change management tactics. These impacts may be less pronounced for elk than for deer, given that the current distribution of elk is restricted and the population size and density is much smaller.

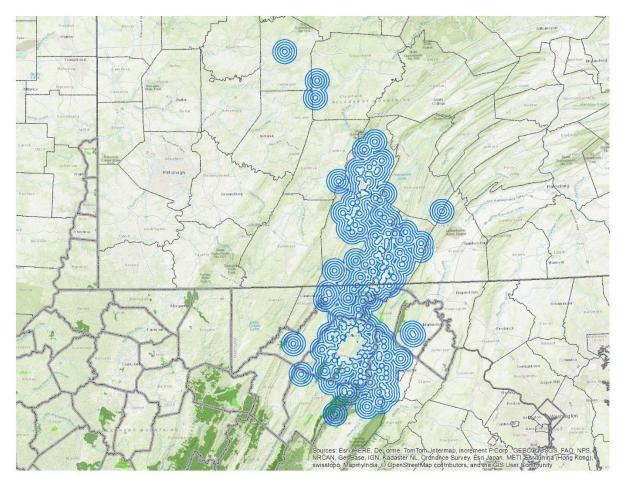


Figure 18. Areas affected by Chronic Wasting Disease (CWD) in West Virginia, Pennsylvania, Maryland, and Virginia as of 2017. Each positive location is surrounded by 1,2,3,4 and 5-mile rings to form concentric disease management areas for each state. Reproduced from Crum, J. (WV DNR), as presented at the Interstate CWD meeting in State College, PA, June 19, 2018.

Elk also may serve as a host for a number of diseases of concern for transmission to humans, including a suite of tick-borne ailments (e.g., Lyme disease, erhlichiosis, babesiosis) as well as

rabies, brucellosis, and TB. TB has not been detected in Virginia since the mid-1990s. Rabies is rare in deer and elk, but caution still is warranted for anyone handling a suspect animal. Brucellosis occasionally is confirmed in humans in Virginia, but the affliction likely comes from consumption of unpasteurized dairy products (Virginia Department of Health 2018).

Although Meningeal Worm can infect livestock, the incidence of infection is low and preventative treatments exist. Given the current size and dispersal of SWVA deer population, deer serve as the more likely vector and host of the parasite than do elk, thus elk are not yet viewed as a significant contributing factor in enhancing the risk of transmission.

#### FENCING AND PROPERTY DAMAGES

Like most wild cervids, elk are capable of jumping considerable heights, even from a standstill. Despite this leaping ability, elk usually prefer to stay in contact with the ground and sometimes find themselves entangled in fencing. The highest incidence of fence entanglement occurs during periods of increased travel, such as times of reduced food availability and when young disperse (Harrington and Conover 2006). Although entanglement of bull elk by their antlers does occur, it more often is a result of their greater propensity to disperse, and thus encounter fencing more frequently, than an issue with having large antlers per se. Further, juvenile bulls are 8 times more likely to become entangled than an adult animal (Harrington and Conover 2006). The potential of ensnaring an elk decreases when fence height is <39 inches (99 cm) or when there is >1 wire strand placed above the fence (Harrington and Conover 2006). If an elk believes it cannot clear a fence, it is more likely than a deer to use its large body size to push through fencing, resulting in damage to the fence (Harrington and Conover 2006). Despite this forceful tendency exhibited by elk, various fence designs exist that can be used to reduce elk-human conflicts, including electrification and construction with more robust materials. A properly designed and installed fence can reduce access of elk to stored feed, reduce competition with livestock for grazing, prevent elk from damaging recreational or sports fields, and minimize damage to home gardens and ornamental plants.

# VEHICLE DAMAGES

Although reports of deer-vehicle collisions throughout many parts of Virginia are high, authorities believe 9 out of every 10 collisions still are not reported (State Farm Insurance; unpublished data, VA Dept. of Motor Vehicles). In contrast, an elk-vehicle collision (EVC) likely would not go unreported as the probability of property damage or human injury is greater in a collision with a larger animal. Dodd et al. (2007) observed that EVCs are highly correlated with the presence of open fields, pastures, or early succession habitats in close proximity to a highway that elk use for foraging. Nearly half of all collisions occur during the fall breeding season or rut (September through November), and most happen in the evening within 1 hour of sunset (Dodd et al. 2007). In addition, vehicles traveling at high speeds are at greater risk of hitting an elk than those travelling slower (Bertwistle 1999). According to the U.S. Department of Transportation (2008), costs associated with an EVC average about \$3,000 (\$3,650 converted to 2018 USD) in repair costs, and nearly 100% of all EVCs result in some degree of damage.

Biggs et al. (2004) estimated personal property damages associated with EVCs in New Mexico at \$3,448 (\$4,600 converted to 2018 USD) per collision. Data on the exact number of EVCs per year are scant, but managers in Kentucky estimate they experience 20–25 EVCs per year (given an elk population of >11,000), whereas biologists in Pennsylvania report about 10 EVCs per year (with approximately 1,000 elk). Near the Great Smoky Mountains National Park, the primary factor contributing to EVCs in that region is habituation of elk to humans resulting from supplemental feeding. Dodd et al. (2007) found that strategically placed fencing reduced elk-vehicle collisions. Other methods to reduce EVCs include providing crossing structures (e.g., over/underpasses) and warning signs actuated by the presence of elk.

## MINE-LAND RECLAMATION CONCERNS

Required land reclamation of previously mined lands in Appalachia has created an abundance of open, early successional habitats that are ideal for elk. However, as mining companies strive to fulfill obligations spelled out in reclamation plans governing the reclamation of these tracts, the presence of elk (and other wildlife) on these sites can impede attaining the final restoration condition (G. Jenkins, Kentucky Deer and Elk Project Leader, personal communication). In cases where elk damage or inhibit successful establishment of the required type or extent of vegetated cover through their browsing and "horning" of woody vegetation, companies may fail to receive reimbursement of bonds to lease holders due to the inability to meet the specified criteria of a complete restoration.

## **OTHER DAMAGE**

Walters et al. (2010) described a variety of other potential conflicts acknowledged by managers of restored elk populations, including damage to golf courses, cemeteries, and home gardens. As elk populations continue to increase, the types and extent of damage associated with elk may also increase.

### **ECOSYSTEM IMPACTS**

Although not well documented, the historic presence of native elk undoubtedly affected the Virginia landscape in multiple ways. Elk like all wildlife populations can change the dynamics of extant plant communities, including forest composition and regeneration, due to their foraging activities (Schneider et al. 2006, Cox 2011). Elk have an ability to create and maintain early succession habitats and alter forest succession and plant community structure due to the preferences they exhibit for certain species and age classes of plants (Maas-Hebner et al. 2005). An initial analysis of the Great Smoky Mountains National Park in 2007 speculated that the presence of elk likely would have minimal impact on rare plants and that grazing by elk would have little effect on other flora and fauna species in the park. A subsequent investigation confirmed these speculations, but also found that elk had a beneficial impact on certain vegetation communities (GSMNP 2010). Today, patches of open early succession habitats

within the forest matrix are limited in both abundance and distribution throughout the Appalachian Mountain region As a result, wildlife species dependent upon these habitats, such as the golden-winged warbler (*Vermivora chrysoptera*), eastern meadowlark (*Sturnella magna*), and northern bobwhite (*Colinus virginianus*), currently are in decline as these habitats have transitioned into forestland. Such species would likely benefit from the additional early succession habitat created or sustained by elk.

However, not all interactions between elk and other wildlife species are likely to be mutually beneficial. As a large herbivore, elk have the potential to compete with other wildlife species for available food resources, especially during times when particular forage types are limited (such as hard mast). If the density of elk were to reach unnaturally high levels, large-scale negative ecological impacts could arise. As an example, lack of natural predators and insufficient hunting pressure allowed elk numbers in the Jackson Hole, Wyoming, and the Greater Yellowstone Area to exceed normal capacity, which resulted in considerable damage to willow, cottonwood, and aspen tree stands and impeded their regeneration. The impact of this damage cascaded through the ecological community, altering species compositions and densities of other wildlife populations associated with these habitats (USDOI et al. 2007).

An emerging ecological concern relates to the role elk (as well as frugivorous, and herbivorous wildlife) theoretically may play in the dissemination and spread of non-native and/or invasive plants. Reclaimed mine lands are areas known to be affected by exotic plants, given these plants success as pioneer-type plants in degraded soils. As a result, exotic species have become a priority for control efforts in the Appalachian region due to their potential detrimental impact on biodiversity (Cox 2011). Because elk frequent these sites and are capable of moving long distances, they may help spread non-native and invasive plants over the landscape by carrying seeds on their pelts or disseminate seeds in their feces. Elk also could favor the growth of non-native plants by preferentially grazing native plants. Now that elk are returning, a recalibration of system dynamics appears to be underway; the ecological implications of having this large herbivore back on the landscape once again warrants careful reexamination and consideration.

Native elk once represented a prey source for large predators (mountain lions, wolves, bears) common to the Appalachian region of that time; today, in terms of large predators, only the black bear remains. For the region's current carnivores, elk calving season potentially brings additional prey. Coyotes, bobcats, and bears, have adapted to the seasonal availability of deer fawns (which overlaps with elk calving), now may also prey on elk calves. Throughout the year, a weakened, injured, or older elk provides opportunity to secure a large quantity of meat to any carnivore able to bring down that infirmed animal. For carnivores incapable of killing an adult elk on their own, opportunities to scavenge meat from a carcass undoubtedly will exist.

## SOCIAL CONSIDERATIONS

Carrying capacity can be defined several ways, depending upon its intended application. In theoretical ecology, BCC is defined as the number of individuals of a species that a habitat can support. However BCC is rarely used to formulate management objectives. Instead, population management goals today are shaped more often on a social construct for carrying capacity, that being *cultural carrying capacity* (CCC), which is defined as the number of individuals of a species in an area that society, as a whole, is willing to tolerate (Ellingwood and Spignesi 1986). CCC typically will be much lower than the BCC of an area. Attributes of CCC, typically a suite

of social, economic, political, and perhaps biotic parameters, are relatively easy to identify, but often difficult to quantify. CCC will differ depending upon the species of concern, the stakeholders involved, the location, and the period of time within which discussion about that species occurs. Therefore, CCC often can be subjective and dynamic.

Why CCC is important to managers is that it represents a population target at which the demands for benefits derived from the species (such as viewing them, having them in the natural landscape, or hunting them) are in balance with concerns about the negative consequences associated with that species (such as different forms of damage or animal-vehicle collisions). CCC will be exceeded when the negative consequences outweigh the benefits being derived. Managers set populations goals that attempt to achieve this balance of allowing attainment of as many of the positive values while minimizing the likelihood of negative ramifications. To do this successfully, managers periodically must "take the pulse" of society to assess peoples' tolerance for different species of wildlife. Very often, they accomplish this by conducting surveys or engaging in other forms of public involvement.

## PUBLIC OPINIONS ABOUT ELK

McClafferty (2000) was the first to evaluate CCC for elk by investigating public attitudes about elk and their management in Virginia. This study examined both the potential negative impacts of elk as well as the potential economic benefits associated with an elk population. A cost/benefit analysis utilized actual costs identified in states that already had restored elk populations and monetary values and expenditures associated with the pursuit of elk-related activities (McClafferty 2000). Although a majority (61%) of Virginians responded positively with the statement, "Reintroducing elk into Virginia is a good idea," they also expressed concern about potential negative consequences, most notably issues related to disease and damage to agriculture.

A more recent telephone survey of Virginia residents (Hurst and Parkhurst 2018a) found 86% (n = 2,755) of respondents supported having elk in SWVA and 89% (n = 2,858) of respondents appreciated knowing elk have been restored in SWVA (Figure 19). Although most members of the group still expressed support and appreciation of elk, a higher proportion of respondents who identified themselves as home gardeners and forestry or agricultural producers did not support or appreciate elk (26% and 21%, respectively) when compared to other stakeholder groups (Hurst and Parkhurst 2018a).

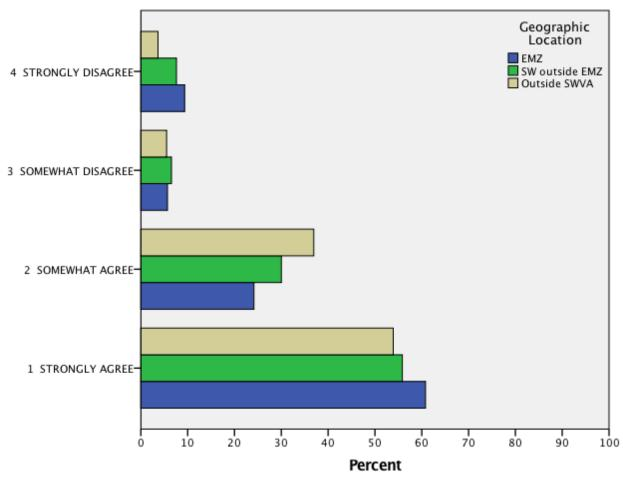


Figure 19. The percent of respondents from 3 different geographic locations who indicated their agreement to the statement: "In general, you support having elk in southwest Virginia."

When asked about the population status of elk, a majority of respondents to a recent telephone survey (Hurst and Parkhurst 2018a) indicated the number of elk should increase within the SWVA region (68%, n = 2191), in the county where they live (64%, n = 2063), and in their immediate neighborhood (55%, n = 1770; Table 15). Respondents who reside within the ERA expressed mixed attitudes about population status. Although most respondents from this geographic area (72%, n = 551) favored a population increase within SWVA (in fact, 37% [n = 283] desired a "significant increase"), a higher proportion of respondents (7%, n = 54) indicated they wanted a "significant decrease" when compared to other SWVA residents (4%, n = 68) and Virginians at-large (3%, n = 17). Attitude about population status varied noticeably among different stakeholder groups. Hunters favored an increase ("significant increase" and "somewhat increase") of the elk population within SWVA (87%, n = 78), their county of residence (81%, n = 74), and their neighborhood (76%, n = 65). In contrast, home gardeners, members of the forest industry, and agricultural producers were less favorable of a population increase; among these groups, only 49% (n = 115) preferred an increase within SWVA, their county of residence (45%, n = 105), or their neighborhood (36%, n = 82; Table 16).

Table 15. Respondents' preference for the number of elk in different locations in Virginia. Respondents indicated their preference on a 5-point Likert-type scale which were assigned numerical values (1 = increase significantly, 5 = Decrease Significantly). The letter "n" represents the number of respondents.

## Do you think the number of elk [...] should increase significantly, increase somewhat, stay the same, decrease somewhat, or decrease significantly?

	Increase Significantly (1)			rease vhat (2)	ease Stay the Same S		Decrease Somewhat (4)		Decrease Significantly (5)		Don't Know / Refuse	
	n	%	n	%	n	%	n	%	n	%	n	%
in southwest Virginia	931	28.9%	1,260	39.1%	648	20%	91	2.8%	142	4.4%	149	4.6%
in the county where you live	992	30.8%	1,071	33.3%	805	25.0%	99	3.1%	149	4.6%	105	3.3%
near your neighborhood 	844	26.2%	926	28.7%	1023	31.8%	106	3.3%	169	5.2%	153	4.8%

Table 16. Number and percent of respondents of different stakeholder groups who supported an increase in the size of the elk population in different geographic locations within Virginia. The letter "n" represents the number of respondents.

Stakeholder Group	Number of Stakeholders		Elk in southwest Virginia	Elk in the county where you live	Elk near your neighborhood	
Name of These Course	227	n	123	103	81	
None of These Groups	237	%	52	42	34.	
H. atana a Carana at a sa	06	n	78	74	65	
Hunter or Conservationist	86	%	87	81	76	
Viewer, Environmentalist, or	267	n	256	225	171	
Animal Rights Supporter	367	%	70	60	46	
Home Gardener, Forestry, or	220	n	115	105	82	
Agricultural Producer	229	%	49	45	36	
	24.4	n	1,618	1,554	1,369	
More Than One Group	2141	%	76	72	64	
	20.55	n	2,190	2,061	1,768	
Total	3067	%	71	66	58	

# MANAGEMENT CONSIDERATIONS, EXPECTATIONS, AND TIMELINES: PERSPECTIVES OF ELK MANAGERS

In 2017, managers of restored elk populations in the East (Figure 20) were asked to categorize prevailing attitudes of stakeholders in their state about elk and elk management. Overall, managers believed attitudes among residents who resided within a county where elk now existed, those who resided in a non-elk county, and representatives of local government all were positive. However, perceptions of attitudes varied most noticeably depending upon the phase of maturity the respondent's elk management program had reached (i.e., how far along the program was from just interest/evaluation in having elk, founding of an elk herd, to establishment/growth of an elk population, to management). Managers' perceptions suggested attitudes were less positive for residents of an elk county (-15%) and representatives of local government (-17%) for states in the management phase than they were during the establishment

phase. Although managers perceived that hunters, wildlife viewers, and tourism/economic development stakeholders all held positive attitudes in all states, a higher percentage (+12%) of states that had an established elk herd indicated that hunters held more positive views than did hunters in the pre-establishment phase. In contrast, a lower percentage (-8%) of programs in the management phase indicated the attitudes of tourism/economic development interests were positive than were those in states still establishing their populations. Agricultural producers were perceived to hold negative views regardless of whether they resided in an elk or non-elk county. However, these attitudes varied in relation to the phase at which the program attained. Managers perceived fewer (-14%) agricultural producers from within an elk county maintained positive attitudes about elk, especially in states in the pre- and post-establishment phases, whereas agricultural producers in non-elk counties (49%) generally maintained neutral attitude regardless of phase.

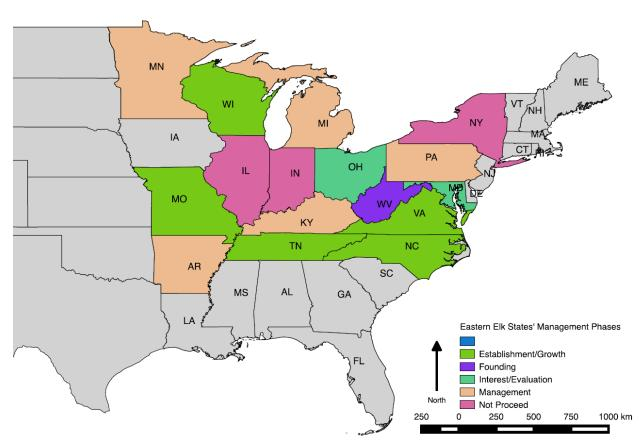


Figure 20. Phase of elk management of eastern U.S. states in 2017, including those that have decided not to proceed with a restoration (pink). Gray labelled states have not formally evaluated an elk restoration in the past 25 years, but may have had elk in the past. All colored states (with the exception of VA) are represented in the manager survey (Hurst and Parkhurst 2018b).

The survey of elk managers in the East also examined their perceptions of issues deemed important elements for consideration when developing management plans, including aspects classified under technical or population-based issues, social concerns, and recreational and/or educational considerations related to elk. Responding managers unanimously believed planners

must consider all of these areas of consideration during management planning. However, managers did distinguish differences in the relative importance of these categories, when ranked in descending order of importance (expressed as average % of responding participants indicating an item as "Very Important"), they ranked as follows: technical or population-based (65%, n = 16), social (44%, n = 12), and recreational/educational (43%, n = 12). Within these categories, managers identified certain areas of consideration as being more important. Among technical or population-based concerns, managers ranked (% of respondents indicating an items being "Very Important") habitat (93%, n = 26), disease transmission (85%, n = 24), and herd demographics (81%, n = 22) highly. Among social issues, damage (63%, n = 18) was a key concern. Finally, within the recreational/educational arena, public access (61%, n = 17) ranked high as a planning concern (Table 17).

Table 17. Number and percentage of managers of eastern elk populations who indicated that a management consideration was "very important."

<b>Management Consideration</b>	Туре	%	n
Habitat	Technical	93	26
Disease transmission	Technical	86	24
Herd demographics	Technical	79	22
Damage	Social	64	18
Public access	Recreation/Education	61	17
Way of life impacts	Social	50	14
Viewing and tourism	Recreation/Education	50	14
Ecological role	Technical	39	11
Vehicle collisions	Social	32	9
Hunter satisfaction	Recreation/Education	32	9
Income and Economics	Social	32	9
Educational opportunities	Recreation/Education	32	9
Herd genetics	Technical	29	8

Managers' views on the importance of certain considerations changed depending upon the phase of management being examined (Table 18). When discussing technical and population-based considerations, managers believed these matters were important through all phases, but took on greater significance during the management phase. Of particular concern, managers focused on herd demographics and an elk's role in the ecosystem, with somewhat less,

but continued attention to genetic diversity in the herd, habitat quality, and disease transmission. Managers viewed social issues as needing consistent attention in all phases, but, like the previous category, attention became more focused after a herd became established. Under the social category, managers identified vehicle collisions, agricultural damage, and impacts on one's way of life as items of greatest concern. Income and/or economic development considerations did not seem to play a significant role in the eyes of managers, although, if consideration did occur, emphasis occurred more often during the founding and establishment/growth phases. Within the recreational/educational arena, several patterns emerged. Managers believed issues related to public access became most critical during the management phase (perhaps suggesting this issue should have received greater attention earlier in the process), considerations related to hunting required more attention during the management phase, and educational opportunities and issues related to viewing and tourism remained concerns in all phases.

Despite careful planning, it can be difficult to anticipate or account for all possible outcomes that might arise as an elk restoration program evolves. The collective experiences of others who already implemented a restoration program can highlight potential issues and events that an agency should anticipate. Managers were asked to provide information about unanticipated outcomes from their states restorations (Appendix D). These Managers were also asked to provide any anticipated outcomes from an elk restoration that did not come to fruition (Appendix D).

Table 18. The phase of elk program management during which managers of elk populations in the East believed consideration of a management priority was important.

Program Phase										
		Interest / Evaluation		Found	Founding		Establishment / Growth		Management	
Management Consideration	Туре	%	n	%	n	%	n	%	n	%
Herd genetic variability/diversity	Technical	38%	15	26%	10	15%	6	21%	8	39
Herd demographics (births, deaths, age/sex ratios, etc.)	Technical	10%	6	26%	16	31%	19	33%	20	61
Ecological role restored elk will play	Technical	51%	20	10%	4	15%	6	23%	9	39
What constitutes sufficient habitat to support a viable elk population	Technical	37%	23	19%	12	23%	14	21%	13	62
Transmission of disease and parasites	Technical	34%	24	23%	16	21%	15	21%	15	70
Elk-vehicle collisions	Social	30%	16	17%	9	26%	14	28%	15	54
Damage to agricultural operations or other private properties	Social	34%	22	19%	12	22%	14	25%	16	64
Educational opportunities	Recreation / Education	26%	14	24%	13	24%	13	26%	14	54
Income, economic diversification and / or economic development opportunities	Social	32%	14	20%	9	20%	9	27%	12	44
Elk viewing and tourism opportunities	Recreation / Education	28%	19	22%	15	26%	18	24%	16	68
Hunter satisfaction	Recreation / Education	19%	5	7%	2	7%	2	67%	18	27
Public access	Recreation / Education	21%	14	22%	15	28%	19	28%	19	67
Effects of elk presence on residents' way of life	Social	36%	16	16%	7	22%	10	27%	12	45

## ELK MANAGEMENT OPTIONS

### Introduction

Although a number of states (e.g., Kentucky, Wisconsin) opted to continue stocking additional elk to augment their restorations in order to more quickly attain some of the benefits associated with elk, DGIF is proposing to move slowly and allow the current elk herd to grow via natural means and immigration. DGIF does not plan to import additional elk to bolster the existing elk herd in Virginia. Conversely, DGIF has no plans to remove elk from SWVA (unless a disease outbreak would necessitate such action). A significant amount of time, resources, and financial contributions have been invested to return this species to its historical range and provide opportunities for residents of and visitors to Virginia to receive benefits associated with a restored elk population.

Successful management of Virginia's elk population will mean DGIF has achieved a balance between meeting the elk-related demands of users and reducing conflicts of affected stakeholders, all while guaranteeing public safety. Many strategies and methods are available to the agency to accomplish this task, and DGIF will continue to use the best scientific knowledge to guide its management decisions regarding wildlife populations, including elk. As is true with other game species, the regulated harvest of elk is a critical management tool to achieve desired population goals and prevent or mitigate human-elk conflicts. However, use of regulated hunting can complicate the agency's attempts to achieve the desired balance among stakeholders' needs and demands due to elk behavioral responses to hunting pressure. As mentioned earlier, elk alter their activity to become less visible and avoid humans, which has implications on elk viewing and other elk-tourism opportunities. Yet, conflicts with any wildlife, including elk, are inevitable and timely response and implementation of mitigation actions are required to prevent or minimize such occurrences. The challenge DGIF faces in finding and maintaining an appropriate balance is significant.

The section that follows is a brief discussion of the pros and cons or advantages and disadvantages associated with the suite of management options available to the agency as it strives to achieve this balance. Even though a particular strategy or technique is described in this section **does not mean that the agency necessarily intends to or ever will adopt the practice**; rather, this review attempts to present the current state of our knowledge about techniques available when managing elk.

### HABITAT MANAGEMENT

Creating and maintaining the types of habitat elk prefer is an effective way to manage elk herds and potentially avoid some elk-human conflicts. When provided with high quality forage in close proximity to areas that also satisfy thermal and protective cover needs, elk are less likely to wander into other areas. Meeting the needs of elk requires careful planning to assure sufficient and diverse food resources are available year-round, with consideration of seasonal patterns of growth and the effects of climatic variation on resource quality. As elk consume available high-quality forage resources or environmental conditions (e.g., drought) make vegetation less palatable, alternative native food resources must be available to compensate for

the diminishing supply of food items, especially if managers hope to hold the herd in a particular area. Successful integration of both cool- and warm-season forage plots can provide effective means to allow elk to rotate into different sectors of a managed area without having to wander in search of forage (Harper et al. 2004; 2015). Properly managed stands of native warm-season grasses carry additional benefits, animals grazing on native warm-season grasses during summer months gain body mass faster (by as much as a pound per day) than when feeding on cool-season grasses (Harper et al. 2004). Additionally, native warm-season grasses help fortify highly erodible, rocky, and drought-prone soils due to their deep and prolific rooting (Harper et al. 2004; 2015).

Vegetation can be used to manage or alter the movements of elk in other ways. Vegetated barriers dominated by plants elk find undesirable or impenetrable, such as dense pine groves, often serve as effective deterrents to keep elk from areas where they may cause conflicts (deCalesta and Witmer 2005). These dense vegetated strips also may help insulate elk from human-caused disturbances (e.g., excessive noise, vehicle contact, encounters with pets) and serve as a barrier to limit intrusion of people into their habitat. However, trade-offs and/or disadvantages associated with vegetation management exist and need serious consideration about potential negative effects on other desired management goals prior to any implementation. Where benefits derived from tourism and elk viewing opportunities represent high-priority objectives, managers should assess how the creation of vegetated barriers or enhanced protective cover for elk might influence line-of-sight and visibility. Special provisions (e.g., raised observation platforms, strategically located overlooks) may be necessary to afford viewing opportunities while also realizing the intended values derived from conducting the vegetation management effort in the first place.

Management strategies can either encourage or discourage the presence of elk. The DGIF should be able to, and will, promote elk habitat within the EMZ that effectively provides nutrition to elk, while also being strategically located to reduce potential conflicts. Outside the EMZ management in response to, or for elk will not be actively implemented by DGIF.

## **REGULATED HUNTING**

As noted earlier, DGIF considers regulated hunting as its most effective method to manage population growth and thus achieve its desired population goals. Currently, the existing demand for opportunities to hunt elk far exceeds the agency's capacity to satisfy this demand. In a recent survey of Virginian hunters, 45% of respondents stated they were likely to take a trip to SWVA to hunt elk if they had the opportunity (Hurst and Parkhurst 2018a). Until the founding elk population grows sufficiently to be able to accommodate a sustainable harvest, restrictions must be imposed to limit hunting pressure being placed on the population. Ample evidence exists in Virginia's past elk history to illustrate how harvest programs prevented a population from reaching and maintaining a minimum viable population. Yet, finding the proper balance in what constitutes an appropriate level of harvest is complex. Applying too little hunting pressure may allow the population to expand above CCC and increases the potential for economic and environmental damage or other human-elk conflicts (e.g., see Smith et al. 2003, Lister and McDaniel 2006). Too much hunting, or pressure exerted prematurely can reduce genetic diversity, stunt population growth or, because of behavioral changes in elk in response to this pressure, impede or prevent viewing opportunities. Therefore, deciding when to initiate

recreational hunting of elk and how to allocate the opportunities that may become available represent difficult, but essential decisions the agency must make. This allocation is especially difficult early in the elk program when fewer hunting opportunities exist.

Currently, elk can legally be harvested outside the EMZ during any of the regulated deer hunting seasons; hunting of elk within these three counties now is prohibited. However, once the population is large and stable enough to tolerate a sustainable harvest, DGIF will use regulated hunting to manage population growth within the elk management zone. The primary method of managing cervid populations is via the harvest of females, as they drive herd growth, stability, or decline, and can influence group movements, social structure, and family group fidelity (Hegel et al. 2009).

The focus of DGIF will be to continue to allow hunting opportunities outside of the EMZ for control of elk that may disperse out of the region. Additionally when a stable population is reached within the EMZ to provide hunting, regulations will be focused on the EMZ and equitable opportunities for those who wish to participate. Hunting will remain the best means and the primary tool used to control elk population growth and dispersal.

## MANAGING HUMAN-ELK CONFLICTS

The likelihood for conflict is often (but not always) related to both the density of the human population and the elk population in an area — if both increase, risk for conflict rises concurrently (the current human population in the EMZ is declining). Effective strategies available to resolve human-elk conflicts vary and the selection of options a manager chooses to implement will be influenced by the needs and circumstances of each conflict situation. Smallidge et al. (2015) provided examples of time-based conflict resolution options suitable for consideration in New Mexico that may help shape decision-making here in Virginia (Table 16). As noted earlier, several strategies listed as long-term involve mitigation measures rely directly on creating, modifying, or improving elk habitat.

Table 19. Recommended short- and long-term approaches to decrease human-elk conflicts in New Mexico (from Smallidge et al. 2015).

<b>Short-Term Approaches</b>	<b>Long-Term Management</b>					
Harass depredating elk	Develop community-based advisory boards					
Repair damaged fences	Implement landscape-scale timber thinning					
Encourage all stakeholders to contribute to fence repairs	Halt and reverse woody encroachment in meadows					
Stakeholders pay for riders*	Utilize prescribed fire to improve range					
Adjust grazing management (e.g., season-long continuous instead of a rotation)	Adjust hunting strategies to alter herd structure					
Conduct educational workshops	Herbicide application					
Adjust elk hunting tag issuance	Replace & install new fences					
	Develop supplemental water sources					

<sup>\*</sup>Riders are employees with specific skills at distributing animals and keeping them out of specific areas where fencing is impractical.

### **EDUCATION**

Increasing General Public Understanding — Given that many human-elk conflicts arise from peoples' unfamiliarity with this animal, education to increase awareness and understanding about elk, its behaviors (i.e., what's normal, what's not), and options available to avoid or minimize conflicts will be important. Such a task often requires covering a large number of topics, particularly basic biology and ecology, but also must draw connections between that knowledge and appropriate situational applications to help avoid potential conflicts before they arise. Additionally, improving constituents' familiarity with regulations and laws related to elk (e.g. not feeding elk) helps reduce unintended violations and clarifies personal responsibilities. Therefore, proactive engagement with communities affected by the presence of elk and with targeted stakeholder groups accurately can define reasonable expectations and prepare members of the public for both the positive opportunities associated with elk, but also identify likely challenges (and what can or should be done to minimize those aspects).

Preparing Affected Parties with Technical Assistance — It is important to conduct periodic and targeted training workshops to enhance knowledge, understanding, and effective application of conflict management techniques to reducing negative interactions with elk. Use of hands-on, site-specific demonstrations of physical devices or other means to reduce human-elk interactions have been effective in improving the readiness of likely affected parties, especially members of the agricultural community. To be most effective, such demonstrations also need to provide

meaningful comparisons about the pros and cons of various techniques and the economic tradeoffs associated with different options.

Developing and Disseminating Readily Available Educational Resources — Access to current, science-based information is important to promoting improved awareness and knowledge. Educational materials, developed to deliver consistent and accurate information to diverse audiences on a variety of topics, need to be prepared and targeted to the specific needs of users. Efforts of the Pennsylvania Game Commission and its partners provide good examples of effective strategies that integrate multiple interests (e.g., hunting, tourism, safety) across various delivery platforms for diverse audiences (<a href="https://www.youtube.com/watch?v=cmjZWg39QCA">https://www.goutube.com/watch?v=cmjZWg39QCA</a>; <a href="https://www.elkexpo.com/">https://www.elkexpo.com/</a>).

## **AVERSIVE CONDITIONING**

Aversive conditioning is an effort to modify behaviors exhibited by an animal, typically those deemed undesirable to humans, as means to reduce or eliminate problematic human-wildlife interactions. In essence, actions are taken to "teach" the animal that its presence in a particular location or a behavior it is demonstrating is "unacceptable." Methods of aversive conditioning are numerous and categorized by the type of method (visual, auditory, chemical, or physical deterrent) or the length of time necessary (short-term, long-term) to achieve the desired outcome.

Hazing often is used to provide a quick, short-term option to alter an undesirable behavior or immediately move an animal out of an area, thus mitigating a conflict situation. Hazing is best suited to small-scale, individual animal or small group situations, especially when an undesired situation first arises. Examples of hazing techniques include projecting loud and/or unpleasant noises (yelling, banging pots and pans, blowing whistles, sounding an air horn, lighting fire crackers), employing visual stimuli (bright lights, strobes, effigies), or delivering a physical incentive that causes temporary discomfort to encourage departure and/or discontinuation of the undesired behavior (projecting bean bags, paint balls, rubber bullets) (deCalesta and Witmer 2005).

In circumstances where undesirable behaviors have been allowed to persist or where large groups of elk are involved, achieving a successful remedy typically is more difficult and likely will require greater investment of effort and use of long-term options. Although potential long-term options fall within the same type categories, those considered suitable for use in simple hazing cases typically are not as effective with animals displaying well-established or habituated behaviors, especially if only a single technique is implemented. Combinations of multiple hazing techniques used concurrently or in rotation sometimes increase the level of stimulation provided and increase the overall efficacy of the conditioning effort. More often, in these tougher situations, other, more significant techniques are needed to modify the behavior of persistent animals. Use of propane exploders (e.g. zon guns), registered chemical repellents, remote controlled aircraft or drones, and guard animals (dogs) are examples of longer-term approaches to behavior modification (deCalesta and Witmer 2005). However, reliance upon aversive conditioning methods alone often leads only to temporary relief. When behavior patterns are deeply entrenched or during periods of resource stress (e.g., limited natural food

availability), hazing methods typically fail and more robust approaches are needed to deter persistent elk.

### **FENCING**

To Reduce or Prevent Access by Elk — Wherever elk have unrestricted access to abundant and nutritional food resources, they will make full use of the opportunity provided. Examples of resources that are seasonally attractive to elk include stored/baled hay or alfalfa, well-maintained rotational pasture or grazing land, standing silage, row crops, and other agricultural commodities. In suburban or residential areas, attractants may include home landscaping, small vegetable or flower gardens, and large open areas dominated by grass. The level of vulnerability of these resources rises when the resource is located in close proximity to the core range of elk and/or as the quality or richness of the food resource increases. With continued access to an area elk may attempt to defend the food from other wildlife and cattle, especially during periods of stress or reduced availability of naturally occurring foods.

Properly designed and installed fencing can reduce or eliminate depredation of stored feed and stacked hay and vulnerable commodity production fields (Hegel et al. 2009). Electric fencing is more effective than other non-electric styles at reducing agricultural damage by elk (Johnson et al. 2014). Single-strand, electrified polytape fencing offers a high level of success in keeping elk out of personal gardens, cemeteries, and other locations that are small enough to economically protect with fencing (Justin McVey, NC Wildlife Resources Commission; personal communication). Fencing also can be used to direct natural elk movements or dispersals through safer wildlife corridors and away from areas where they pose an increased risk of causing conflict (such as roadways).

Minimizing Damage to Fences — Fence design strongly influences the probability of entangling an elk or promoting an elk's attempt to push through a fence. When the height of a fence remains below 39 inches and wire strands at the top are clearly visible to the elk, damage to the structure by elk is reduced (Harrington and Conover 2006). Additionally, elk demonstrate an ability to find and use purposefully created openings or crossings that provide a less dangerous path to necessary resources (like water sources), thereby reducing the incidence of entanglement (Harrington and Conover 2006). Temporarily removing the top strand of a fence prior to and during the rut, when elk are highly active, may reduce entanglements and damage inflicted on fences. Because newborn calves do not yet have the jumping ability of adults, they are 8 times more likely to get caught in a fence than are adults (Harrington and Conover 2006). Temporarily removing the bottom strand of a fence for a short period in summer allows calves to pass beneath, thereby reducing the capture of calves that cannot clear the obstruction.

## TRAP AND RELOCATION

Trap and relocate operations are time consuming, expensive, and pose potential dangers to both the animal being captured and the people performing the operation. Therefore, moving elk is <u>not</u> a preferred option for resolving conflict. However, as means to avert an emerging threat from becoming a larger or long-term risk, trap and relocate efforts may offer biologists an

alternative option to consider instead of lethal removal. The benefits potentially derived from relocating an elk from a conflict situation need to be weighed, on a case-by-case basis, against the costs incurred in capturing and moving the animal to a new area. To enhance the success of relocation efforts, the site of release becomes an important consideration — due to their inability to find or meet minimum required needs, elk placed on inferior habitat are likely to disperse soon after release, creating a new problem instead of resolving one. The CCC of the release areas should be such that the elk will be tolerated by people in the vicinity.

### KILL PERMITS

As allowed under provisions of Virginia Code (§ 29.1-529), DGIF personnel have the authority to issue to affected parties a kill permit allowing for the "take" of elk that are causing damage to personal property, including that inflicted upon "... fruit trees, crops, livestock, or personal property utilized for commercial agricultural production." Upon confirmation that an elk has caused damage, a representative of DGIF will discuss with the affected party options available to resolve the problem. However, agents of DGIF "... have the option of authorizing nonlethal control measures rather than authorizing the killing of elk [or bear], provided that such measures occur within a reasonable period of time" (§ 29.1-529.A). These provisions allow representatives of DGIF the ability to determine what measures, if any, are most effective and necessary before issuing a kill permit. A request to implement alternative nonlethal measures does not preclude subsequent issuance of a kill permit if damage persists.

### FINANCIAL COMPENSATION

Courts have ruled that, although wildlife resources are "owned" collectively by the public, but managed in the public's interest by a state and/or federal agency, these agencies are not liable for any costs associated with wildlife damage (Musgrave 1993). Although some states (n = 18) in the past provided or currently provide farmers compensation for damage to agricultural commodities inflicted by wildlife, most do not (Wagner et al. 1997). Among the states and Canadian provinces that once implemented wildlife compensation programs, many later abandoned them when funding was no longer available to support the program (Wagner et al. 1997). From 1942-2005, Virginia administered a limited compensation program for damages caused by deer, that was funded by the purchase of county-specific damage stamps. This program was discontinued due to rapidly escalating administrative costs that outweighed any benefits returned. Additionally, problems in consistently applying criteria or equitably distributing compensation contributed to the program's demise. At the peak of program utilization, only 18 counties in Virginia participated in the program (DGIF 2005).

Reasons to justify implementation of a compensation program vary, but examples offered include instances where the causative species is new to an area (via range expansion), resulted from an action of the government, or possesses high political, social, or economic value (Wagner et al. 1997). Although most compensation programs provide monetary relief, not all involve financial distributions. Some states and provinces provided "temporary coverage" for a set period of time, after which farmers were required to establish their own damage prevention mechanisms (e.g., Wisconsin, Quebec, and Nova Scotia). Other agencies provided assistance in

the form of damage prevention techniques (e.g., Colorado, Alberta). In many cases, compensation for damages would be limited or withdrawn altogether if previous offers of assistance were declined or resources provided to an affected party were not used (Hegel et al. 2009, Colorado Parks and Wildlife 2015).

Research suggests that monetary compensation reduces the likelihood that those affected by damage will take recommended actions to prevent future damage (Hegel et al. 2009). Compensation often provides temporary economic relief for those suffering damage, but history has shown that, unless the true cause of damage is identified and addressed, those receiving benefits become dependent upon and expect to continue receiving such payments in the future with little desire to fix the situation. Without enforced provisions to make recipients fix a problem, program administrators find compensation requests come from, and payments often go to, the same individuals year after year (Hegel et al. 2009).

# APPRAISAL OF MANAGEMENT OPTIONS BY MANAGERS IN EASTERN STATES

As part of the survey of managers of elk programs in eastern states (Hurst and Parkhurst 2018b), participants were asked about their experience with and opinions regarding methods to resolve human-elk conflicts. The intent of the survey was to gather evidence that could inform decision making about management approaches. Additionally, the hope was that differences between or among strategies might emerge relative to their effectiveness at different phases of management that would enable Virginia's elk program to more effectively address conflict. Managers ranked a suite of commonly used conflict management strategies in terms of frequency of use, effectiveness, and scenario under which use was considered appropriate. Regarding the proportion of states where various management techniques are used (% of states using the item) in conflict resolution, managers provided the following:

- technical assistance (100%, n = 9)
- exclusion/fencing (89%, n = 8)
- hazing/audio-visual deterrents (89%, n = 8)
- recreational hunting (78%, n = 7)
- cost share for preventative measures (56%, n = 5)
- agency lethal control (44%, n = 4)
- landowner kill permits (44%, n = 3)
- relocation (33%, n = 3)
- monetary compensation (22%, n = 2)
- contracted lethal control (11%, n =1), and
- insurance assistance (11%, n = 1).

Managers who had used these techniques then provided opinion on which they rated the most important strategies (in descending order, based upon weighted % of those indicating the strategy was "Very Important"):

- technical assistance (93%, n = 13)
- recreational hunting (87%, n = 6)

- compensation (81%, n = 5)
- preventive measures cost share (64%, n = 4)
- exclusion/fencing (62%, n = 8)
- hazing (50%, n = 6),

However, simply because an agency may use a particular technique does not mean that all practices are appropriate for use or carry the same level of importance for resolving humanelk conflicts in all settings. Managers suggested that conflicts involving agriculture, home gardens, and residential landscaping may need different approaches. When deciding on appropriate methods to implement, managers must consider the consequences of using a technique, such as does the technique resolve a conflict and at reasonable cost to the affected party. The phase of a program's maturity influenced managers' opinions about selection and effectiveness of conflict resolution methods. For programs earlier in their development (i.e., establishment/growth), managers rated (as weighted % of states ranking item as "most important") the strategies below as more effectively balancing resolution of elk-damage conflicts to agriculture and in home gardens and residential landscaping with agency expenditures:

- exclusion/fencing (~60%)
- technical assistance (~30%)
- relocation of problematic elk (8% [for agricultural damage only]), and
- recreational hunting (~5%).

In contrast, techniques that managers of well-established elk populations (i.e., management phase) relied on most often and believed most effective were:

- recreational hunting (50% overall; 100% for cases of agricultural damage)
- cost share for preventive measures (~29%), and
- technical assistance (21%).

Information about conflict management strategies that agencies considered or implemented, but later abandoned due to ineffectiveness, could help other managers avoid inappropriate approaches they might otherwise adopt. In response to this inquiry, managers found their approach to conflict resolution (i.e., the strategies selected) needed to change as elk became conditioned or habituated (Hurst and Parkhurst 2018b). This was true especially with hazing techniques, such as noisemakers (e.g., propane cannons [Zon guns]), projectiles (rubber bullets, paintballs), and verbal hazing, all of which become less effective with repeated use.

Managers stressed a need to be flexible and adaptive when selecting damage resolution strategies. As one manager stated, "Not all of these tools are appropriate for all scenarios, but they each will work to some extent. Of course, as habituation increases, the effectiveness of abatement strategies will decrease." Thus, conflict resolution methods realistically should be viewed as "tools in a toolbox." Furthermore, engagement with landowners about abatement options is important. As one respondent stated, "...just going it alone without the involvement of these folks is a dead end and will not work." Landowners can help with maintenance (e.g., fences) and provide useful information to help evaluate which "tool" is most appropriate in different instances.

## PUBLIC PREFERENCES ON CONFLICT MANAGEMENT

The telephone survey of Virginians (Hurst and Parkhurst 2018a) revealed distinct preferences among respondents in what they considered suitable methods to resolve elk damage situations. Overall, the public reacted unfavorably to killing elk that cause damage. When ranked by percent response for most highly preferred strategy, respondents' expressed preferences were:

- scare away elk that cause damage (53%, n = 1,705)
- fencing to exclude elk that may cause damage (52%, n = 1,688)
- recreational hunting to reduce elk populations in areas where damage occurs (52%, n = 1,676), and
- kill elk that cause damage (15%, n = 490).

Although "scare away elk that cause damage" was most preferred among all respondents, subsequent preferences differed among stakeholders, particularly between respondents who did and did not derive their income primarily from agriculture. Respondents whose income was not dependent upon agriculture expressed preference for the use of "fencing to exclude elk" (54%, n = 1,532) next, whereas "recreational hunting to reduce elk populations" (67%, n = 88) was next most important among those whose primary income came from agriculture. Noting that "kill elk that cause damage" was least preferred by all respondents, respondents who did not depend on agricultural income preferred it less (15%, n = 428) than did those who depend on agricultural income (33%, n = 43). The least preferred approach to resolve agricultural damage among all groups was "killing elk."

When asked about approaches to use to protect farmers and producers who experience elk damage, respondents ranked the following as highly preferred methods (in descending order by % of respondents):

- provide technical information on ways to prevent damage (69%, n = 2,205)
- financial help or cost-sharing to reduce the cost of materials to prevent damage (55%, n = 1,755)
- provide financial help to reduce the cost of insurance (46%, n = 1,480), and
- direct payment for loss (compensation; 44%, n = 1,423).

Preference differed by the geographic region within which the respondent resided. Among residents of SWVA, and those residing within the ERA specifically, "financial help to reduce the cost of insurance" (50%, n = 390) and "provide direct payment for loss" (47%, n = 367) were highly preferred more frequently than was true for Virginians at-large (37%, n = 228; 35%, n = 212, respectively). Among respondents who did not depend on agricultural income, "provide technical information" (70%, n = 2,016) was most preferred, whereas respondents who derived most of their income from agriculture preferred "financial help or cost-sharing" (67%, n = 88).

Although not a highly preferred strategy by the public or DGIF, there will be instances where humanely dispatching an elk is necessary, especially in situations where other damage resolution strategies were ineffective. Opinion from the public about who would be preferred as the responsible agent for killing elk offers guidance as the agency mulls options. When asked

who should be responsible for killing problematic elk, respondents ranked the following as highly preferred (in descending order by % of respondents):

- Staff of the Department of Game and Inland Fisheries (56%, n = 1,794)
- Hunters who are selected to participate in a special controlled hunt (53%, n = 1,721)
- Affected landowners who are issued a kill permit (52%, n = 1,687)
- Sharpshooters (hired professionals to reduce populations) approved by the Department of Game and Inland Fisheries (39%, n = 1,263)

# ELK MANAGEMENT PLAN: MISSION, GOALS, OBJECTIVES, AND STRATEGIES

### INTRODUCTION

This section of the Elk Management Plan establishes policies that will guide the agency's management of the elk population in Virginia through 2028. It also outlines and describes what DGIF hopes to accomplish, and the methods and approaches it considers feasible to use in its management of elk.

Goals for this plan were developed by a 17-member Stakeholder Advisory Committee (SAC) comprised of representatives from key affected stakeholder groups from across the Commonwealth, but with an emphasis on interests within SWVA. Individuals serving on the SAC included representatives for hunters, agricultural commodity and livestock producers, homeowners, forest landowners, animal and ecological health interests, business and tourism industries, motorists, and local, state, and federal agencies (Appendix A). Technical support and feedback was provided by an ETC composed of personnel of DGIF (Appendix B) with expertise relevant to the management of elk.

As presented, goals are broad visionary statements of desired outcomes, they reflect the values held and expressed by the diverse public DGIF serves, provide a clear statement of *what* DGIF should strive to accomplish with its elk management program, and project *why* the issue being addressed in a goal is important. In distilling these expressed value statements, a number of overarching guiding principles emerged, which provide additional direction and valuable guidance on important management issues on which the agency should focus its management over the next decade.

Following the presentation of each goal statement are a number of objectives. Unlike the visionary nature of a goal, objectives reduce these broad and aspirational statements of desired outcome into manageable pieces and describe, with specific indicators, *what* needs to done and *when* it will be completed. To be effective, objectives must be quantifiable, have established deadlines for achievement, and reflect the technical realities of science. Potential strategies, listed under each objective, establish the suite of possible methods that outline *how* the agency

could fulfill that objective. Members of the TAC formulated all objectives and strategies, with input from the SAC on prioritization.

Because goals (and the underlying values upon which they emerged) remain relatively constant over time, it is unlikely that significant changes to these directional statements would be necessary over the 10-year life of the plan. In contrast, one might anticipate a greater need to amend an objective or set of strategies given changing social, environmental, technical, or administrative/political conditions. To remain relevant, a plan needs to be flexible, adaptive, and responsive to changing conditions and new information. Recognizing this need, the SAC endorsed allowing the agency necessary flexibility to update objectives and strategies between major plan revisions so long as DGIF consults with the SAC and provides opportunity for feedback, but additional public review would not be required. Any adopted modifications to objectives or strategies are to be documented and presented as addenda to this plan on the agency's web site. In the rare and unanticipated event that DGIF would seek to change a plan goal or guiding principle, a new effort to solicit public input and review would be needed.

The Elk Management Plan differs from previous Virginia wildlife species management plans in that it incorporates and follows the structure of DGIF's new Mission and Vision statements, as adopted in 2016. With this new mission, DGIF clearly defines its three priorities: Conserve, Connect, and Protect. To facilitate the transition of management in accordance with this revised mission, components of the plan have been integrated within the framework of the new mission and are presented in ways to highlight that relationship. As with other species management plans in the past DGIF asked members of both the SAC and the TC to rank the priority of all the objectives within each goal for future guidance to staff regarding areas of focus within the plan. While each member agreed that all the objectives were important and needed, each felt differently about individual objectives overall importance to the future of the elk program (APPENDIX F).

## CONCEPTUALIZING INTERACTIONS AMONG THE PLAN'S GOALS

As managers make decisions about management relative to one goal area, those decisions often will have repercussions in another goal area, potentially influencing whether stated objectives in the latter area actually remain attainable. For this reason, it is important to examine and consider the connections and feedback between and among all goals collectively (Figure 21). Anticipating or visualizing all possible scenarios that might emerge, it is difficult to accurately predict what impact a management decision might have on other desired outcomes. Nevertheless, if DGIF hopes to achieve balance between realizing opportunities afforded by elk while minimizing the negative effects elk can bring, this is a critically important and necessary step.

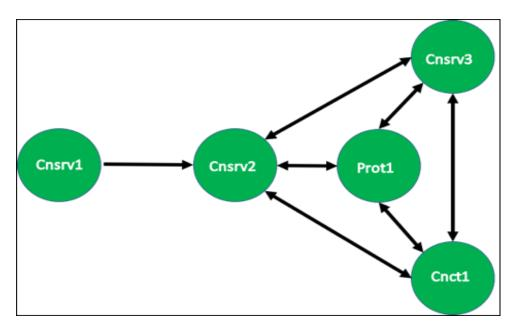


Figure 21. Conceptual model of the interrelationships among goals in the Elk Management Plan.

To illustrate this point, consider the effect the status of the elk population might have on goal attainment. Although the plan does not specify or discuss a particular number of elk associated with each goal, issues related to population size certainly permeate all goals, each in different and potentially significant ways. For example, Conserve Goals 1 and 2 directly address matters of elk population size and management, where some level of population size becomes the central outcome. Alternatively, Conserve Goal 3 and Protect Goal 1 focus on desired outcomes associated with elk, but the objectives and strategies employed to attain those outcomes will differ depending upon the size of the existing elk population at that time and where it has to be to secure a particular desired outcome. Connect Goal 1 is not affected directly by population status, but the messages delivered under this goal must describe realistically the outcomes and consequences anticipated at differing population levels.

A closer examination of these interactions among goals begins to reveal the true complexity of management needs and the inherent difficulties encountered when trying to achieve proper balance between benefits and risks. For example, Conserve Goals 1 and 2 both directly discuss population status of elk, but in distinctly different ways. Conserve Goal 1 examines the minimum population level and habitat conditions required to establish and maintain a viable and healthy presence of elk in SWVA, but without any consideration of other attributes of CCC (other than expressing the desire to sustain an elk population). A component of Conserve Goal 1 is to determine the smallest baseline population of elk necessary to sustain the species, in pure biological terms, and establish the conditions needed to maintain a population at that minimum level. Although biologists believe this level already may have been reached, the need to verify this viewpoint remains a plan objective if the agency's effort to expand knowledge about basic ecology of elk in Virginia is to be met — which is a key premise of Connect Goal 1. In contrast, Conserve Goal 2 examines anticipated opportunities/benefits and challenges/risks that arise as the elk population is allowed to expand (beyond the base minimum number of animals defined in Conserve Goal 1). However, because the major thrust of Conserve Goal 2 is to find the proper balance among all desired outcomes (both benefits and risks simultaneously),

it must consider the implications incurred from imposing limitations on how large a population might become or where a population might be allowed to expand if undesirable impacts are to be avoided.

All of the remaining goals interact with each other, but more importantly, each one potentially poses unique consequences on what materializes under Conserve Goal 2 (i.e., adjustments made to accommodate CCC). Broadly speaking, Conserve Goal 3 provides guidance on how best to realize the suite of potential recreational and economic benefits derived from elk that stakeholders deem desirable and feasible to pursue. Because having more elk on the ground typically enhances the likelihood that benefits will materialize, efforts under this goal seek to promote population expansion. Connect Goal 1 recognizes the need for outreach and education about the opportunities and challenges associated with having elk on the landscape and establishes mechanisms through which that happens, paying close attention to implications related to population size. Protect Goal 1 specifically focuses on needs associated with minimizing risk and addressing damage caused by elk. In many cases, outcomes sought under this goal directly counter the needs and/or desires expressed in Conserve Goal 3; because the risk of damage or other threats often increases proportionally as population size increases, this goal likely seeks to reduce risk via population management (i.e., reduction). Although each of these goals influences the others, their greater influence in on Conserve Goal 2, which attempts to mitigate opposing influences and find appropriate balance and remain below the CCC threshold.

Because CCC can, and often does, vary regionally, the plan provides sufficient flexibility allowing DGIF to potentially "micro-manage" elk within its range, considering the particular local desires and constraints exhibited or expressed by constituents (Figure 22). Where the expressed desires of constituents of a particular area are to allow herd expansion as means to receive greater benefit, regardless of the inherent risks associated with a larger population, management could be tailored to favor such interests. In other areas, where the potential for increased risk is not acceptable, the agency may seek to implement measures to reduce local population expansion or herd dispersal. As a result, the scale at which management is applied becomes more detailed and complex and the agency will face hard choices as it implements objectives under Conserve Goal 2 and attempts to achieve a state of conditions that meet CCC both locally and regionally.

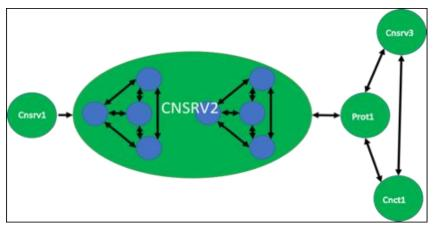


Figure 22. Modified conceptual model illustrating how management at a local scale may allow different desired outcomes to be achieved in parts of the region while still attaining overall CCC balance across the larger region.

## **DGIF VISION STATEMENT**

**Leading** wildlife conservation and **inspiring** people to value the outdoors and their role in nature.

## OVERARCHING GUIDING PRINCIPLES FOR ELK MANAGEMENT

- 1. Elk should be managed as a wild, free-roaming public resource that meets the needs and interests of Virginians using methods that are:
  - innovative,
  - fiscally responsible,
  - flexible,
  - adaptive,
  - proactive,
  - transparent,
  - technically and scientifically sound,
  - more natural than artificial,
  - safe,
  - ethical,
  - humane, and
  - based on continuing public input and involvement.
- 2. For the purposes of this plan, Buchanan, Dickenson, and Wise Counties are designated as the Elk Management Zone (EMZ) of Virginia and shall be referenced as such in all relevant documentation and regulations. Outside the EMZ, no resident elk are recommended during the tenure of this plan.
- 3. No more reintroductions of elk from outside Virginia are planned or recommended at this time.
- 4. Any deviations from the goals or guiding principles specified in this plan will require public review and involvement of the Elk Stakeholder Advisory Committee (SAC).

The Plan's overarching guiding principles establish, at the most basic level, how and why DGIF can be expected to manage elk in Virginia. DGIF has a legislative mandate (§29.1-103) to manage Virginia's elk resource, and the agency does so in accordance with the core principles of the North American Model of Wildlife Conservation. The elk management goals and objectives that follow reflect DGIF's observance of and adherence to these principles, among which include that elk are viewed as a public resource that should never be privately owned and, like other native wildlife, elk are managed sustainably in trust by DGIF for the non-commercial use

of all citizens. As such, successful elk management depends not only on the best scientific information and techniques, but also the support and engagement of a diverse citizenry.

## **DGIF "CONSERVE" MISSION STATEMENT**

Conserve and manage wildlife populations and habitat for the benefit of present and future generations.

## **DGIF "CONSERVE" GOAL STATEMENT 1**

Conserve sustainable and diverse native wildlife populations and ecosystems.

## ELK MANAGEMENT PLAN — CONSERVE GOAL 1

# **Goal Statement:** Manage elk in a manner that maintains a healthy and viable population within the Elk Management Zone.

Although elk historically were a component of Virginia's native ecosystems they were extirpated due primarily to human activities that include overharvesting and habitat loss. Today, elk once again occupy a niche in Virginia's ecosystem and enhance the local native biodiversity of southwest Virginia and should be conserved in perpetuity along with the region's other native wildlife.

## <u>Objective 1</u>: During the tenure of the plan, determine what constitutes a minimum viable elk population and the requisite habitat needs of such a population.

Biologists currently do not know what constitutes a minimum viable population for elk in Virginia and their use of, and needs for, habitat are not yet well understood. Population-based considerations when evaluating minimum viable population include demographic factors, population growth rates, and impacts of environmental variability and population genetics in growth. Another consideration contributing to viability is an analysis of whether the elk population in Virginia will become a part of a metapopulation with elk in adjoining states or if they will remain an isolated population.

### **Potential Strategies:**

a. Quantify the demographic characteristics of Virginia's elk population (i.e., birth rate, death rate, immigration, emigration).

- b. Identify and evaluate factors (e.g., predation, disease, elk-vehicle collisions, and genetics) that affect the health and viability of Virginia's elk population.
- c. Identify and evaluate habitat attributes that affect the health and viability of Virginia's elk population.
- d. Investigate, select, and test parameters that will allow development of a population model for elk in Virginia.

Objective 2: By 2027, assure that a minimum viable elk population exists within the Elk Management Zone, unless an official response to a mitigating circumstance (e.g., disease outbreak) warrants reducing the population below the defined minimum threshold.

Once DGIF develops a better understanding of what constitutes a minimum viable elk population in Virginia, the agency then can manage the resource in ways to assure that additional augmentation of the population is unnecessary. Other uses of the elk resource (e.g., hunting) must not impede the attainment of this objective — population viability supersedes all other considerations, apart from those needed to properly respond to disease. If this should occur, efforts to reestablish population viability should begin after the outbreak is resolved.

## **Potential Strategies:**

- a. Examine available methods to estimate populations, evaluate their utility for use in Virginia, and apply appropriate metrics of population status to monitor achievement of population goals.
- b. Conduct periodic surveillance to locate and identify new sub-populations of elk; when detected, incorporate these units into the agency's overall elk management planning and response.
- c. Assess and, where necessary, mitigate factors that may limit or impose negative consequences on elk population viability, including, but not limited to, the direct and indirect effects of regulated hunting (lack of or insufficient vs. excessive hunting effort, bag limits, season length, either-sex restrictions, weapon limitations, etc.), and population demographics (poaching, predation, recruitment, immigration, emigration).
- d. Assess and evaluate the status, condition, and suitability of current and future habitat available to elk within the Elk Management Zone.
  - i. Develop and apply standards and criteria that provide an effective rating of the quality of habitat for elk in Virginia. Ensure that any data used in assessments provide support to justify and implement proactive management activities, when necessary or warranted.

- ii. Use the most recent landscape inventory data (e.g., National Land Cover Database, GAP data, historical distribution data, published literature, or other appropriately-scaled data), including such attributes as forest age, cover type, tree stocking rate (i.e., density), habitat interspersion, etc., to inventory the location, amount, and juxtaposition of existing and future suitable habitat.
- e. Determine when and the processes through which changes in habitat (e.g., direct loss or conversion, natural succession, insect outbreak, timber harvest, mine lands reclamation, wildfire, climate change) may affect the quantity and quality of elk habitat.
- f. Through periodic re-examination of landscape inventory data and field surveillance, monitor for changes in habitat status/condition within the Elk Management Zone as means to detect proactively situations where herd sustainability may be jeopardized.
- g. Promote appropriate habitat management for elk on lands within the Elk Management Zone, including lands of interested parties that DGIF does not own or manage, to help maintain minimum population viability and diversity.
  - i. Assess the feasibility of managing reclaimed mine lands as elk habitat by investigating, evaluating, and, where appropriate, incorporating data available from the Department of Mines, Minerals, and Energy (DMME).
  - ii. Examine the effects of land ownership (private vs. public) on how and where habitat for elk currently is being provided.
  - iii. Provide technical assistance to landowners on managing wildlife habitat.
  - iv. Collaborate with and support other agencies, non-governmental organizations, and private entities and individuals (with special emphasis on owners of large tracts of land) to meet established elk population objectives and achieve shared habitat management goals.
  - v. Engage proactively with local governments, developers, and communities to ensure that the needs of and impacts to elk and other wildlife are considered and, where feasible, mitigated prior to initiating development activities.
  - vi. Work with DMME to investigate the possibility of modifying existing regulatory requirements pertaining to the restoration of mined lands and the release of bonds as means to promote creation of early successional habitats.
- h. Conduct active disease surveillance, minimize risk of introducing new disease-causing agents into the elk population, and manage elk to minimize disease transmission between elk and other susceptible species.
  - i. Remove and test, where appropriate, illegally-held captive cervids for Chronic Wasting Disease (CWD), bovine tuberculosis, brucellosis, and other diseases.

- ii. Prevent introduction of infectious disease-causing agents using regulations and policies.
- iii. Wherever possible, manage endemic diseases to prevent negative effects on elk populations.
- iv. Re-examine, update as necessary, and implement provisions of the agency's disease surveillance and response plans and protocols.
- v. Evaluate the impact of *Parelaphostrongylus tenuis* (meningeal worm) on elk in southwest Virginia.
- vi. Maintain and enforce a prohibition on the supplemental feeding of elk and any other activities that unnaturally concentrate elk and deer.
- vii. Regulate captive elk and other cervids to minimize the risk for disease transmission to wild elk populations.
- viii. Maintain or enhance collection of biological samples from dead and harvested elk.

## **DGIF "CONSERVE" GOAL STATEMENT 2**

Manage populations and habitats to meet the balanced needs among diverse human communities.

## ELK MANAGEMENT PLAN — CONSERVE GOAL 2

## **Goal Statement:** Manage local elk populations in ways that balance:

- the current desires and expectations of Virginia's geographically and culturally diverse human populations regarding both the costs and benefits related to elk
- the integrity and needs of a biologically diverse and sustainable ecosystem, and
- anticipated future ecological needs and societal demands.

DGIF's strategic plan states that Virginia's wildlife populations are to be managed to maintain optimum populations to serve the needs of the Commonwealth. Cultural carrying capacity (CCC) for elk is the maximum number of elk in an area that coexists compatibly with humans. CCC for elk inevitably is lower than the biological carrying capacity (BCC) - the maximum

number of elk that a habitat can sustain over time. CCC varies widely within and among communities. At CCC, demands for benefits from elk (i.e., recreation) will be mediated by the need to moderate elk numbers in ways that reduce negative consequences (i.e., damage). Because elk sometimes congregate in high-density groups, significant impacts to natural ecosystems and property or crops can occur. Proactive population management therefore entails anticipating future changes in CCC as well as ecosystem sustainability needs. Thus, managers must find ways to manage the population to meet the desires of constituents, but also protect ecosystem integrity and native biodiversity. However, meaningful attainment of benefits (e.g., tourism) often cannot be met until a certain minimum elk population size is attained. Management activities that delay this attainment may substantially affect what benefits are realized within a given time period. As a result, management objectives for elk often appear subjective, but reflect incorporation of a combination of social, economic, political, and biological perspectives of the community in the effort to attain CCC. As the agency works to find and maintain that balance, the Stakeholder Advisory Committee (SAC) recommends the agency take a precautionary approach to minimize adverse impacts and, as such, let the elk population expand primarily via passive natural processes only within the EMZ. The Department's management actions and regulations should not promote resident elk populations outside of the EMZ over the 10 year period of this plan.

## **Goal Guiding Principles:**

- 1. Recreational hunting is the preferred management approach to managing elk populations.
- 2. No more reintroductions of elk from outside Virginia or expansion of the EMZ boundaries are planned or recommended at this time.
- 3. Growth of the elk population within the EMZ should occur primarily through natural reproduction and dispersal.

<u>Objective 1</u>: Throughout the tenure of this management plan, minimize negative impacts inflicted by elk on ecosystem functioning that adversely affect the maintenance of a biologically diverse and native ecosystem.

In Virginia, elk have the potential to affect ecosystems both positively and negatively as their population increases. Elk foraging and trampling can open and maintain early successional habitat that currently is lacking in southwest Virginia. However, elk can modify habitats to the detriment of other wildlife species, inhibit regeneration of forests, and potentially damage certain unique or sensitive plant communities. Even at low population levels, elk may cause measurable impact to certain natural systems. However, their absence reduces animal diversity and rids the ecosystem of a key herbivore. The management challenge under this objective is to manage elk impacts within limits that permit functioning of a biologically diverse ecosystem.

## **Potential Strategies:**

a. Identify and evaluate the effects elk can have on Virginia's ecosystems.

- i. Place special emphasis on assessing impacts to early successional habitats.
- ii. Develop and use efficient methods to assess and monitor the impacts of elk on ecosystem structure, functions, and diversity at appropriate scales for management within the Elk Management Zone (e.g., consider potential use of citizen science, cervid exclosures, expert opinion surveys, browse surveys).
- b. Where elk are determined to be affecting ecosystem management goals adversely, implement appropriate practices/techniques to mediate said impacts (e.g., elk population management, elk exclusions, harassment).
- c. Promote habitat management practices that provide long-term benefits to a diversity of wildlife species.
  - i. Use prescribed burning, disking, and/or timber management practices that improve the inherent qualities of natural systems rather than relying on artificial, resource-intensive methods (e.g., establishment of food plots).
  - ii. Restore, regenerate, or re-establish native plant species important to wildlife, emphasizing early successional habitats.

## <u>Objective 2</u>: On a biennial basis, reexamine and, where necessary, adjust elk population management approaches to meet Cultural Carrying Capacity (CCC).

Knowledge about the past, current, and likely future status of the elk population is essential to successful elk management. Information on population size and trends is important to monitor herd status properly relative to population objectives. Mandatory reporting of elk harvest provides much of the data needed to assess status, but additional information from other sources (e.g., hunter surveys, damage reports) often is needed to complement harvest data. Elk population objectives also must integrate social, economic, political, administrative, biological, and ecological perspectives. The challenge in establishing population objectives is balancing social and ecosystem demands while being mindful of future trends in each. Methods used to determine local CCC should consider all stakeholders. Ideally, stakeholders help the agency define a desired elk population level and an appropriate population objective (increase, stabilize, or decrease).

### **Potential Strategies:**

- a. Identify geographic areas (1) that are most likely to experience elk-human conflicts or where tolerance of elk most likely would be exceeded, and (2) where elk-derived benefits are most likely to accrue.
  - i. Utilize information gathered from elk habitat assessments (Conserve Goal 1) to inform estimation of social impacts associated with elk and their use of different land use types (e.g., agricultural lands, reclamation sites, recreation areas).

- ii. Using scientific literature, case studies, and insights from other states, identify factors and conditions under which elk-human conflicts and elk-related benefits would likely arise and use that information to predict future social and ecosystem trends.
- b. Employ surveys and other public involvement methods to gather information to estimate CCC.
  - i. Develop metrics of stakeholder support and tolerance for elk (i.e., estimate CCC) that will help guide elk population management.
  - ii. Assess public satisfaction with (or acceptance of) the agency's elk damage management.
- c. Use harvest data, hunter surveys, field sampling, and other appropriate assessment methods to regularly monitor elk population status (i.e., size, trends, condition) within and outside the Elk Management Zone.
  - i. Incorporate measures of hunter effort in monitoring elk population trends.
  - ii. Consider web-based and smartphone applications and technology to create GIS-enabled databases to enter hunt logs, landowner sightings, trail cameras, transect-based fecal counts, drone footage, etc. to supplement traditional population status assessment techniques.
  - iii. Improve the quality of elk population data by developing and refining monitoring procedures, especially where elk hunting and harvest data are not available or not representative.
- d. Develop, implement, evaluate, and, where necessary, modify hunting regulations to meet stated elk population objectives.
  - i. Identify and initiate action to remove impediments (e.g., laws, ordinances, etc.) that restrict the use of recreational hunting as a population control tool.
  - ii. Implement and evaluate the effectiveness of different harvest approaches in meeting elk population goals (e.g., traditional hunting seasons, special hunts, alteration of season length and/or bag limits, etc.).
  - iii. Incorporate information on elk population status and factors that affect herd health and viability (including genetics, disease, causes of mortality) when setting seasons, bag limits, and allocation strategies.
- e. Implement management methods in areas outside the Elk Management Zone that reduce elk population expansion.

- i. See Conserve Goal 3 for details on use of hunting to manage elk populations.
- ii. Where hunting is not allowed, is deemed unsafe, inappropriate, or likely to prove ineffective, use other population management practices to reduce population expansion.
- f. Continue and/or improve existing programs that manage local elk populations within the Elk Management Zone.
  - i. Provide site-specific programs and/or options to manage elk within the Elk Management Zone (e.g., technical assistance to communities and landowners, out-of-season kill permits).
  - ii. Investigate and evaluate potential non-hunting options to manage elk populations and develop guidelines that clearly state the conditions of how or when these options would be used.
  - iii. At the time when implementation of a recreational elk hunting program within the Elk Management Zone may occur, re-examine and prioritize strategies used to achieve local elk population goals under this new population management paradigm.
- g. Prevent or reduce conflicts between elk recreationists and other citizens.
  - i. Examine the suite of elk-related recreational activities to assess the likelihood for conflict or potential violations of law by participants (e.g., trespass/confrontational interactions with landowners; causing congestion/impeding traffic flow while viewing elk; illegal parking, etc.).
  - ii. Evaluate methods to avoid or reduce conflicts identified in (i) above, including education/outreach, policy/regulation, and targeted enforcement.
- h. Clarify use of the term "elk" in Code and regulations to facilitate enforcement and management.
  - i. Thoroughly search the Code of Virginia, the Virginia Administrative Code, and all DGIF regulation documentation to identify how and where the terms "elk," "white-tailed deer," and "cervid" currently exist, the context in which their use occurs, and whether such use restricts or impedes meaningful enforcement action related to elk.
  - ii. Correct incompatible or inappropriate terminology and clarify the unique distinctions among these terms.
- i. Reduce illegal elk mortality using law enforcement, educational programming, public incentives, and other deterrent strategies.

- j. Develop collaboration with wildlife agencies in other states and/or conduct contractbased research to improve understanding of elk population dynamics and refine population estimation techniques.
- k. Ensure continued alignment and compatibility of elk population objectives with goals established in other plans adopted by the DGIF Board.
  - i. Examine population and habitat management objectives contained in other species management plans (e.g., White-tailed Deer, Black Bear, and Wild Turkey Management Plans) and evaluate the impact of elk population objectives on stated objectives to assure consistency.

<u>Objective 3</u>: Throughout the tenure of this plan, maintain or increase the number of hunters sufficient to accomplish stated elk population management objectives via retention, recruitment, or reactivation.

Because of its effectiveness as a population management tool, preserving or, where necessary, increasing the use of regulated recreational hunting is important. Recognized challenges that need to be addressed include the declining number of hunters, lack of hunter access, and restrictive laws or local ordinances that impede hunting. A growing public awareness and demand for local, natural food sources, an increasing desire to pursue elk as a game animal, and the continued public support hunting receives as a means to address community and ecological objectives present DGIF with opportunities to foster greater participation in hunting.

## **Potential Strategies:**

- a. Evaluate hunter recruitment programs for their effectiveness with elk hunters and, if necessary, develop and enhance these programs to support elk hunter recruitment, retention, and reactivation
- b. Provide support to programs that promote a positive image for hunters who provide voluntary service and help DGIF meet habitat and other management objectives.
- c. Assure American Disability Act (ADA) compliant hunting access.

## ELK MANAGEMENT PLAN — CONSERVE GOAL 3

<u>Goal Statement</u>: Consistent with the attainment of the plan's conserve, protect, and connect goals, manage elk in ways that provide balanced benefits and enjoyment derived from elk-related activities via publicly accessible recreation opportunities for all wishing to pursue them.

Elk are popular among wildlife watchers, hunters, and the public in areas where elk exist. However, in Virginia, elk are not present statewide, but instead are concentrated in southwest Virginia within the Elk Management Zone. The restricted distribution of elk affects those who live in proximity to the population more so than that experienced by those outside the current range. The Department's management actions and regulations should not promote resident elk populations outside of the EMZ over the 10 year period of this plan. Given that fact, allocation of the benefits from elk must consider this distribution and its resulting impacts in terms of those who bear the burdens of living with elk. One way of addressing the disparity between those who shoulder a burden of impact is via preferential or hierarchical allocation of elk viewing and hunting opportunities, perhaps as follows: youth (for viewing and educational uses), residents of the Elk Management Zone, and landowners in southwest Virginia who grant access to the public (for hunting). Given the tradition of hunting elk (using archery, muzzleloader, and firearms), the recreational elk hunting program should strive to improve hunter satisfaction while meeting population management objectives. Hunters need to recognize the role hunting plays in successful elk management, but also recognize the need to practice their sport in ways that respect landowners and other outdoor recreationists. For the purposes of this plan, hunting refers to the legal pursuit and/or taking of wild animals under fair chase conditions for recreational and/or management purposes; sharpshooting is not hunting.

## <u>Objective 1</u>: Throughout the tenure of this plan, strategically increase access to the elk resource for participants in elk-related activities.

Elk are a public resource. As such, where reasonable and feasible, management decisions should strive to ensure that elk are available and accessible in sufficient numbers for all members of the public who want to engage in elk-related recreation. Access to elk should not benefit one particular entity over other interests. Currently, access to the elk resource is constrained due to their presence primarily on private lands. Emphasis on acquiring lands or gaining public access for elk recreation should consider broad uses and have a focus on assembling contiguous tracts. Through well-planned, collaborative, and strategic actions with other partners, a multitude of regional benefits can be attained while reducing the potential for adverse impacts associated with elk.

## **Potential Strategies:**

- a. Use data obtained from multiple sources (e.g., focus groups, public survey, expert input, literature, etc.) to determine the types of human-elk interactions stakeholders desire, and evaluate the role that access may play in their occurrence.
- b. Within the Elk Management Zone, assess and evaluate the type, location, suitability, and amount of land available for different forms of desired human-elk interactions.
  - Identify lands that currently exhibit constraints on allowing recreational uses or those where certain uses are excluded (e.g., open recreational hunting on Department of Conservation and Recreation lands).

- c. Examine and pursue creating realistic opportunities to attain benefits derived from access to the elk resource.
  - i. Establish a likelihood of occurrence for challenges and opportunities associated with different desired elk-related benefits, given expectations regarding the location and status of the elk population, habitat conditions, and social considerations.
  - ii. Evaluate the optimum size of sub-units (e.g., smaller than the Elk Management Zone) necessary to realistically manage for and attain different elk-related benefits.
  - iii. Examine the feasibility of partitioning users (seasonally, temporally, geographically) to reduce potential conflicts associated with different stakeholder desires (e.g., viewing vs. hunting).
  - iv. Solicit guidance from, and collaborations with, relevant organizations and stakeholders to facilitate complementary efforts to attain or forgo identified outcomes.
- d. Strategically increase the amount of land available for elk-related recreation and habitat management within the Elk Management Zone.
  - i. Evaluate the strategic and economic feasibility of different options (leasing, incentives, and/or partnerships) to acquire land or obtain access to enhance opportunities for elk-related recreation and habitat management.
  - ii. Increase DGIF's ability to acquire land or improve access for elk-related recreation and habitat management by streamlining the agency's land acquisition process and promoting access as an agency priority.
- e. In conjunction with other goals (Conserve Goal 2) and objectives (Conserve Goal 3: Objective 3) related to hunting, improve hunter access on private and public lands near the EMZ and within the EMZ, if hunting is adopted.
  - i. Foster better cooperation and connections between hunters and landowners.
  - ii. Implement cooperative agreements (e.g., Public Access Lands for Sportsmen program) between DGIF and appropriate landowners who allow hunting on private lands.
- f. Identify and seek to remove impediments (e.g., confusing laws, costs) that limit the recreational hunting of elk. Ensure that laws and ordinances do not restrict unnecessarily the hunting of elk.

<u>Objective 2</u>: Throughout the tenure of this management plan, and where feasible, increase participation, as measured using metrics of participant visitation, in non-hunting recreational opportunities associated with elk within the Elk Management Zone and, when opportunities become available, for hunting.

Traditionally, recreationist numbers and days spent afield provide a common measure of demand for game management programs. Although recreation demand for elk currently is unknown, if the elk population is managed properly, DGIF should anticipate seeing an increase in recreationists coincident with an increase in the number of elk. An increase in participation will enable economic benefits to accrue. According to the 2011 National Survey of Fishing, Hunting, and Wildlife-Associated Recreation, over 2.5 million people participated in nonconsumptive wildlife activities (e.g., observing and photographing wildlife) in Virginia and contributed an additional \$959 million dollars to the state economy.

- a. Identify and evaluate non-hunting recreational opportunities associated with elk that exist in and near the Elk Management Zone and assess the management and regulatory conditions necessary to realize these uses.
  - i. Examine and evaluate existing and potential supply and demand issues related to non-hunting recreational opportunities, including, but not limited to: shed hunting, viewing, and photography.
  - ii. Monitor public recreational visitations to the region to determine if and how users interact with elk and engage in other elk-related activities.
  - iii. Conduct surveys of residents and visitors to assess recreational interactions and desires associated with elk.
  - iv. Investigate and seek ways to remove constraints and impediments to participation in elk-related recreation (e.g., restrictions on recreational access, impositions via local ordinance or confusing laws, cost, etc.), and monitor to avoid establishment of future impediments.
- b. In cooperation with partners, including private landowners and other agencies, provide accessible viewing opportunities in appropriate, safe, and acceptable locations.
- c. Use appropriate metrics to monitor changes in the supply and demand for non-hunting elk-related recreational opportunities.
- d. Ensure that participation in elk-related recreational opportunities, with special reference to elk viewing and photography, do not facilitate human-elk conflicts and/or lead to habituation of elk. Maintain prohibition of all supplemental feeding of elk.

- e. Collaborate and cooperate with appropriate entities (e.g., tourism agencies) to manage elk populations in ways that may enable tourism and economic benefits without compromising the attainment of other goals established in this plan.
  - i. Provide technical assistance, consultations, and referrals to assist the efforts of local communities in developing tourism opportunities or deriving elk-related economic benefits.
  - ii. Use agency resources to educate and inform constituents about elk-viewing opportunities and locations, and safe and ethical behavior while viewing.
- f. Create infrastructure (e.g., viewing platforms, parking lots, kiosks, etc.) to facilitate use of lands acquired for elk-related recreation, but with consideration toward minimizing the costs of future maintenance such facilities may require.

# <u>Objective 3</u>: Throughout the tenure of this plan, improve satisfaction of hunting and non-hunting-based elk recreationists.

Although the number of elk recreationists and recreation days spent afield provide some measure of recreational demand, recreational satisfaction is more complex and is influenced by other elements of the recreational experience, including, but not limited to, seeing elk and elk sign, hearing elk, being close to nature, being safe, and seeing trophy-sized elk. Managing for specific components of recreational satisfaction can enhance the overall recreational experience. Favorable recreational satisfaction will help retain elk hunting as an important and viable population management tool and foster opportunities for elk-based tourism.

- a. Until determined to be biologically sustainable for a viable population and until hunting options are defined and thoroughly evaluated, recreational elk hunting within the Elk Management Zone will be prohibited.
- b. Ensure that hunters registered their take of an elk outside the Elk Management Zone on their big game license at the time of harvest and record the harvest with the DGIF game harvest reporting system officially as an elk.
- c. Investigate the feasibility of, need for, and/or implications arising from instituting a separate elk tag and season for the recreational hunting of elk in Virginia.
  - i. Investigate and evaluate different tagging and pricing strategies and examine the regulatory/legislative implications, if any, necessary to implement each tag type. Examples to study may include: an additional notch tag on the existing Big Game License, with or without a change in price, and a stand-alone elk tag (created via legislation).

- ii. Evaluate the influence of tag structure and allocation options (e.g., silent auction, lottery) on (a) hunting as a management tool, (b) hunter opportunity (including equitable and fair access to a tag), and (c) the number of hunters likely to secure and possess an elk tag.
- iii. Examine and assess the impacts of season and bag limits for elk under various tag strategies on attaining stated population management goals.
- iv. Investigate the implications on the agency's ability to track the harvest of elk under an elk tag vs. when elk are taken as "deer."
- d. Before an elk season within the Elk Management Zone is adopted, investigate and evaluate appropriate means to equitably manage the allocation of opportunities among hunters (e.g., by weapon, by residency type [inside vs. outside EMZ; state vs. out-of-state]).
  - i. Investigate and evaluate implications from implementing a hierarchical prioritization scheme for allocating elk tags, as expressed by public values, on DGIF's ability to achieve elk management goals. Examine ramifications and/or consequences of sequentially favoring private landowners within southwest Virginia who provide meaningful public access for elk-related recreation first, then individuals who reside within the Elk Management Zone, then individuals who reside in counties west of and including Bland, Smyth and Washington counties, all other residents of Virginia and finally out-of-state residents.
  - ii. Identify/quantify recreational demand (including access) for different types of elk hunting (i.e., archery, muzzleloader, general firearms) using hunter surveys and other data collection methods (e.g., during mandatory harvest checking).
  - iii. Devise means to promote elk hunting among non-traditional constituent groups.
- e. Secure sufficient public access within the Elk Management Zone, prior to implementing any hunting activity, to ensure that lack of access does not constrain attainment of hunting goals.

# Objective 4: By 2021, define and, where necessary, modify how recreational elk hunting will take place to meet hunter satisfaction and population goals throughout Virginia.

Hunting is the preferred technique to manage the elk population and, as the elk population grows, it will become the important tool to manage elk herds within, and outside, the Elk Management Zone. To use hunting to meet population management goals, an effective, yet equitable, hunting program will need to be developed. This program should consider hunter demand and satisfaction to ensure that adequate numbers of elk hunters are available when needed to achieve goals.

- a. Identify attributes of desirable and undesirable hunting and non-hunting-based elk recreational experiences (e.g., recreationist density, specific characteristics of elk quality being sought, access needs, etc.).
- b. Biennially evaluate and improve satisfaction among elk hunters and non-hunting-based recreationists through appropriate mechanisms, including modification to existing regulations.
  - Determine the relative importance and sensitivity of measures of satisfaction and dissatisfaction as they relate to hunting and non-hunting elk recreational experiences.
  - ii. Assess and quantify elk hunter satisfaction, among particular hunting types (archery, muzzleloader, general firearms), and of the overall recreational hunting experience.
  - iii. Assess and quantify non-hunting recreationist satisfaction, among particular activities, and the overall recreational experience.
  - iv. Evaluate satisfaction affecting elk herd and recreational site characteristics throughout the Elk Management Zone and enact management actions where deficiencies exist.
- c. Investigate and implement population management methods that provide diverse elk recreation experiences and opportunities.
  - i. Alter herd management strategies and/or herd demographic characteristics to maximize satisfaction, where appropriate.
  - ii. Regulate and provide diverse hunting opportunity, harvest, and effort (e.g., eithersex opportunities, season length, access, season timing, bag limits, hunter densities, harvest allocation/opportunities) among user groups to satisfy demand and maximize overall satisfaction of elk hunters and attain desirable herd characteristics for non-hunting-based recreationists.
  - iii. Examine the need to develop and enact special regulations to govern or restrict elk hunting in select areas as means to promote other desired benefits.

# <u>Objective 5</u>: Throughout the tenure of this management plan, improve adoption and sustainability of recreational elk hunting behaviors that embody fair chase and ethical harvest.

Public perception of elk hunters and elk hunting activities has the potential to shape the future of hunting. Therefore, guidelines, regulations, and education pertaining to elk hunting should address concerns for safety, ethics, and fair chase.

#### **Potential Strategies:**

- a. Use surveys or other methods to assess the current state of elk hunting activities in relation to fair chase and ethical harvest implement programs to correct (eliminate; regulate) undesirable behaviors and promote desirable ones.
  - i. Develop and implement educational programs, guidelines, and recognition programs that promote acceptable hunter ethics and legal participation in hunting.
  - ii. Manage illegal activities to deter unsportsmanlike and unethical behavior through law enforcement, incentives, and other strategies.
  - iii. Maintain and enforce existing prohibitions on use of bait, feed, and natural scents (made of deer or elk tissues, excreta, or fluids) during the hunting of elk.
  - iv. Discourage wanton waste of elk meat by hunters using law enforcement, incentives, education, and other deterrent strategies.
- b. Examine and, where necessary, update DGIF's hunter education program to improve hunters' understanding regarding sportsmanship and the ethical pursuit of game, public perceptions of hunting, and how hunters' behaviors affect public perception and attitude.

### **DGIF "CONNECT" MISSION STATEMENT**

Connect people to Virginia's outdoors through boating, education, fishing, hunting, trapping, wildlife viewing, and other wildlife-related activities

# **DGIF "CONNECT" GOAL STATEMENT 1**

Promote people's awareness and appreciation of their role in wildlife conservation

# ELK MANAGEMENT PLAN — CONNECT GOAL 1

<u>Goal Statement:</u> Consistent with the plan's other goals, improve understanding and knowledge of the options, tools, and strategies available to manage elk while promoting awareness of elk, their role in the ecosystem, and their conservation.

Successful elk management depends not only on the best scientific information and techniques, but also on the support and engagement of a diverse citizenry. Public attitudes and perceptions often determine the success or failure of elk management actions, therefore, a knowledgeable and informed public needs a scientific foundation upon which to base their viewpoints. An informed public is less likely to experience long-term or consistent elk conflicts. An enhanced emphasis on public education is necessary to achieve elk management objectives.

<u>Objective 1:</u> Throughout the tenure of this management plan, increase the public's knowledge about and understanding of elk management, elk life history and behavior, and their role in the ecosystem.

- a. Promote DGIF as the primary source for elk-related information in Virginia.
  - i. Improve the public's perception and use of DGIF as a credible, trustworthy, and timely source of scientific information about elk and their management for all stakeholders.
  - ii. Provide timely, up-to-date, and readily accessible information about elk, elk management, and the elk program to users through the DGIF website and other media.
  - iii. Make an "Elk 101" educational curriculum and tutorial available for educator use.
  - iv. Ensure that all operational documents and protocols for the elk program are readily available to members of the public.
  - v. Annually tabulate and produce an annual elk status report that:
    - 1. Summarizes all forms of elk damage, including that inflicted upon agricultural commodities and property, residential homeowners, ecosystem functioning, vehicular collisions, forestry operations, animal health, human safety, mining reclamation, estimated economic impacts, tourism figures, or any other impacts to the public.
    - 2. Describes key parameters of the elk program in Virginia, including population estimates, herd demographics, elk locations.
    - 3. Assesses, documents, and interprets trends and/or changes in parameters.
- b. Using available public assessment methods, evaluate the current knowledge and perceptions of Virginians regarding elk, including basic life history, behavior, and management of elk, differences between elk and white-tailed deer, issues of liability and trespass, and regulations pertaining to elk.

- c. Investigate and evaluate outreach methods (e.g., brochures, public service announcements, social media, smart phone and browser apps, GIS-enabled databases and maps) as to their ability to disseminate information about elk effectively to targeted stakeholder audiences.
- d. Develop instructional and outreach programs and materials that address the following:
  - i. Identified shortcomings in knowledge and understanding or inaccurate perceptions of elk as identified in "Strategy b" above.
  - ii. Ecological impacts associated with elk.
  - iii. Basic life history and behavior of elk.
  - iv. Recreational and economic opportunities that elk may provide (i.e., hunting, viewing, tourism).
  - v. Elk-related conflicts (e.g., damage, disease) and the methods available to manage conflicts.
  - vi. Complexities of managing elk populations (e.g., CCC, ecological impacts, legal constraints, differences among land types and ownerships, balancing potential conflicts and opportunities) and the true costs/benefits of various elk management strategies.
  - vii. Laws, regulations, and responsibilities parties/individuals bear in preventing conflicts (e.g., trespass, firearms restrictions, road hunting, need for landowner permission, etc.).
  - viii. Liability protection for landowners who allow hunting (re: Code of Virginia §29.1-509)
    - ix. Roles and responsibilities of DGIF as they relate to wildlife disease issues.
    - x. Utilize collaborators (i.e., recognized experts, representatives from other government agencies, non-governmental organizations, universities) to assist with the development, dissemination, and delivery of scientifically accurate information about elk.
    - xi. Solicit and involve Virginia Farm Bureau Federation, Virginia Cooperative Extension, and other entities with established outreach networks to deliver educational programming to stakeholder groups with which those partners have close ties, and use instructional methods suited to the targeted audience (e.g., onsite demonstrations, field days, workshops, and other hands-on techniques).

- xii. Collaborate with the State Veterinarian to evaluate and disseminate relevant information about elk health and disease.
- e. Foster and engage in continuing facilitated public discussion with stakeholders about elk, their management, and resolving conflicts.
- f. Ensure that all DGIF employees aspire to and deliver a consistent message that clearly reflects the agency's position on management of Virginia's elk population.
  - i. Increase the knowledge and awareness among all DGIF staff about the life history and behavior of elk, their management, and the availability of information on these topics.

### **DGIF "PROTECT" MISSION STATEMENT**

Protect people and property by promoting safe outdoor experiences and managing human-wildlife conflicts

## **DGIF "PROTECT" GOAL STATEMENT 1**

Minimize wildlife-related conflicts while balancing conservation goals and human benefits

## **DGIF "PROTECT" GOAL STATEMENT 2**

Promote public safety for all people enjoying Virginia's wildlife and waterways

# ELK MANAGEMENT PLAN — PROTECT GOAL 1

<u>Goal Statement</u>: Minimize and mitigate local and regional human-elk conflicts. Promote a shared public-agency responsibility for managing conflicts, consistent with the attainment of other stated goals. Hunting is the preferred damage management approach, wherever feasible and safe to do so.

Most of the public resistance against establishing and expanding the elk herd in southwest Virginia stems from concerns about elk damage or other negative attributes associated with elk. Examples of damage commonly associated with elk in Virginia include crop depredation, elkvehicle collisions, and ecosystem and land reclamation impacts. Citizens, communities, DGIF,

and other agencies all share some responsibility in managing elk damage. Although DGIF has responsibility for providing opportunities and programs to control elk populations, the decisions and actions of landowners and community leaders directly influence the incidence of local elk damage and the effectiveness of programs developed to address damage. Citizens' decisions about planting gardens or ornamental plants, feeding elk or other wildlife, hunting elk or allowing elk to be hunted, erecting barriers to exclude elk, and participating in community planning processes all have impact on local elk movements and abundance, leading to consequences for themselves and their neighbors. Community leaders can influence human-elk conflicts depending upon decisions they make regarding whether to use elk control programs, enact ordinances, and/or involve and educate citizens. Elk hunting is a viable, cost-efficient management tool that not only maintains a healthy elk resource, but also diminishes crop depredation, elk-vehicle collision rates, and elk-ecosystem and land reclamation impacts.

# <u>Objective 1</u>: Throughout the tenure of this plan, minimize as much as possible the risk of elk-related disease outbreaks that may threaten humans or domestic animals.

Human diseases associated with elk include erhlichiosis, babesiosis, rabies, brucellosis, and bovine tuberculosis (TB). Bovine tuberculosis, which also affects cattle, has not occurred in Virginia since isolated cases were detected in captive fallow deer at two Tidewater facilities in the early 1990s. Rabies is very rare in elk, but caution is warranted for anyone handling a suspect animal. Brucellosis is a reportable livestock disease that can infect elk and may be transmitted by elk, but has not yet been found in Virginia's elk or livestock. Erhlichiosis and babesiosis are tick-borne human illnesses. Risks for a number of elk-related diseases can be minimized by curtailing human activities that concentrate deer (e.g., feeding deer, moving deer).

- a. Maintain and enforce a ban on the supplemental feeding of elk and discourage any other activities that unnaturally concentrate elk.
- b. Remove and test illegally-held captive elk or deer for CWD, bovine tuberculosis, brucellosis, and other diseases.
- c. Continue the existing testing procedures (as outlined in operational plans and protocols) on all elk that have been harvested, killed, or died of natural causes whenever and wherever such biological samples can be collected in a cost-efficient manner, and in coordination with hunters and other agencies and local officials.
  - i. Maintain and disseminate contact information about the Elk Harvest Line as means to enhance collection of biological samples from dead and harvested elk.
- d. Enforce regulations on the possession of captive cervids (elk and deer) to minimize the risk of disease transmission to wild elk.
- e. In compliance with the disease response plans, immediately respond to any detected cases of suspected disease in elk.

f. Develop, update, and follow disease surveillance and response plans and protocols as needed.

<u>Objective 2</u>: Throughout the tenure of this management plan, ameliorate and/or mitigate elk damage to agricultural operations, residential properties, industries, and private landowners as measured by calls for assistance from, and damage response services provided to, the affected parties.

Elk damage to agricultural crops represents one of the important public concerns related to elk management in Virginia. DGIF should use data on use of kill permits and from the Virginia Wildlife Conflict Helpline to obtain important information on elk crop damage. Resolution of wildlife damage incidents should be in accordance with best management practices, sound science-based decisions, and with public safety at the forefront of all decisions. Resolution strategies require periodic reexamination and updating to make sure management approaches reflect state-of-the-art practice.

- a. Annually review and update operational plans to ensure that response strategies represent the state of current knowledge and represent the most appropriate and cost-effective methods appropriate for Virginia.
  - i. Using appropriate assessment methodology, monitor and track the effectiveness of existing responses to and mitigation of elk damage complaints both within and outside the Elk Management Zone.
- b. Use hunting as the primary strategy to manage elk populations in areas of documented damage inflicted by elk.
  - i. Foster cooperation between hunters and those experiencing elk damage.
- c. Where necessary and appropriate, implement site-specific techniques to manage verified damage situations (e.g., kill permits).
  - i. Evaluate implications related to ethics, safety, and public perception when considering use of lethal damage-management methods (e.g., kill permits).
- d. Provide technical assistance to communities and landowners in the proper implementation of damage management strategies and tools for elk.
- e. Investigate the feasibility, effectiveness, and ramifications of expanding special hunting programs to meet unaddressed conflict resolution needs in residential areas.

- f. As appropriate, investigate the need and/or feasibility of implementing strategies designed for specific commodities or areas to respond in a timely fashion to unique situations.
- g. Investigate and evaluate alternatives for managing site-specific elk damage where use of hunting is determined to be ineffective, unacceptable, or not feasible (e.g., due to safety concerns) or where hunting of elk has not yet been implemented.
  - i. Determine the circumstances and/or conditions under which alternative damage management strategies would be deemed acceptable and/or effective.
  - ii. Evaluate the suitability of culling, fencing, and harassment as techniques to manage elk conflicts.
  - iii. Wherever alternative damage management strategies for elk are implemented, assess and monitor their effectiveness and public satisfaction with said alternatives.
- h. Investigate, evaluate, and where appropriate, implement programs designed to raise tolerance of damage (e.g., technical assistance on fencing, hunter access).
- i. Collaborate with other agencies, especially those with land holdings in or near the Elk Management Zone, to achieve elk damage objectives.
- j. Evaluate the effects of other conservation/environmental programs on elk conflicts (e.g., Conservation Reserve Program field borders).
- k. Develop better, cost-efficient, and meaningful metrics to assess and quantify damage inflicted by elk.
- 1. Investigate and evaluate the potential benefits derived from, feasibility of, and implications that arise from implementation of a wildlife damage reimbursement plan, such as might be provided through financial cost share incentives, direct compensatory payment, or increased harvest allocation opportunities.
- m. Locally manage the negative effects of elk on successful reclamation, with an emphasis placed on reestablishing ecosystem structure, function, and diversity via use of elk population control, elk exclusion, or other appropriate techniques.
- n. Work with regulatory agencies (e.g., DMME) to examine the feasibility of modifying existing bond release reclamation requirements to provide greater flexibility in establishing early successional habitats.

<u>Objective 3</u>: Throughout the tenure of the management plan, minimize elk-vehicle collisions, as measured by aggregated police and insurance company incidence reports.

As the population of elk in Virginia continues to expand, the potential for elk-vehicle collisions increases concurrently. Elk exhibit behaviors similar to deer that makes them susceptible to collisions, namely crepuscular and nocturnal activity. Although controlling elk populations through hunting will be a primary means to reduce collisions, DGIF should continue collaboration with VDOT and other partners to investigate highway mitigations options (e.g., fencing, underpasses, signage). Currently, data maintained by the Highway Loss Data Institute and State Farm Insurance, supplemented by police reports and data of the Virginia Department of Motor Vehicles, provide the best metric for tracking elk-vehicle collisions in Virginia.

- a. Use hunting as the primary strategy to manage elk populations in areas of documented higher incidence of elk-vehicle collisions.
- b. Coordinate annually with the Virginia Department of Transportation (VDOT), the Virginia Department of Motor Vehicles, the Virginia State Police, and representatives of the insurance industry to monitor elk-vehicle collisions within and outside the Elk Management Zone.
- c. Coordinate with other agencies, organizations, and entities, including private landowners, to develop habitat corridors within which elk can travel safely and to direct elk movements away from high traffic thoroughfares.
  - i. Investigate the installation of fencing to prevent elk from entering busy roadways.
  - ii. Investigate the installation of over/underpasses to provide safe passage for elk across busy roadways.
- d. Collaborate with representatives of local government planning departments to ensure that proposed development, rights-of-way management, and road construction projects consider impacts related to elk movement and to seek ways to reduce the potential for elk-vehicle collisions.
- e. Identify areas within and outside the Elk Management Zone of high elk crossing activity and promote greater driver awareness of the potential for elk-vehicle collisions in these areas.
  - i. Use land use data and models to identify potential areas near roadways that may display or promote high elk movement activity.
- f. Support research that improve knowledge about elk-vehicle incidents and develop new and/or improved methods to reduce or prevent elk-vehicle collisions in Virginia.

# <u>Objective 4</u>: Throughout the tenure of this management plan, minimize injuries associated with elk-related recreation, as reflected in a reduction of the number of physical encounters and injuries reported.

As the population of elk in southwest Virginia continues to expand and more people engage in elk-related recreation, the potential for a rise in injuries among different users also increases. Elk have caused injuries to wildlife viewers when people approach too close, especially during the rut and when elk believe offspring are threatened. Because elk currently are concentrated in a relatively small geographic area, risk exists for conflicts among hunters and between hunters and non-hunting recreationists. Although data on hunting-related injury for elk do not yet exist, Virginia hunters consistently have ranked feeling safe in the field as their most important hunting satisfaction component. Education and recreation management can help ameliorate some of the potential risks. Existing education and outreach programs should be examined, evaluated, and, where necessary, enhanced as means to reduce risk and maintain hunters' and other recreationists' safety.

- a. Uphold and monitor compliance with mandatory hunter safety certification for all elk hunters.
- b. Evaluate current education programs for their effectiveness in conveying information regarding safe hunting and viewing practices.
- c. Cooperate with other agencies and organizations to conduct programs and deliver hunter and recreationist safety information.
- d. Continue to enforce laws and regulations that address safety concerns.

## LITERATURE CITED

- Baker, R. H. 1984. Origin, classification, and distribution. Pages 1-18 *in* L. K. Halls, White-tailed deer: ecology and management. Stackpole Books, Harrisburg, PA, USA.
- Baldwin, W. P., and C. P. Patton. 1938. A preliminary study of the food habits of elk in Virginia. North American Wildlife Conference 3:747–755.
- Bender, L. C., S. M. Schmitt, E. Carlson, J. B. Haufler, and D. E. Beyer Jr. 2005. Mortality of rocky mountain elk in Michigan due to meningeal worm. Journal of Wildlife Diseases 41:134–140.
- Berger, J. 2004. The last mile: how to sustain long-distance migration in mammals. Conservation Biology 18:320–331.
- Bertwistle, J. 1999. The effects of reduced speed zones on reducing bighorn sheep and elk collisions with vehicles on the Yellowhead highway in Jasper National Park. In Proceedings of the third international conference on wildlife ecology and transportation. FL–ER–73–99. Florida Department of Transportation, Tallahassee (pp. 89-97).
- Biggs, J., S. Sherwood, S. Michalak, L. Hansen, and C. Bare. 2004. Animal-related vehicle accidents at the Los Alamos National Laboratory, New Mexico. Southwestern Naturalist 49(3): 384–394.
- Bowling, W., G. Jenkins, D. Crank, and J. Hast. 2015. 2015–2030 Kentucky elk management plan. Kentucky Department of Fish and Wildlife Resources, Frankfort, KY, USA.
- Brodie, J. H. Johnson, M. Mitchell, P. Zager, K. Proffitt, M. Hebblewhite, M. Kauffman, B. Johnson, J. Bissonette, C. Bishop, J. Gude, J. Herbert, K. Hersey, M. Hurley, P. M. Lukacs, S. McCorquodale, E. McIntire, J. Nowak, H. Sawyer, D. Smith, and P. J. White. 2013. Relative influence of human harvest, carnivores, and weather on adult female elk survival across western North America. Journal of Applied Ecology 50:295-305.
- Brook, R. K. 2009. Historical review of elk-agricultural conflicts in and around Riding Mountain National Park, Manitoba, Canada. Human-Wildlife Conflicts 3:72–87.
- Brook, R. K., and S. M. McLachlan. 2006. Factors influencing farmers' concerns regarding bovine tuberculosis in wildlife and livestock around Riding Mountain National Park. Journal of Environmental Management 80:156–166.
- Brook, S. M., J. Pluháček, R. Lorenzini, S. Lovari, M. Masseti, and O. Pereladova, 2016. *Cervus canadensis*. The IUCN Red List of Threatened Species 2016:e.T55997823A55997871. <a href="http://dx.doi.org/10.2305/IUCN.UK.2016-2.RLTS.T55997823A55997871.en">http://dx.doi.org/10.2305/IUCN.UK.2016-2.RLTS.T55997823A55997871.en</a>. Downloaded on 18 January 2017.
- Chitwood, M. C., B. J. Keller, H. S. Al-Warid, K. Straka, A. M. Hildreth, L. Hansen, and J. J. Millspaugh. 2018. Journal of Wildlife Diseases 54:95–100.

- Christianson, D. A., and S. Creel. 2007. A review of environmental factors affecting elk winter diets. Journal of Wildlife Management 71:164-176.
- Colorado Parks and Wildlife. 2016. FY15 Game Damage Annual Report. Colorado Parks and Wildlife, Denver, CO, USA.
- Cox, J. J. 2011. Tales of a repatriated megaherbivore: challenges and opportunities in the management of reintroduced elk in Appalachia. Proceedings of the 17th Central Hardwood Forest Conference 632–642.
- Cross, P. C., E. J. Maichak, J. D. Rogerson, K. M. Irvine, J. D. Jones, D. M. Heisey, W. H. Edwards, and B. M. Scurlock. 2015. Estimating the phenology of elk brucellosis transmission with hierarchical models of cause-specific and baseline hazards. Journal of Wildlife Management 79:739-748.
- Cross, R. H. Jr. 1950. Virginia's elk. Virginia Wildlife 11(6):10–11,22.
- DeBerti, J. 2006. Management plan for elk in Pennsylvania. Pennsylvania Game Commission, Harrisburg, USA.
- deCalesta D. S., and G. W. Witmer. 2005. Elk. Internet Center for Wildlife Damage Management. Last visited 11/6/2017. < http://icwdm.org/handbook/mammals/elk.asp>
- Dodd, N. L., J. W. Gagnon, S.Boe, A. Manzo, and R. E. Schweinsburg. 2007. Evaluation of measures to minimize wildlife-vehicle collisions and maintain permeability across highways: State Route 260, Arizona, USA. Final Project Report (2002-2006). Projects JPA 01-152 and JPA 04-024T. Submitted to Arizona Department of Transportation, Arizona Transportation Research Center, and the Federal Highway Administration. June 2007.
- Donovan, G., and P. Champ. 2009. The economic benefits of elk viewing at the Jewell Meadows Wildlife Area in Oregon. Human Dimensions of Wildlife 14:51–60.
- Ellingwood, M. R., and J. V. Spignesi. 1986. Management of an urban deer herd and the concept of cultural carrying capacity. Transactions of the Northeast Deer Technical Committee 22:42–45.Enck, J. W., and T. L. Brown. 2005. Social feasibility of restoring elk to West Virginia. Human Dimensions Research Unit Series No. 05-3, Cornell University, Ithaca, NY. 58pp.
- Enck, J. W., W. F. Porter, K. A. Didier, and D. J. Decker. 1998. The feasibility of restoring elk to New York State. State University of New York, Syracuse, USA
- FERMATA Inc. 2002. Plan for Elk Watching and Nature Tourism in North Central Pennsylvania. Technical Report prepared for: Lumber Heritage Region of Pennsylvania, North Central Pennsylvania Regional Planning and Development Commission, Pennsylvania Department of Conservation and Natural Resources, Pennsylvania Game Commission. 73 pp.

- Field, R. A., F. C. Smith, W.G. Hepworth, and W. J. Means 2003. The elk carcass. University of Wyoming Agricultural Experimental Station. Laramie, Wyoming. Publication B-594R.
- Fiorello, A., and D. Bo. 2012. Community-based ecotourism to meet the new tourist's expectations: an exploratory study. Journal of Hospitality Marketing & Management.21 (7):758-778.
- Forristal, V. E., S. Creel, M. L. Taper, B. M. Scurlock, and P. C. Cross. 2012. Effects of supplemental feeding and aggregation on fecal glucocorticoid metabolite concentrations in elk. Journal of Wildlife Management 76:694–702.
- Geist, V. 2002. Adaptive behavioral strategies. Pages 389–433 *in* North American elk Ecology and Management. Toweill, D. E., and J. W. Thomas, editors. Smithsonian Institute Press, Washington DC, USA.
- Great Smoky Mountains National Park (GRSM). 2010. Environmental assessment for the establishment of elk (Cervus elaphus) in the Great Smoky Mountains National Park. Elk Status and Management. United States Department of the Interior, National Park Service. 112 pp.
- Griffin, C. T. 2000. Survey research and public policy development: elk for southern Illinois. Journal of Applied Sociology 17:41 55.
- Gwynn, J. V. 1977. Elk stocking in Virginia. Unpublished report, Virginia Department of Game and Inland Fisheries, Richmond, Virginia.
- Harper, C. A., G. E. Bates, M. J. Gudin, and M. P. Hansbrough. 2004. A landowner's guide to native warm-season grasses in the mid-south. University of Tennessee Extension. 25pp. Knoxville, TN, USA.
- Harper, C. A., E. D. Holcomb, P. D. Keyser, J. L. Birckhead, J. C. Waller, and G. E. Bates. 2015. Native warm-season grasses; wildlife considerations when haying or grazing native warm seasons grasses. University of Tennessee Extension.8pp. Knoxville, TN, USA.
- Harrington J. L., and M. R. Conover. 2006. Characteristics of ungulate behavior and mortality associated with wire fences. Wildlife Society Bulletin 34:1295–1305.
- Hegel, T. M., C. C. Gates, D. Eslinger. 2009. The geography of conflict between elk and agriculture values on the Cypress Hills, Canada. Journal of Environmental Management 90:222–235.
- Hudson, R. J., and J. C. Haigh. 2002. Physical and physiological adaptations. Pages 199–257 *in* North American elk Ecology and Management. Toweill, D. E., and J. W. Thomas, editors. Smithsonian Institute Press, Washington DC, USA.
- Hui, C. 2006. Carrying capacity, population equilibrium, and environment's maximal load. Ecological Modelling 192: 317–320.

- Hurst, Z. M. and J. A. Parkhurst. 2018a. Public views regarding elk and elk management in Southwest Virginia: summary of a statewide telephone survey. Virginia Tech Department of Fish and Wildlife Conservation, Blacksburg, Virginia. 132 pp. (unpublished data)
- Hurst, Z. M. and J. A. Parkhurst. 2018b. Eastern U.S. elk management: a survey of managers' perceptions and practices. Virginia Tech Department of Fish and Wildlife Conservation, Blacksburg, Virginia. 99 pp. (unpublished data)
- Johnson, H. E., J. W. Fischer, M. Hammond, P. D. Dorsey, W. D. Walter, C. Anderson, K. C. VerCauteren. 2014. Evaluation of techniques to reduce deer and elk damage to agricultural crops. Wildlife Society Bulletin 38:358–365.
- Keller, B.J., Montgomery, R.A., Campa III, H.R., Beyer Jr, D.E., Winterstein, S.R., Hansen, L. P., and Millspaugh, L.P. 2015. A review of vital rates and cause-specific mortality of elk Cervus elaphus populations in eastern North America. Mammal Review 45: 146-159.
- Kentucky Department of Fish and Wildlife Resources (KDFWR). 2008. Annual Research Highlights, Volume II, September 2009. The Kentucky Department of Fish and Wildlife Resources. Pp. 80.
- Kentucky Department of Fish and Wildlife Resources [KDFWR]. 2018. KDE homepage. <a href="https://fw.ky.gov/">https://fw.ky.gov/</a> Accessed 30 July 2018.
- Knight, J. E. 2016. Are There Ways To Capture Value From Wildlife? Montana State University available at <animalrange.montana.edu> released 8/16/2016.
- Koele, B., and N. Balgooyen. 2015. Wildlife damage abatement and claims program 2015. Summary of Wisconsin damage and abatement. Available at <a href="http://www.dnr.state.wi.us/">http://www.dnr.state.wi.us/</a> Accessed 31 July 2018.
- Lacey, J. R., K. Jamtgaard, L. Riggle, and T. Hayes. 1993. Impacts of big game on private land in south-western Montana: landowner perceptions. Journal of Rangeland Management 46:31–37.
- Larkin, J. L., K. J. Alexy, D. C. Bolin, D. S. Maehr, J. J. Cox, M. W. Wichrowski, N. W. Seward. 2003. Meningeal worm in a reintroduced elk population in Kentucky. Journal of Wildlife Diseases 39:588–592.
- Larkin, J. L., J. J. Cox, M. W. Wichrowski, M. R. Dzialak, D. S. Maehr. 2004. Influences on release-site fidelity of translocated elk. Restoration Ecology 12:97–105.
- Lister, B., and C. McDaniel 2006. The wolves of Yellowstone. *In* Biology: An Interactive Exploration (Ecology 7: Predation). Retrieved from <a href="http://www.bioinfo.rpi.edu/bystrc/pub/artWolves.pdf">http://www.bioinfo.rpi.edu/bystrc/pub/artWolves.pdf</a>>
- Lord, B. E., C. H. Strauss, and W. M. Tzilkowski. 1999. Economic impact of elk viewing in rural Pennsylvania. Unpublished report presented at the 4th Annual Eastern States Elk Management Workshop, Clam Lake, Wisconsin.

- Maas-Hebner, K. G., W. H. Emmingham, D. J. Larson, and S. S. Chan. 2005. Establishment and growth of native hardwood and conifer seedlings underplanted in thinned Douglas-fir stands. Forest Ecology and Management 208:332–345.
- McCabe, R. E. 2002. Elk and Indians: Then and Again. Pages 121–197 *in* North American elk Ecology and Management. Toweill, D. E., and J. W. Thomas, editors. Smithsonian Institute Press, Washington DC, USA.
- McClafferty, J. A. 2000. An assessment of the biological and socioeconomic feasibility of elk restoration in Virginia. Thesis, Virginia Polytechnic Institute and State University, Blacksburg, VA, USA.
- McCullough, D. R., R. A. Garrott, J. F. Kirkpatrick, E. D. Plotka, K. D. Ralls, E. T. Thorne. 1993. Report of the Scientific Advisory Panel on Control of Tule Elk on Point Reyes National Seashore 7 (October 18, 1993), available at http://www.nps.gov/pore/getinvolved/upload/planning tule elk report scientific advisory panel 1993.pdf [hereinafter Panel Report (1993)].
- Meredith, J. A., J. A. Rodzen, J. D. Banks, R. Schaefer, H. B. Ernest, T. R. Famula, and B. P. May. 2007. Microsatellite analysis of three elk subspecies in California. Journal of Mammalogy 88:801-808.
- Merrill, E. H. 1994. Summer foraging ecology of wapiti (*Cervus elaphus roosevelti*) in the Mount St. Helens blast zone. Canadian Journal of Zoology 72:303–311.
- Messmer T.A, and S. Schroeder 1996. Perceptions of Utah alfalfa growers about wildlife damage to their hay crops: implications for managing wildlife. Great Basin Naturalist 56:254-260.
- Miller K. V., K. E. Kammermeyer, R. L. Marchinton, and E. B. Moser. 1987. Population and habitat influences on antler rubbing by white-tailed deer. Journal of Wildlife Management 51: 62 66.
- Miller, R. S., M. L. Farnsworth, and J. L. Malmberg. 2013. Diseases at the livestock-wildlife interface: status, challenges, and opportunities in the United States. Preventative Veterinary Medicine 110:119–132.
- Milner J. M., F. M. Van Beest, K. T. Schmidt, R. K. Brook, T. Storaas. 2014. To feed or not to feed? Evidence of the intended and unintended effects of feeding wild ungulates. Journal of Wildlife Management 78: 1322-1334.
- Montana Department of Fish, Wildlife, and Parks (MDFWP). 2004. Montana statewide elk management plan. Montana Department of Fish, Wildlife, and Parks, Wildlife Devision. Helena, MT. USA.
- Musgrave, R. S. 1993. Overview of Wildlife Law. Chapter 2 *in* State Wildlife Laws Handbook. Musgrave, R. S., and M. A. Stein editors. Government Institutes, Rockville, MD, USA.

- NLCD 2006 citation: Fry, J., Xian, G., Jin, S., Dewitz, J., Homer, C., Yang, L., Barnes, C., Herold, N., and Wickham, J., 2011. Completion of the 2006 National Land Cover Database for the Conterminous United States, PE&RS, Vol. 77(9):858-864.
- O'Gara, B. W. 2002. Taxonomy. Pages 3–65 *in* North American elk Ecology and Management. Toweill, D. E., and J. W. Thomas editors. Smithsonian Institute Press, Washington DC, USA.
- O'Gara, B. W., and R. G. Dundas. 2002. Distribution: Past and Present. Pages 67–119 *in* North American elk Ecology and Management. Toweill, D. E., and J. W. Thomas, editors. Smithsonian Institute Press, Washington DC, USA.
- Olsen, S. C., S. J. Fach, M. V. Palmer, R.E. Sacco, W. C. Stoffregen, and W.R. Waters. 2006. Immune responses of elk to initial and booster vaccinations with *Brucella abortus* strain RB51 or 19. Clinical and Vaccine Immunology 13:1098–1103.
- Organ, J.F., V. Geist, S.P. Mahoney, S. Williams, P.R. Krausman, G.R. Batcheller, T.A. Decker, R. Carmichael, P. Nanjappa, R. Regan, R.A. Medellin, R. Cantu, R.E. McCabe, S. Craven, G.M. Vecellio, and D.J. Decker. 2012. The North American Model of Wildlife Conservation. The Wildlife Society Technical Review 12-04. The Wildlife Society, Bethesda, Maryland, USA.
- Parker, G. 1970. A winter study conducted to determine the size, composition, types of browse and range on the elk herd in the Peaks of Otter area located in Bedford and Botetourt Counties, Virginia. Unpublished report, U. S. National Park Service. 34 pp.
- Pennsylvania Game Commission. 2018. Pennsylvania Game Commission homepage. https://www.pgc.pa.gov/. Accessed 30 July 2018.
- Peterson, M. N. 2004. An approach for demonstrating the social legitimacy of hunting. The Wildlife Society Bulletin 32:310 321.
- Plummer I.H., C. J. Johnson, A. R. Chesney, J. A. Pedersen, M. D. Samuel. 2018. Mineral licks as environmental reservoirs of chronic wasting disease prions. PLoS ONE 13(5): e0196745. https://doi.org/10.1371/journal.pone.0196745.
- Polziehn, R. O., and C. Strobeck. 2002. A phylogenetic comparison of red deer and wapiti using mitochondrial DNA. Molecular Phylogenetic Evolution 22:342–356.
- Popp, J. N. 2017. Population Dynamics of Reintroduced Elk (*Cervus elaphus*) in Eastern North America. Dissertation, Laurentian University, Sudbury, Ontario.
- Popp, J. N., T. Toman, F. Mallory, and J. Hamr. 2014. A century of elk restoration in Eastern North America. Restoration Ecology 22:723–730.
- Proffitt, K. M., J. L. Grigg, K. L. Hamlin, and R. A. Garrott. 2009. Contrasting effects of wolves and human hunters on elk behavior responses to predation risk. Journal of Wildlife Management 73:345-356.

- Raedeke, K. J., J. Millspaugh, and P. E. Clark. 2002. Population characteristics. Pages 449–491 *in* North American elk Ecology and Management. Toweill, D. E., and J. W. Thomas, editors. Smithsonian Institute Press, Washington DC, USA.
- Reed, D. H., J. J. O'Grady, B. W. Brook, J.D. Ballou, and R. Frankham. 2003. Estimates of minimum viable population sizes for vertebrates and factors influencing those estimates. Biological Conservation 113: 23–34.
- Rhyan, J. C., and T. R. Spraker. 2010. Emergence of diseases from wildlife reservoirs. Veterinary Pathology 47:34–49.
- Rocky Mountain Elk Foundation. Elk Facts. Last visited 3-2016. <a href="http://www.rmef.org/ElkFacts.aspx">http://www.rmef.org/ElkFacts.aspx</a>.
- Ryckman, M. J., R. C. Rosatte, T. McIntosh, J. Hamr, and D. Jenkins. 2010. Postrelease dispersal of reintroduced elk (*Cervus elaphus*) in Ontario, Canada. Restoration Ecology 18:173–180.
- Samuel, W.M., M.J. Pybus, D.A. Welch, and C.J. Wilke. 1992. Elk as a potential host for meningeal worm: implications for translocation. Journal of Wildlife Management 56(4):629-639.
- Scheider, J., D. S. Maehr, K. J. Alexy, J. J. Cox, J. L. Larkin, and B. C. Reeder. 2006. Food habits of reintroduced elk in southeastern Kentucky. Southeastern Naturalist 5:535–546.
- Schmitt, S. M., D. J. O'brien, C. S. Brunning-Fann, and S. D. Fitzgerald. 2005. Bovine tuberculosis in Michigan wildlife and livestock. Wildlife Disease and Zoonotics 969:262–268.
- Shafer, E. L., R. Carlane, R. W. Guldin, and H. K. Cordell. 1993. Economic amenity values of wildlife: six case studies in Pennsylvania. Environmental Management 17(5):669–682.
- Smallidge, S. T., H. J. Halbritter, T. T. Baker, N. K. Asheroft, D. S. Cram, J. M. Fowler. 2015. Elk and Livestock in New Mexico: Issues and Conflicts on Private and Public Lands. New Mexico State University, Las Cruces, NM, USA.
- Smith, B. L. 2007. Migratory behavior of hunted elk. Northwest Scientific Association 81:251–264.
- Smith, D., R. Peterson, and D. Houston. 2003. Yellowstone after wolves. BioScience 53:330-340.
- Southern & Eastern Kentucky Tourism Development Association (SEKTDA). 2007. Elk and wildlife viewing potential for southern and eastern Kentucky. Southern & Eastern Kentucky Tourism Development Association, Green, KY, USA. Accessed 3/7/2018 http://www.trailsrus.com/kywildlife/

- Steele, J. 2015. Who is the antler man and what does he do? Article from goHUNT.com 24 March 2015. Steele homepage. < https://www.gohunt.com>. Accessed 31 July 2018.
- Tennessee Wildlife Resources Agency. 2018. Tennessee Wildlife Resources Agency homepage. < <a href="https://www.tn.gov/twra.html">https://www.tn.gov/twra.html</a> Accessed 30 July 2018.
- Thorne, T. E., E. S. Williams, W. M. Samuel, T.P. Kistner. 2002. Disease and Parasites. Pages 351–387 *in* North American elk Ecology and Management. Toweill, D. E., and J. W. Thomas editors. Smithsonian Institute Press, Washington DC, USA.
- Toweill, D. E., and J. W. Thomas. 2002. North American elk Ecology and Management. Smithsonian Institute Press, Washington DC, USA. 962 pp.
- TWRA. 2005. Unpublished status report on elk in TWRA Strategic Plan, 2006-2012. TN Wildlife Resources Agency, Nashville, TN, USA.
- U.S. Census Bureau. 1960. Historical Statistics of the United States: Colonial times to 1957. US Department of Commerce, Washington, D.C., Library of Congress Card No. 60-9150.
- U.S. Department of Agriculture. 2012. National Agricultural Statistics Service, County Data. Available online: <a href="https://www.nass.usda.gov/Data\_and\_Statistics/">https://www.nass.usda.gov/Data\_and\_Statistics/</a> last modified 2/23/2017. Visited 3/13/2017.
- U.S. Department of the Interior, U.S. Fish & Wildlife Service, National Elk Refuge (USDOI). 2007. Final Bison and Elk Management Plan and Environmental Impact Statement: Final environmental impact statement. U.S. Department of the Interior, U.S. Fish & Wildlife Service, National Elk Refuge. 24 pp.
- U.S. Department of Transportation, Federal Highway Administration. 2008. Wildlife-vehicle reduction study: report to congress. <a href="http://www.fhwa.dot.gov/publications/research/safety/08034/03.cfm">http://www.fhwa.dot.gov/publications/research/safety/08034/03.cfm</a>. Accessed 19 March 2017.
- U.S. Fish and Wildlife Service (USFWS). 2017. 2016 Survey of fishing, hunting and wildlife-related recreation. United States Department of the Interior and United States Fish and Wildlife Service. Washington D.C. USA.
- U.S. Fish and wildlife Service and U. S. Census Bureau (USFWS). 2016. National Survey of fishing, hunting, and wildlife associated recreation. U.S. Department of the Interior and Department of Commerce. Washington D.C.
- Virginia Department of Conservation and Recreation (VDCR). 2016. Virginia's natural resources education guide. Ch. 5 Virginia's Minerals and energy resources. PDF available online at <a href="http://www.dcr.virginia.gov/environmental-education/document/vnreg-minerals-resource.pdf">http://www.dcr.virginia.gov/environmental-education/document/vnreg-minerals-resource.pdf</a>> Visited 3-2016.

- Virginia Department of Game and Inland Fisheries (DGIF). 2005. Black bear damage programs. House Document No.95 to the Governor and General Assembly of Virginia. Virginia Department of Game and Inland Fisheries, Henrico, VA, USA.
- Virginia Department of Game and Inland Fisheries (DGIF). 2010. Elk Restoration and Management options for Southwest Virginia. Virginia Department of Game and Inland Fisheries, Henrico, VA, USA.
- Virginia Department of Game and Inland Fisheries (DGIF). 2014. Virginia wild turkey management plan, (2013–2022). Virginia Department of Game and Inland Fisheries, Henrico, VA, USA.
- Virginia Department of Game and Inland Fisheries (DGIF). 2015. Virginia deer management plan, (2015–2024). Virginia Department of Game and Inland Fisheries, Richmond, VA, USA.
- Wagner, K. K., R. H. Schmidt, and M. R. Conover. 1997. Compensation programs for wildlife damage in North America. Wildlife Society Bulletin 25:312–319.
- Walters, W. D., M. J. Lavelle, J. W. Fischer, T. L. Johnson, S. E. Hygnstrom, and K. C. VerCauteren. 2010. Management of damage by elk (*Cervus elaphus*) in North America: a review. Wildlife Research 37:630–646.
- Waters, W. R., G. E. Stevens, M. A. Schoenbaum, K. A. Orloski, S. R. Austerman, N. B. Harris, S. M. Hall, B. V. Thomsen, A. J. Wilson, R. E. Brannian, J. T. Nelson, S. Schafer, J. Esfandiari, M. Dutton, R. Greenwald, and K. P. Layshchenko. 2011. Bovine Tuberculosis in a Nebraska herd of farmed elk and fallow deer: a failure of the tuberculin skin test and opportunites for serodiagnosis. Veterinary Medicine International. Article ID 953985, 8 pages doi:10.4061/2011/953985.
- White, P. J., K. M. Proffitt, L. D. Mech, S. B. Evans, J. A. Cunningham, and K. L. Hamlin. 2010. Migration of northern Yellowstone elk: implications of spatial structuring. Journal of Wildlife Management 91:827–837.
- William, S. 2014. The growth of the global ecotourism industry. Published 02/24/2014. ECOwanderlust. Last visited 09/07/2017 < <a href="http://ecowanderlust.com/ecotourism-2/growth-global-ecotourism-industry/1487">http://ecowanderlust.com/ecotourism-2/growth-global-ecotourism-industry/1487</a>>
- Wilson, D.E., and Mirrermeier, R. A. eds (2011). Handbook of Mammals of the world. Volume 2. Hooved Mammals. Lynx Edicion, Barcelona.
- Witmer, G. W. 1990. Re-introduction of elk in the United States. Journal of the Pennsylvania Academy of Science 64:131-135.
- Witmer, G.W. and R. Cogan 1989. Elk and crop damage in Pennsylvania. Eastern Wildlife Damage Control Conferences 4:220–224.

- West Virginia Division of Natural Resources (WVDNR). 2016. West Virginia elk management plan FY2016 FY2020. West Virginia Division of Natural Resources Wildlife Resources Section, South Charleston, WV, USA.
- Wood, R. K. 1943. The elk in Virginia. Thesis, Virginia Polytechnic Institute, Blacksburg, VA.
- Zysik, J. R. and W. F. Porter. 2005. Biological feasibility of potential habitat for elk in West Virginia. Final Report, State University of New York, Syracuse, NY. 42pp.

# **APPENDICIES**

#### APPENDIX A: MEMBERS OF THE ELK STAKEHOLDER ADVISORY COMMITTEE

Stakeholder Category	First	Last_Name	Organization / Background	
Hunters/	Kathy	Funk	State Chair, RMEF	
Consumptive	John	Taylor	Southwest Virginia Coalfields Chapter Member, RMEF	
users	Mike	Giles	Past President (2008-13) Appalachian Highlands Chapter of The Ruffed Grouse Society	
	Andy	Smith	President Elect, VA Cattlemen's Association	
Agriculture/	Wilmer	Stoneman	Associate Director of Governmental Relations, Virginia Farm Bureau	
Farming	Emily	Edmondson	Virginia Farm Bureau local member	
	David	Lawson	Vineyard owner, (past Wise-Dickenson VA Farm Bureau President)	
Large-parcel Landowners	Barry	Garten*	USFS District Ranger, Clinch Ranger District	
	Chris	Stanley	Director of Engineering and Permitting, Cambrian Coal Group, Clintwood Elkhorn Mining LLC	
	James	Walters	Director of Forestland Operations, Fountain Forestry	
	Lynda	Stuart	CEO and President of Stuart Land and Cattle Co.	
Conservation Brad Kreps C		Kreps	Clinch Valley Program Director, The Nature Conservancy	
Values	Sharon	Ewing	Manager of Virginia State Parks District 6, Department of Conservation and Recreation	
Tourism/ Economic	Randy	Rose*	Heart of Appalachia Tourism Authority-Virginia Tourism Corporation	
Development	Mary	Belcher*	Executive Director, Buchanan County Chamber of Commerce	
D	Tom	Gilliam	Member of Virginia Master Gardeners and Master Naturalists	
Residents	John	Puckett	Scott County Sheriff	

<sup>\*</sup>These representatives were not able to attend each SAC meeting, but sent a representative from their agency to provide input in their absence (substitute members are not listed).

## APPENDIX B: DGIF ELK TECHNICAL COMMITTEE MEMBERS

Name	Title
Al Bourgeois	Region 4 District Biologist
Shannon Bowling	Region 3 Terrestrial Manager
Jamie Davis	Region 3 Conservation Police Captain
Tom Hampton	Region 3 Lands and Facilities Manager
Jay Jeffreys	Terrestrial Science Team Coordinator
David Kalb	Elk Project Leader
Megan Kirchgessner	Wildlife Veterinarian
Matt Knox	Deer Project Coordinator
Nelson Lafon	Deer Project Coordinator
Brian Moyer	Recreation Program Manager
David Steffen	Terrestrial Science Team Coordinator
Betsy Stinson	Region 3 District Biologist
Seth Thompson	Region 3 District Biologist
Mark VanDyke	Region 3 Conservation Police Officer

#### APPENDIX C: ELK RESTORATION IN NEIGHBORING AND OTHER STATES.

#### EASTERN KENTUCKY

Elk were presumably found across Kentucky before European settlement (O'Gara and Dundas 2002). The Walker expedition from Virginia in 1769 observed an abundance of elk, but the species was extirpated from Kentucky by the mid-1800s (O'Gara and Dundas 2002).

Two reintroductions of elk have taken place in Kentucky. In February 1996, managers of the Land Between the Lakes National Recreation Area (LBL) released 29 elk from Elk Island National Park (EINP), Alberta, Canada into a 670-ac fenced wildlife viewing area (McClafferty 2000). Of more consequence to Virginia, between December 1997 and March 2002, Kentucky Department of Fish and Wildlife Resources (KDFWR) translocated 1,541 elk from 6 states (AZ, KS, ND, NM, OR, and UT) and released them at 8 different sites in the Cumberland Plateau of southeastern Kentucky (KDFWR 2005).

Objectives of the second effort were to restore a sustainable population of 8,000 elk to 16 counties (4.1 million acres) in southeastern Kentucky (bordering Tennessee, Virginia, and West Virginia) and restrict elk from becoming established outside of this ERA (KDFWR 2005). The original zone was 14 counties with a 10-county buffer zone on the northern and western edges. In 2004, buffer counties were removed and 2 counties adjacent to the Tennessee ERA were added to the zone (KDFWR 2005). A feasibility study (Phillips 1997, in McClafferty 2000) had suggested that free-ranging elk could survive on >2,400,000 acres of forested lands in southeastern Kentucky. Southeastern Kentucky was chosen for restoration because of low human population density, limited row crops and urban centers, and 12,000 acres of surface-minded topography with reclaimed vegetation (Larkin et al. 2003).

Translocated elk were kept in holding facilities at capture locations and tested for a number of diseases, including brucellosis, tuberculosis, Johne's disease, vesticular stomatitis, anaplasmosis, and blue tongue (Larkin et al. 2003). Each elk was fitted with radio-transmitters and mortality switches. Complete necropsies were performed on all dead elk that could be found, and 49% of all known mortalities were capture-related (Larkin et al. 2003). Annual survival and reproductive output observed during the first 3 years of the restoration program were high but typical for a colonizing ungulate population with good nutrition and little or no predation (Larkin et al. 2003). During 2005, 43 elk died from meningeal worms (*Parelaphostrongylus tenuis*), 11 from vehicle strikes, 12 from poaching; *P. tenuis* was most prevalent in calves and yearlings (KDFWR 2005). No other diseases were linked to elk deaths.

Regulated hunting accounts for most elk mortality in Kentucky, but increasing harvests suggest that hunting is not yet limiting the growth of the population (KDFWR 2009). Elk are harvested primarily by hunters who draw tags, although a number of elk have been killed since 2004 by deer hunters outside of the ERA, where population control is desired. In 2004, 41 tags were made available to the general public (KDFWR 2005). Of 60 elk taken that year, 23 were outside of the ERA. In 2005, 100 elk tags were issued (50 bulls and 50 cows). In 2008, 400 tags were issued and 347 elk were harvested (Wills 2009). In 2009, the 1000 elk tags issued included 250 bull tags and 750 cow tags (KDFWR 2009). Overall, 96% and 89% of bull and cow hunters, respectively, have been successful (KDFWR 2009).

Elk have not moved far from their release sites despite strong population growth (Wills 2009). The estimated elk population in southeastern Kentucky has grown from 5,700 in 2007 to 9,000 in 2009 (Wills 2007, 2009). In 2017, with an estimated 10,000-15,000 elk, Kentucky is again setting goals to increase the distribution of the herd through decrease in cow tags and movement of animals within their own elk zone. The successful establishment of this elk herd

may relate to starting out with a high population, which has much less demographic variation than a small herd, like that in the Great Smoky Mountains National Park in North Carolina (Murrow et al. 2009).

#### GREAT SMOKY MOUNTAINS, NORTH CAROLINA

Elk were historically numerous in the Carolinas but declined in the 1700s due to habitat loss, overhunting, and competition with livestock. Eastern elk were extirpated in the region surrounding the present-day Great Smoky Mountains National Park (GSMNP) by the mid 1800's, with exceptions reported in the Black Mountains of North Carolina (Murrow et al. 2009).

An experimental release of elk was made in 2001-2002 into the Cataloochee area of the GSMNP, per the National Park Service policy to restore extirpated native species (Murrow et al. 2009). Elk were obtained from EINP (n = 27) and LBL (n = 25; LBL received elk from EINP in 1996). The elk were acclimated in a pen next to the Cataloochee release site for 60 days (Murrow et al. 2009).

Poor calf recruitment, partly due to black bear predation, has caused low population levels and low population growth in models (Murrow et al. 2009). Only 61 elk were estimated in Cataloochee in 2006. Model projections suggest that demographic variation imperil this small population in the future. The largest source of mortality for adults and subadults has been meningeal worms; black bears have been the largest source of calf mortality. Some cows have started to calve in densely vegetated habitat to avoid detection by bears, a learned behavior seen in the Western US. Removal of some bears until this behavior is learned, along with prescribed burning to create more hiding cover is recommended to increase calf survival (Murrow et al. 2009). GSMNP staff has noted success after moving black bears before and during calving seasons in recent years (K. Delozier, GSMNP, personal communication). In addition, augmenting the herd when disease restrictions allow would be helpful (Murrow et al. 2009).

#### NORTHEASTERN TENNESSEE

The last Eastern elk was killed in Tennessee in the mid-1800s (Wathen et al. 1997, TWRA 2005). Since then, restoration has been contemplated in western and eastern Tennessee, but only accomplished in the latter (TWRA 2005).

The Tennessee Wildlife Resources Agency (TWRA), recognizing that elk restoration across Tennessee was unrealistic, conducted a process in the 1990s to identify areas of greatest potential should the decision be made to reintroduce elk (Wathen et al. 1997). The TWRA elk team identified 3 areas in TN with the most potential: Land Between the Lakes (LBL) in western Tennessee (near the Kentucky LBL herd), the northern Cumberland Plateau, and the northern Cherokee National Forest (Wathen et al. 1997). TWRA proposed elk introduction at LBL, but retracted the proposal due to strong local opposition (TWRA 2005). In 1999, in response to citizen interest in elk in eastern Tennessee, public meetings were held and a formal request to TWRA was made in August 2000 to reintroduce elk into the Cumberland Plateau region (TWRA 2005). This area is adjacent to Kentucky's elk restoration area, so interstate coordination was considered necessary (Wathen et al. 1997). However, it was noted by Wathen et al (1997) that this region includes large acreage of TWRA lands as well as timber and coal company lands where openings and access for elk hunting and viewing could be managed.

The Tennessee restoration area comprises 670,000 acres in Scott, Morgan, Campbell, Anderson and Claiborne counties (TWRA 2005). In December 2000, 50 elk were obtained from EINP in Alberta with subsequent releases from EINP in 2001 and 2002. In 2003, 30 elk from LBL, Kentucky were released (TWRA 2005). Tennessee moved another 34 elk from LBL in winter 2008

(Wills 2009). A number of the elk have been radio-collared and all have been tagged (TWRA 2005). The elk population has grown from an estimated 160-200 in 2007 to over 300 in 2009 (Wills 2007, 2009). The plan is a population of 1400-2000 elk (TWRA 2005). It was predicted in 1997 that a huntable population of 500 elk could be achieved in 7-17 years (Wathen et al. 1997). In fact, the first hunt (for bulls only) was held during October 2009 (TWRA 2009, Wills 2009) and 5 bulls were harvested (Bennett, TWRA, personal communication). Hunts have been conducted annually through 2017, but are still limited in number with few cow tags.

#### SOUTHERN WEST VIRGINIA

Eastern elk were common throughout West Virginia prior to European settlement, particularly in the higher mountains (Zysik and Porter 2005). The last killing of native elk was probably in 1843 in Canaan Valley, but perhaps a small herd remained near the headwaters of the Tygart and Greenbrier Rivers as late as 1875 (O'Gara and Dundas 2002, Enck and Brown 2005).

West Virginia began considering elk restoration in 1999 (Zysik and Porter 2005). An elk habitat suitability model was developed for West Virginia and identified three regions with the best habitat potential for elk restoration (Zysik and Porter 2005). The Monongahela area in northeastern West Virginia has the most suitable habitat in aggregate and is adjacent to the Shenandoah region identified in Virginia's feasibility study (McClafferty 2000). The Ohio Hills region, with the highest quality habitat, has less aggregate habitat and is less preferable due to roads. The Southern Coal Fields has the lowest habitat quality due to relatively less total open area, which has been primarily created by surface-mined sites that are larger than optimal for elk. However, the latter area is adjacent to both the Kentucky elk restoration area and the Southwest region identified in Virginia's feasibility study (McClafferty 2000, Zysik and Porter 2005).

Cornell University conducted a social feasibility assessment, based on general population surveys, for the Monongahela (eastern) and Southern Coal Fields (southern) regions (Enck and Brown 2005). The Ohio Hills region was excluded because it was not considered a realistic prospect for elk restoration. Majorities of survey respondents in both areas (~75% in the southern region and 66% in the eastern region) supported elk restoration in their county. Survey respondents apparently based their expectations about the likely benefits and problems with elk on their real experiences with deer; however, they apparently believed elk were slightly less likely to be beneficial and slightly more likely to be problematic than deer (Enck and Brown 2005). Of 10 possible impacts from a restored elk population, few respondents in the southern area evaluated any impacts as negative; however, 2 impacts of concern in the eastern area were vehicle collisions and crop damage. Three positive impacts expected in both areas were tourism, preservation of a species, and "return of a missing component of wilderness" (Enck and Brown 2005).

The WVDNR finished an elk management plan for the southwestern portion of West Virginia in 2016, In addition to "passive restoration" of elk colonizing from Kentucky, the plan also includes active restoration efforts.

During Kentucky's restoration efforts, 394 elk were released in Martin and Pike counties, Kentucky, which border West Virginia. The Southern Coal Fields area was finally determined as the best potential for WV elk success and WVDNR released the first 24 elk of a restoration effort in 2017. An agreement with AZ was reached to allow 60 additional animals to be captured and released in 2018. The West Virginia elk restoration zone, as of 2017, includes all or parts of 7 Southwestern counties (bordering KY and VA): Logan, Mingo, Lincoln, Wayne, Boon, McDowell and Wyoming (WVDNR 2016).

# APPENDIX D: UNANTICIPATED OUTCOMES AND UNMATERIALIZED EXPECTATIONS OF AN ELK RESTORATION.

To gauge the potential for unanticipated outcomes, managers in the East were asked to share thoughts and experiences on events or issues that clearly were not anticipated or expected in hopes of raising awareness and to identify when, during program implementation, these issues arose. Response varied most noticeably depending on whether the agency still was establishing their elk herd or whether implementation had been completed. For those still establishing a herd, qualitative responses of managers regarding the unexpected focused mostly on their surprise about the public's acceptance and interest in the restoration effort:

- "A majority of the public accepts elk locally within our management zone"
- "Huge spike in local tourism, drawn in just to 'see the elk"
- "Overall, we have had a positive response from the public both locally and statewide"
- "There have been some groups that have been reluctant to the concept of elk in [State], but overall the experience I feel has been positive").

Other unanticipated issues managers identified arose relative to their surprise over the herd's expected growth in population size and distribution:

- "Brain worm"
- "Lack of population growth"
- "The slow growth of population ..."
- "That cow elk do not disperse"
- "If you want to expand elk distribution, you must move elk on the landscape"
- "The elk staying extremely local to the original release site as well as the way the local public have adopted the elk."

Once an elk population became established, unanticipated outcomes focused on difficulties encountered as politics influenced management:

- "Political involvement in management"
- "The politicization of elk management...our elk program has rocketed into the most politicized species across the agency, by far"
- "Excessive opposition to any increase in elk numbers from the producers and associated organizations"
- "A strong polarization between non-consumptive users (elk viewers) and consumptive users (hunters). I expected a more stable balance between the two groups."

Other areas of unanticipated concern arose over disease, access, and the public's interest in population status:

- "The threat of disease is opening access to hunting on private land"
- "Discovery of CWD in the deer and elk herd within elk range. The [agency] has tested for CWD since 1997. None of the elk tested positive until 2015."
- "Providing population estimates."

Although attention to unanticipated outcomes is important, recognizing issues and/or outcomes that previously were expected to arise, but did not, is equally valuable to an agency. Consideration of unmaterialized outcomes may help agency staff direct management efforts and resources to real issues of importance rather than to outcomes that the collective experience of others suggest are not likely to occur. As was true in the case of unanticipated issues, the timing of where a restoration program is in its evolution often predicts whether the expectations an agency has about its program are accurate and proper. In many cases, managers' comments suggest that restoration takes longer than expected and sufficient time for the expected outcome(s) to arise simply has not past. A good example of this was managers' comments relative to their expectations about elk-landowner conflicts, where a much-anticipated need for attention on resolving damage or other conflict problems had not yet occurred:

- "Landowner-elk conflicts are at a minimum right now and could materialize as the herd gets bigger"
- "To date nearly no landowner complaints related to elk"
- "Pasture and agricultural damage has been minimal (knock wood), but our population is still small and new; as it matures, we still anticipate mitigating some problems."

Similar surprise was expressed by some managers regarding the lack of dispersal exhibited by elk, when the expectation had been an anticipated challenge of keeping elk within a management area:

• "Initially there was concern that elk would not stay in the elk range. With [state's] elk on the [location] elk range, this has not been a problem. For [another state's] elk on the [another location] area, this has been a problem initially. Time will tell if this problem persists, and whether it will be a problem on the [location] elk range."

Even among states with mature restoration programs and well-established elk populations, unmaterialized expectations continued to surprise managers. For restoration programs early in their maturation, the following comments may serve as useful examples of areas an agency may wish to give closer consideration:

- "Negative human-elk interactions (including vehicle collisions) have not increased in proportion to the herd's observed population growth"
- "Ag damage and vehicle collisions not as bad as expected"
- "No CWD on the feed grounds"
- "Private land utilization allowing landowners the opportunity to hunt elk will help with private landowner issues"
- "If a continued emphasis is placed on elk viewing, habituation will continue to worsen and likely result in dangers to human safety and/or vilification of elk hunting"
- "Elk tourism is yet to take off to any degree."

#### APPENDIX E: COMMENTS RECEIVED FROM PUBLIC

#### **Public Comment Period**

Open public comments for the draft of the Virginia Elk Management Plan 2019–2018 were accepted from November 5<sup>th</sup>, 2018 through December 5<sup>th</sup>, 2018. The open comment period was announced via news reports, newspaper article, social media as well as being distributed through information sources provided through Stakeholder Advisory Committee members. A total of 202 unique comments were received from 218 commenter individuals or organizations. All but 3 comments came in through the online comment form available on the DGIF website.

#### **Distribution of Plan Comments**

We received comments regarding the Virginia Elk Management Plan 2019–2018 from 75 Virginia Counties or Independent Cities as well as comments that originated in 5 other States (7 total non-Virginia comments). Comments came from Counties highlighted orange or Independent Cities within the County.



Figure 23. Comments regarding the Virginia Elk Management Plan 2019 - 2028 came from the public during the November  $5^{th}$  through December  $5^{th}$  2018 open public comment period came from areas in Virginia highlighted in orange.

The following table shows summaries of each unique comment sent in regarding the Elk Management Plan, what section of the plan each comment addresses, and the response to these comments including if any changes were made to the plan as a result of the comment(s). Full comments are available upon request.

County/City	Value Summary	Goal: Objective	Changes to Plan/ Response
Prince William	Support for current EMZ, support for no more introductions, support for minimization of negative environmental/ ecosystem impacts, support for habitat evaluations, desire for additional stakes to be represented on the SAC	OGP 2; OGP 3; Cnsv 2-obj 1; Cnsv 1-obj 1; OGP 4	For the tenure of this plan the EMZ will remain three counties. Through the tenure of this plan there will be no additional reintroductions or introductions into new areas. Current objectives address elk related ecosystem impacts including on other species. Current objectives address evaluating habitat availability on both public and private lands to ensure a healthy elk herd within the EMZ. Stakes will continually be evaluated, and stakeholders were from a multitude of stakes which will continue to be involved in future plans.
Giles	desire for expansion of elk protections, desire for additional animal movements throughout Virginia, separate elk from deer tag, remove elk from kill permit, support for limited elk hunting, operational hunting suggestions, desire for safe wildlife crossing of highways	OGP 2; OGP 3; Cnsv 2-obj 2; Ptct 1-obj 2; Csnv 3-obj 4; Ptct 1-obj 3	For the tenure of this plan the EMZ will remain three counties. Through the tenure of this plan there will be no additional reintroductions or introductions into new areas. Clarification of elk in code will provide opportunity to create an elk tag. Current objectives address evaluation methods for local conflict resolution including evaluation of the current kill permit code. Current objectives address institution of a harvest regime when the population is stable. Current objectives address minimizing elk-vehicle collisions.
Virginia Beach	Support for the plan as written	All	No changes to plan required.
Tazewell	Concerns about EMP advertisement, concerns regarding elk related agriculture conflicts, concerns regarding elkvehicle collisions, opposed to elk in Virginia	Introduction; Ptct 1-obj 2; Ptct 1-obj 3; Cnsv 1	Notice and information regarding the comment period were provided on every form of public and DGIF media accessible. Current objectives address damage to agricultural property and potential mitigation strategies. Current objectives address minimizing elk-vehicle collisions. Elk are a native part of VA ecosystem and will be supported at a viable level into the future.
NC- Macon	Support for expanded elk protection, support for separation of deer and elk tag, support for long-term management, question if elk are currently at a sustainable level, concerns about habitat restoration abilities, concerns regarding how CCC will be identified and balanced, desire to have land purchased within the EMZ, clarification of (Cnsv 3-obj 3,d,i) regarding out of state opportunities,	OGP 2; Cnsv 2- obj 2; Cnsv 1; Goals intro; Cnsv 1-obj 1; Cnsv 2- obj 2; Cnsv 1,2,3; Csnv 3-obj 3	For the tenure of this plan the EMZ will remain three counties. Clarification of elk in code will provide opportunity to create an elk tag. Elk are a native part of VA ecosystem and will be supported at a viable level into the future. An elk population at MVP does not necessarily correlate to a sustainable population for harvest. Current objectives address evaluating habitat availability on both public and private lands to ensure a healthy elk herd within the EMZ. Clarification of elk in code will provide the opportunity to create an elk tag. Acquisition of property for elk management is a top priority as included in 4 goals, 7 objectives and 10 strategies. Correction made to address possibilities for out-of-state residents.
Wise	Continue to harvest elk on a deer tag, CWD concerns for cattle and related disease concerns, does not want Wise in the EMZ	Cnsv 3-obj 4; Ptct 1-obj 1; OGP 2	Current objectives address evaluating harvest strategies when sustainable. The most recent science suggests that CWD is not transmissible to cattle. Current objectives address strategies to mitigate potential disease risks associated with elk. For the tenure of this plan the EMZ will remain three counties.

Buchanan Buchanan	Support for elk in Virginia, support for increased tourism in SWVA  Operational hunting suggestions	Cnsv 1; Cnsv 3- obj 2 Cnsv 3-obj 4	Elk are a native part of VA ecosystem and will be supported at a viable level into the future. Current objectives address increasing participation in elk related activities and visitation to the EMZ.  Current objectives address a harvest regime when sustainable.
MT- Missoula	Support for N.A. Model of Conservation efforts use of sound science, support for habitat assessment for MVP, support for increase access and opportunities, support for long-term management at CCC, support for expansion of elk protections, support for property acquisition for elk management, support continued cooperation with other states, support continued monitoring for elk related diseases, support for elk hunting	OGP 1; Cnsv 1- obj 1; Cnsv 3-obj 2; Cnsv 2; OGP 2; Cnsv 1,2,3; Cnsv 3-obj 1; Ptct 1- obj 1; Csnv 3-obj 4	Elk will be managed in accordance with the best known practices available including adherence to the N.A. Model. Current objectives address evaluating habitat availability on both public and private lands to ensure a healthy elk herd within the EMZ. Current objectives address increasing participation in elk related activities and visitation to the EMZ. Current objectives address connecting people to the outdoors through elk. Current objectives address evaluating and balancing CCC on a regular basis. For the tenure of this plan the EMZ will remain three counties. Acquisition of property for elk management is a top priority as included in 4 goals, 7 objectives and 10 strategies. Current objectives address collaboration with other agencies and entities for the benefit of the elk population. Current objectives address minimizing the risks associated with elk related diseases. Current objectives address evaluating elk harvest strategies and opportunities when the herd is stable.
Botetourt & Washington	Concerns about disease risks associated with elk, desire to maintain a designated EMZ, support for a healthy herd and no more restorations, support for habitat investigations especially as it relates to public vs private lands, support for no DGIF management outside the EMZ, support for community sponsored solutions to potential elk damages, does not want property acquired for elk recreation, continue elk hunting on a deer tag, opposes elk restoration to Virginia, concerns regarding funding for agency support in mitigating elk conflicts	Ptct 1-obj 1; OGP 2; Cnsv 1; OGP 3; Cnsv 1- obj 1; Ptct 1-obj 2; Cnsv 3-obj 4;Cnsv 2-obj 3	Current objectives address minimizing the risks associated with elk related diseases. Through the tenure of this plan the EMZ will remain three counties. Elk are a native part of VA ecosystem and will be supported at a viable level into the future. Through the tenure of this plan there will be no additional reintroductions. Current objectives address evaluating habitat availability on both public and private lands to ensure a healthy elk herd within the EMZ. Current objectives address damage to agricultural property and potential mitigation strategies. Current objectives address evaluating elk harvest strategies and opportunities when the herd is stable. Current objectives recognize the need for hunter recruitment for both successful management of the elk, but also as part of additional revenue for supporting a successful elk project.
Chesterfield	Desire to have updates on the elk plan, desire to expand protection for elk	Cnct 1-obj 1; OGP 2	Current objectives address creating and annually updating a report on the elk program and providing public access to this information. For the tenure of this plan the EMZ will remain three counties.
Greene	Support for elk in Virginia, support for tourism, support for elk as a connection to the outdoors, support for fair chase hunting, desire for expansion of elk protection	Cnsv 1; Cnsv 3- obj 2; Cnct 1; Cnsv 3-obj 5; OGP 2	Elk are a native part of VA ecosystem and will be supported at a viable level into the future. Current objectives address increasing participation in elk related activities and visitation to the EMZ. Current objectives address connecting people to the outdoors through elk. Current objectives address promoting fair chase sports. For the tenure of this plan the EMZ will remain three counties.
Fauquier	Desire to hunt elk in Virginia	Cnsv 3-obj 4	Current objectives address evaluating harvest strategies when sustainable.
Pulaski	Support for elk in Virginia	Cnsv 1	Elk are a native part of VA ecosystem and will be supported at a viable level into the future.

Caroline	Support for elk harvest on a deer tag, concerns about elk damage to agriculture	Cnsv 3-obj 4; Ptct 1-obj 2	Current objectives address evaluating harvest strategies when sustainable, and using hunters to ameliorate wildlife damages to agriculture. Current objectives address damage to agricultural property and potential mitigation strategies.
Roanoke City	Support for elk hunting, operational hunting suggestions, concerns about diseases, expansion of elk protection	Cnsv 3-obj 4; Ptct 1-obj 1; OGP 2	Current objectives address evaluating harvest strategies when sustainable. Current objectives address strategies to mitigate potential disease risks associated with elk. For the tenure of this plan the EMZ will remain three counties.
Fairfax County	Support elk in Virginia, desire for long-term management, desire for federal cooperation, expansion of elk protection	Cnsv 1; Cnsv 3- obj 1; OGP 2	Elk are a native part of VA ecosystem and will be supported at a viable level into the future. Current objectives address collaboration with other agencies and entities for the benefit of the elk population. For the tenure of this plan the EMZ will remain three counties.
Louisa	The new style under the new mission statement requires additional clarity, desire for self-sustaining elk population, support for elk hunting and viewing, operational hunting suggestions, desire to have operational components especially habitat related included in the plan, desire for partnership development that lead to habitat creation and improvement, desire for public land acquisition or improved access, desire for creation of refuge habitat, P. 21: Revise graph to indicate humans in Virginia before Europeans, P. 99 also on page 85 clarify sharpshooting	All; Cnsv 1; Cnsv 3; Introduction; Cnsv 1-obj 1; Cnsv 3-obj 1; Cnsv 1,2,3; individual statement/ideas.	Current objectives address reaching a minimum viable population within Virginia. Current objectives address elk related viewing and photography. Current objectives address evaluating harvest strategies when sustainable. Currently the plan is not, and never was intended to be operational or contain operational components. Current objectives address evaluating and improving habitat for elk within the EMZ. Current objectives address cooperative partnerships for the benefit of elk. Access for elk management is a top priority as included in 4 goals, 7 objectives and 10 strategies. Current factors that affect elk population growth are not well understood, including habitat requirements within Virginia. Current objectives address evaluating and quantifying these factors which may include current sanctuary areas. Graph revised to include a more appropriate estimate of Native American populations. Sharpshooting defined for clarity (pg 85).
Washington	Should give Wise and Dickenson the option to not be in the EMZ, elk cause concern the agricultural community	OGP 2; Ptct 1- obj 2	For the tenure of this plan the EMZ will remain three counties. Current objectives address damage to agricultural property and potential mitigation strategies.
Prince William	Expansion of elk protection, separation of deer and elk tag	OGP 2; Cnsv 2- obj 2	For the tenure of this plan the EMZ will remain three counties. Clarification of elk in code will provide opportunity to create an elk tag.
Roanoke City	Support for elk in Virginia, desire to hunt in VA, expansion of elk protections	Cnsv 1; Cnsv 3- obj 4; OGP 2	Elk are a native part of VA ecosystem and will be supported at a viable level. Current objectives address institution of a harvest regime when sustainable. For the tenure of this plan the EMZ will be three counties.
Wise	Desire for increased elk population, desire to achieve CCC, expansion of elk protection, separation of deer and elk tag	Cnsv 1-obj 1; Cnsv 2; OGP 2; Cnsv 2	Current objectives address evaluating viable population size and achieving that at a minimum. Current objectives address evaluating and balancing CCC for elk. For the tenure of this plan the EMZ will be three counties. Current objectives address evaluating and balancing CCC for elk. Clarification of elk in code will provide opportunity to create an elk tag.
Bland	desire for increased elk habitat, expand elk protections, balancing CCC, desire for improved access to the elk resource	Cnsv 1-obj 1; OGP 2; Cnsv 2; Cnsv 3-obj 1	Current objectives address evaluating elk habitat requirements. For the tenure of this plan the EMZ will be three counties. Current objectives address evaluating and balancing CCC for elk. Current objectives address increasing access to the elk for all types of activities.

Richmond City	Support for the guiding principles as written, concerns about agricultural damages, concerns regarding elk related diseases, desire to have continued elk harvest on a deer tag, desire for enhanced outreach and education regarding elk through cooperation	OGP-All, Ptct 1- obj 2; Ptct 1-obj 1; Cnct 1	Current objectives address elk related damages and how best to address those. Current objectives address mitigation of elk related disease risks. Current objectives address hunter recruitment and management to ensure population control and reduce conflicts. Current objectives address cooperation with multiple entities to provide factual information to all who are interested.
Fairfax County	Support for Goals and strategies, desire to have public access to elk, concerns regarding equitable distribution of hunting opportunities	All; Cnsv 1, 2, 3; Cnsv 3-obj 3	Access for elk management is a top priority as included in 4 goals, 7 objectives and 10 strategies. Current objectives address creating and maintaining equitability for hunting opportunities.
Covington	desire for increased elk habitat	Cnsv 1-obj 1	Current objectives address creating the quality and quantity of habitat needed for a stable elk population.
Covington	Support for elk in Virginia, wants more emphasis placed on hunting, support for healthy native and sustainable herd	Cnsv 1; Cnsv 3; Cnsv 1-obj 2	Elk are a native part of VA ecosystem and will be supported at a viable level. Current objectives address promoting and recruiting hunters when a sustainable regime can be implemented. Current Goals address maintaining a healthy and viable elk herd.
Wise	Support for elk in Virginia	Cnsv 1	Elk are a native part of VA ecosystem and will be supported at a viable level.
Orange	Desire for democracy in hunting when available, operational hunting suggestions, suggestions for hunter education,	Cnsv 3-obj 3; Cnsv 3-obj 4; Cnsv 3-obj 5	Current objectives address evaluation of equitability in hunting opportunities. Current objectives address evaluating harvest strategies when sustainable. Current objectives address evaluating and updating the hunter education programing.
Wise	Rather have native elk on Mt. Rogers than non-native ponies, support for elk tourism, support for elk hunting	OGP 2; Cnsv 3- obj 2; Cnsv 3-obj 4	For the tenure of this plan the EMZ will remain 3 counties. Current objectives address increasing participation in elk related activities and visitation to the EMZ. Current objectives address evaluating harvest strategies when sustainable.
Giles	Do not want elk in Virginia, does not think Virginia has elk habitat, believe it is a waste of money to buy elk, concerned about elk damage to private landowners, concerned about damages to agriculture	Cnsv 1; Cnsv 1- obj 1; History; Ptct 1-obj 2	Elk are a native part of VA ecosystem and will be supported at a viable level within a three county region to ensure management is successful on a small scale. Current objectives address evaluating elk habitat requirements. Elk restored to Virginia were not purchased from Kentucky. Current objectives address risks to landowners and agriculture with strategies regarding how to address them.
Pittsylvania	Continue elk harvest on deer tag, no more elk reintroductions	Cnsv 3-obj 4; Ptct 1-obj 2; OGP 3	Current objectives address evaluating harvest strategies when sustainable, and using hunters to ameliorate wildlife damages to agriculture. For the tenure of this plan no more elk introductions are planned.
Pittsylvania	No more elk reintroductions, support for elk harvest on deer tag	OGP 3; Cnsv 3- obj 4; Ptct 1-obj 2	For the tenure of this plan no more elk introductions are planned. Current objectives address evaluating harvest strategies when sustainable, and using hunters to ameliorate wildlife damages to agriculture.
Dinwiddie	Support for three county restoration zone as dictated, support for elk harvest on deer tag	OGP 2; Cnsv 3- obj 4; Ptct 1-obj 2	For the tenure of this plan the EMZ will remain 3 counties. Current objectives address evaluating harvest strategies when sustainable, and using hunters to ameliorate wildlife damages to agriculture.
Bland	Concern regarding hunter participation for management, Concerns about damage to fencing and crops from elk	Cnsv 3-obj 2; Ptct 1-obj 2	Current objectives address increasing hunter participation and satisfaction. Current objectives address damage to property and mitigation strategies.

Augusta	Concerns regarding long-term success of populations, concerns about elk protections, separation of deer and elk tag,	Cnsv 1; Cnsv 1- obj 2; Cnsv 2-obj 2	Current objectives address ensuring a minimum viable population within Virginia. Current objectives address evaluating, mitigating and enforcing wildlife laws and regulations. Clarification of elk in code will provide the opportunity to create an elk tag.
Montgomery	Concerns regarding elk-vehicle collisions, Concerns about agricultural damages, Concerns regarding kill permits	Ptct 1-obj 3; Ptct 1-obj 2;	Current objectives address minimizing elk-vehicle collisions. Current objectives address elk related damages and evaluating how best to address those including the use of kill permits.
Lee	Opposition to elk in Virginia	Cnsv 1	Elk are a native part of VA ecosystem and will be supported at a viable level.
Lee	Concerns about an elk transmissible disease, opposition to elk reintroduction in Virginia	Ptct 1-obj 1; OGP 3; Cnsv 1	Current objectives address minimizing the risks associated with elk related diseases. Through the tenure of this plan there will be no additional reintroductions. Elk are a native part of VA ecosystem and will be supported at a viable level.
Henrico	Support for elk as a native species, expand elk protection, support for elk hunting	Cnsv 1; OGP 2; Cnsv 3-obj 4	Elk are a native part of VA ecosystem and will be supported at a viable level. For the tenure of this plan the elk management zone will remain three counties. Current objectives address a harvest regime when sustainable.
Fairfax County	support for elk in Virginia, support for elk hunting, support for elk tourism, expand elk protection, support for elk hunting	Cnsv 1; Cnsv 3- obj 2; OGP 2; Cnsv 3-obj 4	Elk are a native part of VA ecosystem and will be supported at a viable level. Current objectives address increasing participation in elk related activities and visitation to the EMZ. For the tenure of this plan the elk management zone will remain three counties. Current objectives address a harvest regime when sustainable.
Scott	Operational hunting suggestions	Cnsv 3-obj 4	Current objectives address a harvest regime when sustainable.
Tazewell	support for elk in Virginia, expand elk protection, support for elk hunting	Cnsv 1; OGP 2; Cnsv 3-obj 4	Elk are a native part of VA ecosystem and will be supported at a viable level. For the tenure of this plan the elk management zone will remain three counties. Current objectives address a harvest regime when sustainable.
Wythe	Support for elk in Virginia, support for elk hunting	Cnsv 1; Cnsv 3- obj 4	Elk are a native part of VA ecosystem and will be supported at a viable level. Current objectives address a harvest regime when sustainable.
Chesapeake	Support for elk in Virginia, encouragement for interstate cooperation	Cnsv 1; Cnsv 3- obj 1	Elk are a native part of VA ecosystem and will be supported at a viable level. Current objectives address collaboration with other agencies and entities for the benefit of the elk population.
Wythe	Operational hunting suggestions	Cnsv 3-obj 4	Current objectives address a harvest regime when sustainable.
Bland	Expand elk protection	OGP 2	For the tenure of this plan the EMZ will remain three counties.
Buchanan	Separation of deer and elk tag, expansion of elk protection	Cnsv 2-obj 2; OGP 2	Clarification of elk in code will provide opportunity to create an elk tag. For the tenure of this plan the EMZ will remain three counties.
Smyth	Expansion of elk protection, operational hunting suggestions	OGP 2; Cnsv 3- obj 4	For the tenure of this plan the EMZ will remain three counties. Current objectives address institution of a harvest regime when sustainable.
Bedford County	Support for elk in Virginia	Cnsv 1	Elk are a native part of VA ecosystem and will be supported at a viable level.
Grayson	Concerns regarding genetic health	Cnsv 1-obj 1	Current objectives address evaluating a healthy herd including population genetics.
Smyth	Separate deer and elk tag, support for elk hunting when suitable with common sense approach	Cnsv 2-obj 2; Cnsv 3-obj 4; OGP 1	Clarification of elk in code will provide opportunity to create an elk tag. Current objectives address institution of a harvest regime when sustainable. Elk will be managed in accordance with the best known practices available.
Roanoke City	Support for elk in Virginia, support for elk hunting	Cnsv 1; Cnsv 3- obj 4	Elk are a native part of VA ecosystem and will be supported at a viable level. Current objectives address institution of a harvest regime when sustainable.

Greene	Support for elk as a native species, concerns regarding harming wildlife, concerns regarding hunter safety, support for elk viewing	Cnsv 1; Cnsv 1- obj 2; Ptct 1-obj 4;Cnsv 3-obj 2	Elk are a native part of VA ecosystem and will be supported at a viable level. Current objectives address potential ways to reduce illegal harvest. Current objectives address promoting human safety around elk. Current objectives address elk related viewing and photography.
Dickenson	Support for elk in Virginia	Cnsv 1	Elk are a native part of VA ecosystem and will be supported at a viable level.
Warren	Expand elk protection	OGP 2	For the tenure of this plan the EMZ will remain three counties.
Gloucester	Requests for specific operational information to be included in Goals, expansion of elk protection, operational hunting suggestions, suggestions for agricultural damages	OGP 1; OGP 2; Cnsv 3-obj 4; Ptct 1-obj 2	Elk will be managed in accordance with the best known practices available but this is not an operational plan and was not intended to be one. For the tenure of this plan the EMZ will remain three counties. Current objectives address institution of a harvest regime when sustainable. Current objectives address elk related damages and evaluating how best to address those.
Rockingham	Separation of elk and deer tags	Cnsv 2- obj 2	Clarification of elk in code will provide opportunity to create an elk tag.
Bedford County	Support for elk as a native species, support for elk hunting, support for elk viewing	Cnsv 1; Cnsv 3- obj 4; Cnsv 3-obj 2	Elk are a native part of VA ecosystem and will be supported at a viable level. Current objectives address a harvest regime when sustainable. Current objectives address elk related viewing and photography.
Martinsville	Operational harvest suggestions, support for elk as a native species, concerns regarding relationship with other species	Cnsv 3-obj 4; Cnsv 1; Cnsv 2- obj 1	Current objectives address institution of a harvest regime when sustainable. Elk are a native part of VA ecosystem and will be supported at a viable level. Current objectives address elk related ecosystem impacts including on other species.
York	Support for elk in Virginia, support for elk hunting, operational hunting suggestions	Cnsv 1; Cnsv 3- obj 4	Elk are a native part of VA ecosystem and will be supported at a viable level. Current objectives address a harvest regime when sustainable.
Smyth	Separation of deer and elk tag, operational hunting suggestions, expansion of elk protection	Cnsv 2-obj 2; Cnsv 3-obj 4; OGP 2	Clarification of elk in code will provide opportunity to create an elk tag. Current objectives address a harvest regime when sustainable. For the tenure of this plan the EMZ will remain three counties.
Buchanan	Opposition to elk in Virginia, concerns about damage to private property, concerns about elk-vehicle strikes	OGP 2; Ptct 1- obj 2; Ptct 1-obj 3	Elk are a native part of VA ecosystem and will be supported at a viable level within a three county region to ensure management is successful on a small scale. Current objectives address minimizing elk-vehicle collisions and property damages.
Floyd	Support for elk in VA.	Cnsv 1	Elk are a native part of VA ecosystem and will be supported at a viable level.
WV- Summers	Comments unrelated to the plan.	NA	No changes to plan required.
Rockingham	Support for elk in VA.	Cnsv 1	Elk are a native part of VA ecosystem and will be supported at a viable level.
Virginia Beach	Comments unrelated to the plan.	NA	No changes to plan required.
Chesterfield	Continue use of deer tags, private property should have management control	OGP 2; Ptct 1- obj 2	Elk are a native part of VA ecosystem and will be supported at a viable level within a three county region to ensure management is successful on a small scale. Current objectives address private property as a focus for mitigation of elk related issues.
Washington	Suggest working with landowners for hunting access, operational hunting suggestions	Cnsv 3-obj 1; Cnsv 3-obj 4;	Current objectives address collaboration with other agencies and entities (including private land owners) for the benefit of the elk population and increased access. Current objectives address a harvest regime when sustainable.
Campbell	Support for elk photography	Cnsv 3-obj 2	Current objectives address elk related viewing and photography.

Norfolk	Expansion of elk protection, separation of deer and elk tag	OGP 2; Cnsv 2- obj 2	For the tenure of this plan the EMZ will remain three counties. Clarification of elk in code will provide opportunity to create an elk tag.
Hanover	Form cooperation between regional states, support for creating elk habitat, support for elk in Virginia, support for elk hunting	Cnsv 3-obj 1; Cnsv 1-obj 2; Cnsv 1; Cnsv 3- obj 4	Current objectives address collaboration with other agencies and entities for the benefit of the elk population. Current objectives address evaluating and creating elk habitat. Elk are a native part of VA ecosystem and will be supported at a viable level. Current objectives address a harvest regime when sustainable.
Grayson	Support for elk in VA. Operational hunting suggestions	Cnsv 1; Cnsv 3- obj 4	Elk are a native part of VA ecosystem and will be supported at a viable level. Current objectives address a harvest regime when sustainable.
Radford	Support for continued restoration	OGP 3	During the tenure of this plan, no more elk reintroductions are planned.
Middlesex	Support for elk in VA.	Cnsv 1	Elk are a native part of VA ecosystem and will be supported at a viable level.
Grayson	Do not want elk in area, concerns about damage to private property and agriculture, concerns about disease, concerns about population control, concerns about personal safety and human safety, disagree with elk in Virginia	OGP 2; Ptct 1- obj 2; Ptct 1-obj 1; Cnsv 3-obj 3; Ptct 1-obj 4; Cnsv 1	For the tenure of this plan the EMZ will remain three counties. Current objectives address elk related damages and how best to address them. Current objectives address mitigation of elk related disease risks. Current objectives address hunter recruitment to ensure population control. Current objectives address promoting human safety around elk. Elk are a native part of VA ecosystem and will be supported at a viable level.
Mecklenburg	Support for elk in Virginia, operational hunting comments, desire for increased poaching fines	Cnsv 1; Cnsv 3- obj 4; Cnsv 1-obj 2	Elk are a native part of VA ecosystem and will be supported at a viable level. Current objectives address a harvest regime when sustainable. Current objectives address evaluating, mitigating and enforcing wildlife laws and regulations. Virginia currently has among the highest fines for elk poaching.
Tazewell	expansion of elk protections, operational hunting suggestions, continued introductions eastward	OGP 2; Cnsv 3- obj 4; OGP 3	For the tenure of this plan the EMZ will remain three counties. Current objectives address a harvest regime when sustainable. There will be no additional introductions during the tenure of this plan.
Caroline	Comments unrelated to the plan.	NA	No changes to plan required.
Fairfax County	Support for the plan as written	All	No changes to plan required.
Bland	Concerns about disease transmission	Ptct 1-obj 1	Current objectives address disease transmission.
Lee	Support for elk in Virginia, emphasis on public education	Cnsv 1; Cnct 1	Elk are a native part of VA ecosystem and will be supported at a viable level. Current objectives address increasing public awareness and knowledge about elk.
Dickenson	Support elk In Virginia, desire for increased tourism	Cnsv 1; Cnsv 3- obj 2	Elk are a native part of VA ecosystem and will be supported at a viable level. Current objectives address increasing participation in elk related activities and visitation to the EMZ.
Fairfax City	Comments unrelated to the plan.	NA	No changes to plan required.
Tazewell	Comments unrelated to the plan.	NA	No changes to plan required.
Franklin County	Support for elk in Virginia	Cnsv 1	Elk are a native part of VA ecosystem and will be supported at a viable level.
Nottoway	Elk restoration of native range, operational hunting suggestions, support for increased tourism, concerns regarding benefits to those inside the EMZ	OGP 2; Cnsv 3obj- 4; Cnsv 3- obj 2	For the tenure of this plan the EMZ will remain three counties. Current objectives address a harvest regime when sustainable. Current objectives will guide evaluation of balancing the benefits associated with elk
Radford	Expansion of elk protection	OGP 2	For the tenure of this plan the EMZ will remain three counties.

Hampton	Support for elk in Virginia, desire for increased active education regarding elk	Cnsv 1; Cnct 1	Elk are a native part of VA ecosystem and will be supported at a viable level within a three county region to ensure management is successful on a small scale. Current objectives address increasing public awareness and knowledge about elk in a variety of ways.
NC- Buncombe	Concerns regarding a balanced CCC, concerns about harvest outside the EMZ, Support for elk in Virginia	Cnsv 2; OGP 2; Cnsv 1	Current Goals and objectives address balanced needs of human and elk populations. For the tenure of this plan the EMZ will remain three counties. Elk are a native part of VA ecosystem and will be supported at a viable level within a three county region to ensure management is successful on a small scale.
Buchanan	Support for elk tourism, Increase public access	Cnsv 3-obj 2; Cnsv 3-obj 1	Current objectives address increasing participation in elk related activities and visitation to the EMZ. Current objectives address elk related tourism and access to the elk as a public resource.
Tazewell	Expansion of elk protection, separation of deer and elk tag	OGP 2; Cnsv 2- obj 2;	For the tenure of this plan the EMZ will remain three counties. Clarification of elk in code will provide opportunity to create an elk tag.
Giles	concerns about population control	Cnsv 3-obj 2	Current objectives address increasing hunter recruitment and satisfaction.
Floyd	Concerns about agricultural production, concerns about elkvehicle strikes, concerns about further introductions	Ptct 1-obj 2; ptct 1-obj 3; OGP 3	Current objectives address damage to agricultural property and potential mitigation strategies. Current objectives address minimizing elk-vehicle collisions. During the tenure of this plan no additional introductions are planned.
Fairfax County	Operational hunting suggestions, support for elk as a native species	Cnsv 3-obj 4; Cnsv 1	Elk are a native part of VA ecosystem and will be supported at a viable level. Current objectives address institution of a harvest regime when sustainable.
Russell	Support for expanded elk protection, support for delayed elk harvest, support for elk related tourism	OGP 2; Cnsv 3- obj 4; Cnsv 3-obj 2	For the tenure of this plan the EMZ will remain three counties. Current objectives address a harvest regime when sustainable. Current objectives address increasing participation in elk related activities and visitation to the EMZ.
Wythe	Support for the plan as written	All	No changes to plan required.
Fairfax County	Support for elk in Virginia, expansion of elk protection, support for elk hunting, desire to see less poaching	Cnsv 1; OGP 2; Cnsv 3-obj 4; Cnsv 1-obj 2	Elk are a native part of VA ecosystem and will be supported at a viable level. For the tenure of this plan the EMZ will remain three counties. Current objectives address institution of a harvest regime when sustainable. Current objectives address evaluating, mitigating and enforcing wildlife laws and regulations.
Amherst	Operational hunting suggestions	Cnsv 3-obj 4	Current objectives address a harvest regime when sustainable.
Henry	Operational hunting suggestions	Cnsv 3-obj 4	Current objectives address a harvest regime when sustainable.
Buchanan	Operational hunting suggestions	Cnsv 3-obj 4	Current objectives address a harvest regime when sustainable.
Virginia Beach	Support for elk in Virginia, expansion of elk protection, separation of deer and elk tag	Cnsv 1; OGP 2; Cnsv 2-obj 2	Elk are a native part of VA ecosystem and will be supported at a viable level. For the tenure of this plan the EMZ will remain three counties. Clarification of elk in code will provide opportunity to create an elk tag.
Washington	Operational hunting suggestions	Cnsv 3-obj 4	Current objectives address a harvest regime when sustainable.
Albemarle	Support for the plan as written	All	No changes to plan required.
Giles	Desire for an introduction into Giles, support for elk hunting, concerns about elk-vehicle collisions	Cnsv 1; Cnsv 3- obj 4; Ptct 1-obj 3	Elk are a native part of VA ecosystem and will be supported at a viable level. Current objectives address a harvest regime when sustainable. Current objectives address minimizing elk-vehicle collisions.
Bland	Support for elk in Virginia, support for elk hunting	Cnsv 1; Cnsv 3- obj 4	Elk are a native part of VA ecosystem and will be supported at a viable level. Current objectives address a harvest regime when sustainable.
Hanover	Concern for farmers, Concerns for other wildlife, concerns regarding habitat availability	Ptct 1; Cnsv 1, 2	Current Goals address agricultural related conflicts. Current Goals address ecological implications and habitat management.

WV- Summers	Support for elk in Virginia	Cnsv 1	Elk are a native part of VA ecosystem and will be supported at a viable level.
Bland	Support for elk in Virginia, desire for increased education regarding elk, expansion of elk protection, support for elk harvest on a deer tag	Cnsv 1; Cnct 1; OGP 2; Cnsv 3- obj 4	Elk are a native part of VA ecosystem and will be supported at a viable level within a three county region to ensure management is successful on a small scale. Current objectives address increasing public awareness and knowledge about elk. Current objectives address a harvest regime when sustainable.
Wise	Question regarding Stakeholder involvement, Concerns about habitat changes leading to shifts in elk, Does not want to be within the EMZ, concerns regarding costs to private citizens, wants compensation for damages, wants DGIF to build fencing	OGP 4; Cnsv 1- obj 2; OGP 2; Ptct 1-obj 2	Stakeholders were from a multitude of stakes and will continue to be involved in future plans. Current objectives address evaluating habitat needs and availability within the EMZ. Three counties for the EMZ were strongly supported by the SAC, the TC and Virginia's public at large. Current objectives address potential options for addressing damage concerns.
Wise	Opposition to additional introductions, concerns about agricultural damages, concerns about property damage, concerns regarding elk-vehicle collisions, concerns regarding costs to private citizens, Concerns about disease transmission, questioning elk as native.	OGP 3; Ptct 2; Ptct 3; Ptct 2-obj 2; Cnsv 1	During the tenure of this plan no additional introductions are planned. Current objectives address damage to private property and agricultural conflicts. Current objectives address minimizing elk-vehicle collisions. Current objectives address potential options for addressing damage concerns. Current objectives address disease risks. Elk are a native part of VA ecosystem and will be supported at a viable level.
Tazewell	Expansion of elk protection, support for elk hunting, operational harvest suggestions, separation of deer and elk tag	OGP 2; Cnsv 3obj- 4; Cnsv 2- obj 2;	For the tenure of this plan the EMZ will remain three counties. Current objectives address a harvest regime when sustainable. Clarification of elk in code will provide opportunity to create an elk tag.
Fauquier	Desire for flexibility in the EMZ boundary, desire for increase property acquisition	OGP 2; Cnsv 1,2,3	For the tenure of this plan the EMZ will remain three counties. Acquisition of property for elk management is a top priority as included in 4 goals, 7 objectives and 10 strategies.
Charlottesville	Support for biological based management of elk, support for elk viewing	OGP 1; Cnsv 3- obj 2	Elk will be managed in accordance with the best known practices available. Current objectives address elk related viewing and photography.
Nelson	Support for elk in Virginia	Cnsv 1	Elk are a native part of VA ecosystem and will be supported at a viable level.
Charlottesville	Concerns about disease, Concerns about public education regarding elk	Ptct 1-obj 1;Cnct 1-obj 1	Current objectives address diseases. Current objectives address open communication and engaging the public
Rockbridge	Concerns regarding long-term management, Concerns regarding elk-vehicle collisions, concerns about declining hunter numbers, concerns about private property damage, concerns about ecological impacts.	Cnsv 1; OGP 2; Ptct 1-obj 2; Cnsv 2-obj 3; Ptct 1-obj 3; Cnsv 2-obj 1	Elk are a native part of VA ecosystem and will be supported at a viable level within a three county region to ensure management is successful on a small scale. Current objectives address damage to agricultural property and potential mitigation strategies. Current objectives address hunter recruitment to achieve management objectives. Current objectives address minimizing elk-vehicle collisions. Current objectives address ecological impacts.
Albemarle	Concerns regarding long-term management	Cnsv 1; OGP 2	Elk are a native part of VA ecosystem and will be supported at a viable level within a three county region to ensure management is successful on a small scale.
NC- Onslow	Support for elk in Virginia	Cnsv 1	Elk are a native part of VA ecosystem and will be supported at a viable level.
Roanoke City	Support for the plan as written, support for elk related tourism	All; Cnsv 3-obj 2	No changes to plan required. Current objectives address increasing participation in elk related activities and visitation to the EMZ.

			The are a partius part of VA account and will be supported at a
Charlottesville	Support for elk In Virginia, support for elk harvest	Cnsv 3-obj 4	Elk are a native part of VA ecosystem and will be supported at a viable level. Current objectives address a harvest regime when sustainable.
Dickenson	Oppose elk in Dickenson, Concerns about property damage	OGP 2; Ptct 1- obj 2	For the tenure of this plan the EMZ will remain three counties. Current objectives address damages to personal property.
Washington	Expansion of elk protection, separation of elk and deer tags, operational harvest suggestions, increase public access.	OGP 2; Cnsv 2- obj 2; Cnsv 3obj- 4; Cnsv 1,2,3	For the tenure of this plan the EMZ will remain three counties. Clarification of elk in code will provide opportunity to create an elk tag. Current objectives address a harvest regime when sustainable. Access for elk management is a top priority as included in 4 goals, 7 objectives and 10 strategies.
Grayson	Support for elk in Virginia, operational hunting comments.	Cnsv 1; Cnsv 3- obj 3	Elk are a native part of VA ecosystem and will be supported at a viable level. Current objectives address unique harvest opportunities.
Dickenson	Expansion of elk protection, operational hunting suggestions	OGP 2; Cnsv 3- obj 4	For the tenure of this plan the EMZ will remain three counties. Current objectives address institution of a harvest regime when sustainable.
Fredericksburg	Support for elk hunting, operational hunting suggestions	Cnsv 3-obj 4;	Current objectives address a harvest regime when sustainable.
Dickenson	Support for elk in Virginia	Cnsv 1	Elk are a native part of VA ecosystem and will be supported at a viable level.
Chesapeake	Support for elk as a native species, support for elk photography	Cnsv 1; Cnsv 3obj 2	Elk are a native part of VA ecosystem and will be supported at a viable level. Current objectives address elk related viewing and photography.
Shenandoah	Operational hunting suggestions, expansion of elk protection	Cnsv 3-obj 4; OGP 2	Current objectives address a harvest regime when sustainable. For the tenure of this plan the EMZ will remain three counties.
Chesterfield	Support for elk in Virginia, concerns about overharvest, desire for suitable habitat, desire for program updates	Cnsv 1; Cnsv 3- obj 4; Cnsv 1-obj 2; Ptct 1-obj 2	Elk are a native part of VA ecosystem and will be supported at a viable level. Current objectives address institution of a harvest regime when sustainable. Current objectives address evaluation of elk habitat. Current objectives address creation of informational updates on the elk program for public dissemination.
Washington	Expansion of elk protection, support for increased tourism, support for elk hunting	OGP 2; Cnsv 3- obj 2; Cnsv 3-obj 4	For the tenure of this plan the EMZ will remain three counties. Current objectives address increasing participation in elk related activities and visitation to the EMZ. Current objectives address a harvest regime when sustainable.
Spotsylvania	Expansion of elk range, support for a healthy herd	OGP 2; Cnsv 1	For the tenure of this plan the elk management zone will remain three counties. Elk are a native part of VA ecosystem and will be supported at a viable level.
Richmond City	Support for elk as a native species, desire to see restricted, ethical harvest	Cnsv 1; Cnsv 3- obj 3; Cnsv 3-obj 5	Elk are a native part of VA ecosystem and will be supported at a viable level. Current objectives address unique harvest opportunities. Current objectives address promoting fair chase sports.
MD- Harford	Support for elk viewing	Cnsv 3-obj 1,2	Current objectives address elk viewing and photographing
Goochland	Support for the plan as written	All	No changes to plan required.
Fluvanna	Support for elk hunting, operational harvest suggestions.	Cnsv 3-obj 4;	Current objectives address a harvest regime when sustainable.
Russell	Support for the plan as written	All	No changes to plan required.
Fredericksburg	Concerns about elk-vehicle collisions, concerns about property damage, concerns about elk-human interactions and safety, concerns about harvest limitations and management.	Ptct 1-obj 2; Ptct 1-obj 3; Ptct 1- obj 4; Cnsv 2-obj 2	Current objectives address damage to agricultural property and potential mitigation strategies. Current objectives address minimizing elk-vehicle collisions. Current objectives address human safety around elk. Current objectives address careful examination of CCC and management strategies to achieve that level.

Winchester	Support for elk hunting, expansion of elk protection, separation of deer and elk tags.	Cnsv 3-obj 4; OGP 2, Cnsv 2- obj 2	Current objectives address a harvest regime when sustainable. For the tenure of this plan the EMZ will remain three counties, clarification of elk in code will provide opportunity to create an elk tag.
Rockingham	Support for elk in Virgina, expansion of elk protection, desire for disabled hunting opportunities	Cnsv 1; OGP 2; Cnsv 3	For the tenure of this plan the elk management zone will remain three counties. Elk are a native part of VA ecosystem and will be supported at a viable level. Current objectives address diversity of hunting opportunities.
Goochland	Support elk in Virginia, concerns about proper management and vehicle collisions and crop damage, support for expanded elk protection	Cnsv 1; Ptct 1- obj 2; Ptct 1-obj 3; OGP 2	Elk are a native part of VA ecosystem and will be supported at a viable level. Current objectives address damage to agricultural property and potential mitigation strategies. Current objectives address minimizing elk-vehicle collisions. Elk are a native part of VA ecosystem and will be supported at a viable level.
Albemarle	support for elk in Virginia	Cnsv 1	Elk are a native part of VA ecosystem and will be supported at a viable level.
NJ- Ocean	Restoration of predators, do not hunt	Cnsv 1; Cnsv 2- GP	Current Goals address a healthy and viable elk herd. Hunting is the most effective population management strategies.
Chesapeake	Concerns regarding a balanced CCC	Cnsv 2	Current Goals and objectives address balanced needs of human and elk populations.
Rockbridge	Concerns about crop damage, does not want elk in Rockbridge, concerns about lack of hunters.	Ptct 1-obj 2; OGP 2; Cnsv 2- obj 3	Current objectives address damage to agricultural property and potential mitigation strategies. For the tenure of this plan the elk management zone will remain three counties. Current objectives address hunter recruitment to achieve management objectives.
Orange	Support for elk in Virginia, support for elk related tourism, operational hunting suggestions	Cnsv 1; Cnsv 3- obj 2; Cnsv 3-obj 4	Elk are a native part of VA ecosystem and will be supported at a viable level. Current objectives address increasing participation in elk related activities and visitation to the EMZ. Current objectives address institution of a harvest regime when sustainable.
Mecklenburg	Operational harvest suggestions	Cnsv 3-obj 4	current objectives address implementing a harvest regime when sustainable
Page	Operational harvest suggestions, concerns regarding illegal take	Cnsv 3-obj 4; Cnsv 1-obj 2	Current objectives address implementing a harvest regime when sustainable. Current objectives address evaluating, mitigating and enforcing wildlife laws and regulations.
Dickenson	Support for elk related tourism	Cnsv 3-obj 2	Current objectives address increasing participation in elk related activities and visitation to the EMZ.
Nelson	support for elk in Virginia	Cnsv 1	Elk are a native part of VA ecosystem and will be supported at a viable level.
Chesterfield	Support for elk as a native species, support for elk related tourism	Cnsv 1; Cnsv 3- obj 2	Elk are a native part of VA ecosystem and will be supported at a viable level. Current objectives address increasing participation in elk related activities and visitation to the EMZ.
Chesapeake	Support for elk hunting, expansion of elk protection, desire for equitability in hunting opportunities, operational harvest suggestions, suggestion for collaboration	Cnsv 3-obj 4; OGP 2; Cnsv 3- obj 3; Cnsv 3-obj 1	Current objectives address a harvest regime when sustainable. For the tenure of this plan the EMZ will remain three counties, clarification of elk in code will provide opportunity to create an elk tag. Current objectives address collaboration with other agencies and entities for the benefit of the elk population.
Hanover	Support for elk in Virginia, expansion of elk protection, support for a balanced ecosystem	Cnsv 1; OGP 2; Cnsv 2-obj 1	For the tenure of this plan the elk management zone will remain three counties. Elk are a native part of VA ecosystem and will be supported at a viable level. Current objectives address elk related ecosystem impacts including on other species.
Stafford	Support for elk as native species	Cnsv 1	Elk are a native part of VA ecosystem and will be supported at a viable level.
Gloucester	support for elk in Virginia	Cnsv 1	Elk are a native part of VA ecosystem and will be supported at a viable level.
Fairfax County	Support for elk hunting, operational harvest suggestions	Cnsv 3-obj 4	Current objectives address institution of a harvest regime when sustainable.

Rockingham	Concerns about long-term management of elk	Cnsv 1; OGP 2	Elk are a native part of VA ecosystem and will be supported at a viable level within a three county region to ensure management is successful on a small scale.
Augusta	Operational harvest suggestions	Cnsv 3-obj 4	Current objectives address institution of a harvest regime when sustainable.
Surry	Separation of elk and deer tags, operational harvest suggestions, expansion of elk protection	Cnsv 2- obj 2; Cnsv 3-obj 4; OGP 2	Clarification of elk in code will provide opportunity to create an elk tag. For the tenure of this plan the EMZ will remain three counties. Current objectives address institution of a harvest regime when sustainable.
Buckingham	Expansion of elk protection, support for elk as a native species.	OGP 2; Cnsv 1	Elk are a native part of VA ecosystem and will be supported at a viable level. For the tenure of this plan the elk management zone will remain three counties.
Buchanan	Support for elk in Virginia, operational hunting comments.	Cnsv 1; Cnsv 3- obj 4	Elk are a native part of VA ecosystem and will be supported at a viable level. Current objectives address institution of a harvest regime when sustainable.
Amherst	support for scientific management of elk	OGP 1	Scientifically sound management is key to this plan.
Louisa	Support for elk in Virginia; support for elk hunting	Cnsv 1; Cnsv 3- obj 4	Elk are a native part of VA ecosystem and will be supported at a viable level. Current objectives address institution of a harvest regime when sustainable.
Madison	Support for elk in Virginia; support for elk hunting	Cnsv 1; Cnsv 3- obj 4	Elk are a native part of VA ecosystem and will be supported at a viable level. Current objectives address institution of a harvest regime when sustainable.
Louisa	Support for elk hunting; suggestion for management collaboration	Cnsv 3-obj 4; Cnsv 3-obj 1	Current objectives address institution of a harvest regime when sustainable. Current objectives address collaboration with other agencies and entities for the benefit of the elk population.
Rappahannock	Expansion of the EMZ, support for elk as a native species, support for elk hunting.	OGP 2; Cnsv 1; Cnsv 3-obj 4	Elk are a native part of VA ecosystem and will be supported at a viable level. For the tenure of this plan the elk management zone will remain three counties. Current objectives address institution of a harvest regime when sustainable.
Richmond City	Wants diagrams removed from introduction of goals, desire for a cliff-notes version of the plan, General support for the plan,	Goals Intoduction; All	Diagrams are a secondary means to convey a message to diversify the options constituents have to understand the plans message(s). The executive summary in the entire document provides a few page synopsis of the plans entirety.
Fluvanna	Comments unrelated to the plan.	NA	No changes to plan required.
Waynesboro	Support for elk, support for additional elk	Cnsv 1; OGP 3	Elk are a native part of VA ecosystem and will be supported at a viable level. During the tenure of this plan no additional introductions are planned.
Botetourt	support for elk in Virginia, support for Virginia based tourism, expansion of elk protection	Cnsv 1; Cnsv 3- obj 2; OGP2	Elk are a native part of VA ecosystem and will be supported at a viable level. Current objectives address increasing participation in elk related activities and visitation to the EMZ. For the tenure of this plan the elk management zone will remain three counties.
Prince William	General support for plan, support for elk photography	All; Cnsv 3-obj 2	Current objectives address elk viewing and photographing
Augusta	Questions the need for elk, concerns about agricultural damage, concerns about elk movement throughout state, concerns about vehicle collisions.	Cnsv 1; Ptct 1- obj 2; OGP 2;Ptct 1-obj 3	Elk were a native part of VA ecosystem and will be found here due to surrounding state activities. Current objectives address damage to agricultural property and potential mitigation strategies. For the tenure of this plan the elk management zone will remain 3 counties, Current objectives address minimizing elk-vehicle collisions.
Fairfax County	Support for elk in VA, support for delayed elk hunting.	Cnsv 1; Cnsv 3- obj 4	Elk are a native part of VA ecosystem and will be supported at a viable level. Current objectives address institution of a harvest regime when sustainable.

Staunton	Lack of detail regarding reintroductions and size of EMZ. Desire to have additional restorations on public lands in other areas.	OGP 2; OGP 3	For the tenure of this plan the EMZ will remain three counties. The guidance provided for this statement comes from publicly engaged SAC that represented diverse stakeholders and desired a slow approach to elk management through the tenure of this plan. During the tenure of this plan no additional introductions are planned.
Suffolk	Questioning delay in harvest, separation of elk and deer tags	Cnsv 3-obj 4; Cnsv 2-obj 2	Harvest plan will be no later than 5 years and will be implemented when the herd is sustainably viable. Clarification of elk in code will provide opportunity to create an elk tag.
Dinwiddie	Expansion of elk protection, support for elk hunting.	OGP 2; Cnsv 3- obj 4	For the tenure of this plan the EMZ will remain three counties. Current objectives address institution of a harvest regime.
Cumberland	Support for elk hunting, increase public access.	Cnsv 3-obj 4; Cnsv 1,2,3	Elk are a native part of VA ecosystem and will be supported at a viable level. Acquisition of property for elk management is a top priority as included in 4 goals, 7 objectives and 10 strategies.
Charlottesville	Support for elk as native species	Cnsv 1	Elk are a native part of VA ecosystem and will be supported at a viable level.
Wythe	expand elk range to entire native area	OGP 2	For the tenure of this plan the EMZ will remain three counties.
Roanoke County	desire to view elk, restrict hunting, enforce poaching regulations, support for elk as a native species	Cnsv 3-obj 1; Cnsv 3-obj 4; Cnsv 1-obj 2; Cnsv 1;	Current objectives address increasing viewing opportunities. Current objectives address institution of a harvest regime when sustainable. Current objectives address evaluating, mitigating and enforcing wildlife laws and regulations. Elk are a native part of VA ecosystem and will be supported at a viable level.
Hanover	hunting is unethical tool, suggests contraception	Cnsv 2-GP	Hunting is the most effective population management strategy and provides recreational opportunities.
Loudoun	Desire for healthy elk, do not over hunt	Cnsv 1; Cnsv 3- obj 4	Current Goals address a healthy and viable elk herd. Current objectives address institution of a harvest regime when sustainable.
Virginia Beach	Active expansion of elk herd	OGP 2,OGP 3	For the tenure of this plan the EMZ will remain three counties. During the tenure of this plan no additional introductions are planned.
Albemarle	Comments support plan.	All	No changes to plan required.
Alleghany	support for elk hunting, concerns about crop damage and fences	Cnsv 3-obj 4; Ptct 1-obj 2	Current objectives address institution of a harvest regime when sustainable. Current objectives address protection of agricultural operations.
Charlottesville	Support for elk as native species, support for balancing CCC, use hunting as a last resort	Cnsv 1; Cnsv 2; Cnsv 2-GP	Elk are a native part of VA ecosystem and will be supported at a viable level. Current objectives address evaluating and striving for a balanced CCC. Hunting is the most effective population management strategies.
Montgomery	Support for elk hunting, do not allow public access to GIS habitat database, separate elk tag, increase public access, concerns regarding hunter access	Cnsv 3-obj 4; Cnsv 1; Cnsv 2- obj 2; Cnsv 3-obj 1	Current objectives address institution of a harvest regime when sustainable. Habitat data created for analysis will be used for internal investigations. Clarification of elk in code will provide opportunity to create an elk tag. Acquisition of property and increased access for elk management is a top priority as included in 4 goals, 7 objectives and 10 strategies. Current objectives address increasing access to elk for all.
Botetourt	support for elk in Virginia	Cnsv 1	Elk are a native part of VA ecosystem and will be supported at a viable level.
Surry	Support for elk as native species, support for increased biodiversity, support for hunting as a management tool	Cnsv 1; Cnsv 2; Cnsv 3-obj 4	Elk are a native part of VA ecosystem and will be supported at a viable level. Current objectives address a balanced and diverse ecosystem. Current objectives address institution of a harvest regime.
Greene	Support for a healthy elk herd, expansion of elk protection	Cnsv 1; OGP 2	The first Goal of the plan is to ensure a healthy herd in Virginia. For the tenure of this plan the EMZ will remain three counties.
Loudoun	Hunting is unethical tool, suggests contraception	Cnsv 2-GP	Hunting is the most effective population management strategy and current objectives address consideration of other options when hunting is not feasible.

Loudoun	Support for hunting as a management tool	cnsv 3-obj 4	Current objectives address institution of a harvest regime when sustainable.
Buchanan	Expansion of elk protection, operational hunting suggestions.	OGP 2; Cnsv 3- obj 4	For the tenure of this plan the EMZ will remain three counties. Elk harvest regulations will be defined by the technical committee.
Nelson	support for elk	Cnsv 1	Elk are a native part of VA ecosystem and will be supported at a viable level.
Spotsylvania	Support for elk as native species	Cnsv 1	Elk are a native part of VA ecosystem and will be supported at a viable level.
Washington	Questions elk restoration to private lands, restoration should be public	Cnsv 1,2,3	Acquisition of property for elk management is a top priority as included in 4 goals, 7 objectives and 10 strategies.
Bedford County	Question any restoration; Prevent expansion of current elk; Elk vehicle collision concerns.	Cnsv 1; OGP 2; Ptct 1-obj 3	Elk were a native part of VA ecosystem and will be found here due to surrounding state activities. Management strategies are available to keep the EMZ three counties for the tenure of this plan. Current objectives address minimizing Elk-vehicle collisions and will be tracked through the tenue of this plan.
Shenandoah	First desire is a healthy herd. Expansion of elk protection, operational harvest suggestions, separation of elk and deer tags.	Cnsv 1; OGP 2; Cnsv 3-obj 4; Cnsv 2-obj 2	The first Goal of the plan is to ensure a healthy herd in Virginia. For the tenure of this plan the EMZ will remain three counties. Elk harvest regulations will be defined by the technical committee. Clarification of elk in code will provide opportunity to create an elk tag.
Buchanan	Support for elk hunting, Increase recreation opportunities, add to hunter education class, additional introductions, and operational hunting suggestions.	Cnsv 3; Cnsv 3- obj 5; OGP 3; Cnsv 3-obj 4;	When possible and appropriate the agency will promote additional recreation associated with elk. As necessary, information will be addressed in the hunter education class. During the tenure of this plan no additional introductions are planned. Elk harvest regulations will be defined by the technical committee.
Wise	Support for elk related tourism, expansion of elk protection, operational harvest suggestions.	Cnsv 3-obj 2; OGP 2; Cnsv 3- obj 4	Current objectives address increasing participation in elk related activities and visitation to the EMZ. For the tenure of this plan the EMZ will remain three counties, Elk harvest regulations will be defined by the technical committee.
Buchanan	Expansion of elk protection.	OGP 2	For the tenure of this plan the EMZ will remain three counties,
Buchanan & Wise	Expansion of elk protection, separation of elk and deer tags, operational harvest suggestions.	OGP 2, Cnsv 2- obj 2; Cnsv 3-obj 4	For the tenure of this plan the EMZ will remain three counties, clarification of elk in code will provide opportunity to create an elk tag. Elk harvest regulations will be defined by the technical committee.

## APPENDIX F: RANKING GOAL OBJECTIVES

During the finalization of the Virginia Elk Management Plan 2019 – 2018 the Stakeholder Advisory Committee (SAC) members, and the Technical Committee (TC) members were asked to rank the 15 objectives within the plan independently. Ranked objectives help to provide guidance on the focus for limited staff time, resources, and funding that needs to be allocated over time. The average rank by each committee is listed (number of participants of each committee). A rank of 15 was the most important, a rank of 1 was considered the least important.

Objective statements	<b>SAC</b> (9)	TC (8)
Cnsv 1: Objective 1: During the tenure of the plan, determine what		
constitutes a minimum viable elk population and the requisite habitat needs		
of such a population.	9.1	13.9
Cnsv 1: Objective 2: By 2027, assure that a minimum viable elk		
population exists within the Elk Management Zone, unless an official		
response to a mitigating circumstance (e.g., disease outbreak) warrants		
reducing the population below the defined minimum threshold.	9.1	11.8
<u>Cnsv 2: Objective 1</u> : Throughout the tenure of this management plan,		
minimize negative impacts inflicted by elk on ecosystem functioning that		
adversely affect the maintenance of a biologically diverse and native	- 4	
ecosystem.	7.1	5.6
Cnsv 2: Objective 2: On a biennial basis, reexamine and, where		
necessary, adjust elk population management approaches to meet Cultural	0.0	7 -
Carrying Capacity (CCC).  Carrying Capacity 3. Throughout the topyer of this plan maintain or	9.0	7.5
<u>Cnsv 2: Objective 3</u> : Throughout the tenure of this plan, maintain or increase the number of hunters sufficient to accomplish stated elk		
population management objectives via retention, recruitment, or		
reactivation.	9.0	3.4
Cnsv 3: Objective 1: Throughout the tenure of this plan, strategically	J.0	J. <del>4</del>
increase access to the elk resource for participants in elk-related activities.	8.9	12.9
Cnsv 3: Objective 2: Throughout the tenure of this management plan, and	0.5	
where feasible, increase participation, as measured using metrics of		
participant visitation, in non-hunting recreational opportunities associated		
with elk within the Elk Management Zone and, when opportunities become		
available, for hunting.	7.1	8.1
Cnsv 3: Objective 3: Throughout the tenure of this plan, improve		
satisfaction of hunting and non-hunting-based elk recreationists.	9.6	5.6
Cnsv 3: Objective 4: By 2021, define and, where necessary, modify how		
recreational elk hunting will take place to meet hunter satisfaction and		
population goals throughout Virginia.	9.6	9.5
<u>Cnsv 3: Objective 5</u> : Throughout the tenure of this management plan,		
improve adoption and sustainability of recreational elk hunting behaviors		
that embody fair chase and ethical harvest.	10.1	7.8

<u>Cnct 1: Objective 1:</u> Throughout the tenure of this management plan,		
increase the public's knowledge about and understanding of elk		
management, elk life history and behavior, and their role in the ecosystem.	7.9	10.1
<b>Ptct 1: Objective 1:</b> Throughout the tenure of this plan, minimize as		
much as possible the risk of elk-related disease outbreaks that may threaten		
humans or domestic animals.	7.4	8.9
Ptct 1: Objective 2: Throughout the tenure of this management plan,		
ameliorate and/or mitigate elk damage to agricultural operations,		
residential properties, industries, and private landowners as measured by		
calls for assistance from, and damage response services provided to, the		
affected parties.	6.2	8.4
<u>Ptct 1: Objective 3</u> : Throughout the tenure of the management plan,		
minimize elk-vehicle collisions, as measured by aggregated police and		
insurance company incidence reports.	6.4	4.4
Ptct 1: Objective 4: Throughout the tenure of this management plan,		
minimize injuries associated with elk-related recreation, as reflected in a		
reduction of the number of physical encounters and injuries reported.	5.0	2.3

# VIRGINIA DEPARTMENT OF GAME AND INLAND FISHERIES



PRELIMINARY
REGULATION
RECOMMENDATIONS

WILDLIFE RESOURCES DIVISION

**March 2019** 

TABLE OF CONTENTS PAGE

<b>DEER</b> 4
4VAC15-90-10. Game: Deer: Open Season; Generally
4VAC15-90-70. Game: Deer: Archery Hunting
4VAC15-90-80. Game: Deer: Muzzleloading Gun Hunting
4VAC15-90-89. Game: Deer: Earn a buck (EAB)
4VAC15-90-90. Game: Deer: Bag Limit, Bonus Deer Permits and Special Antlerless Provision for Youth Hunters
4VAC15-90-91. Game: Deer: General firearms season either-sex deer hunting days24
4VAC15-40-285. Game: Deer: Unauthorized Feeding of Cervids
4VAC15-90-293. Game: Deer: Unauthorized Cervid Parts, Excretions, and Carcass Importation, Movement, Possession, and Use
<b>BEAR</b> 35
4VAC15-50-11. Game: Bear: Open Season; Generally
4VAC15-50-12. Game: Bear: Youth and Apprentice Hunter Bear Hunting Weekend
4VAC15-50-71. Game: Bear: Muzzleloading Gun Hunting
4VAC15-50-81. Game: Bear: Validating Tags and Checking Bear by Licensee or Permittee 45
4VAC15-50-91. Game: Bear: Checking Bear by Persons Exempt from License Requirements or Holding a License Authorization Number
4VAC15-50-110. Game: Bear: Use of Dogs in Hunting Bear
4VAC15-50-120. Game: Bear: Bear hound training season
TURKEY51
4VAC15-240-10. Game: Turkey: Fall Season; generally
4VAC15-240-20. Game: Turkey: Open Season; Certain Counties and Areas; Saturday Prior to the Last Monday in October and for 13 Days Following, and on Thanksgiving Day
4VAC15-240-31. Game: Turkey: Open Season; Certain Counties and Areas; the Saturday Prior to the Last Monday in October, and for 13 Days Following, on Thanksgiving Day, and on the Monday Closest to December 2 and for 12 Days Following
4VAC15-240-32 (NEW). Game: Turkey: Open Season; Certain Counties and Areas; 14 Days Immediately Before the Saturday Prior to the First Monday in November; on Thanksgiving Day and the Day Before; December 2 and for 12 Days Following, Both Dates Inclusive; and on the second Saturday in January and for 14 Days Following
4VAC15-240-51. Game:Turkey:Youth and Apprentice Hunter Fall Turkey Hunting Weekend 56
WATERFOWL 57
4VAC15-260-85 (NEW). Game: Waterfowl and Waterfowl Blinds. Non-riparian blinds adjacent to department-managed properties
4VAC15-260-60. Game: Waterfowl and Waterfowl Blinds: Blinds adjacent to Chickahominy Wildlife Management Area

4VAC15-260-70. Game: Waterfowl and Waterfowl Blinds: Blinds on Game Farm Marsh Wildlife Management Area.	
GENERAL	61
4VAC15-40-60. Game: In General: Hunting with Dogs or Possession of Weapons in Certain Locations during Closed Season.	62
4VAC15-40-270. Game: In General: Sale of Unclaimed Taxidermy Specimens by Licensed Taxidermists.	64
4VAC15-40-70. Game: In General: Open dog training season.	65
4VAC15-40-275. Game: In General: Sale of furbearer pelts, carcasses, and parts	66
4VAC15-40-276 (NEW). Game: In General: Sale of small game animals and parts	67
4VAC15-40-300 (NEW) Game: In General. Falsifying harvest information prohibited	68
DEFINITIONS and MISCELLANEOUS	69
4VAC15-20-130. Definitions and Miscellaneous: In General; Endangered and threatened species; adoption of federal list; additional species enumerated	
4 VAC15-20-240 (NEW). Definitions and Miscellaneous: In General: Use of drones for certain activities prohibited	75
4VAC15-30-50. Definitions and Miscellaneous: Importation, possession, sale, etc., of animals: Possession, transportation, and release of wildlife by authorized persons	76
ADDITIONAL	78
4VAC15-20-50. Definitions and Miscellaneous: In General: Definitions: "Wild Animal," "Native Animal," "Naturalized Animal," "Nonnative (Exotic) Animal," and "Domestic Animal."	.79
4VAC15-290-60. Game: Permits: Holding Wild Animals for Exhibition Purposes.	81
4VAC15-400-20. Watercraft: Accident and Casualty Reporting: Immediate Notification of Reportable Accident.	83

# **DEER**

# 4VAC15-90-10. Game: Deer: Open Season; Generally.

## **Summary:**

The recommendation will extend the firearms deer season on private lands in western Amherst, Bedford, and western Nelson counties from two to four weeks in length while maintaining a two week firearms deer season on National Forest lands in these three counties.

# **Recommended language of the amendment:**

## 4VAC15-90-10. Open Season; Generally.

A. It shall be lawful to hunt deer in the following localities, including the cities and towns therein, during the following seasons, all dates inclusive.

Locality	Season		
Accomack County	Saturday prior to the third Monday in November through the first Saturday in January		
Albemarle County	Saturday prior to the third Monday in November through the first Saturday in January		
Alleghany County	Saturday prior to the third Monday in November and for 14 consecutive days following		
Amelia County	Saturday prior to the third Monday in November through the first Saturday in January		
Amherst County (west of Business U.S. 29 from the James River to its intersection with U.S. 29 just south of the Town of Amherst continuing north on U.S. 29 to the Tye River, except on national forest lands)	Saturday prior to the third Monday in November and for 14-28 consecutive days following		
Amherst County (national forest	Saturday prior to the third Monday in November and for 14		
lands)	consecutive days following		
Amherst County (east of Business U.S. 29, as defined above)	Saturday prior to the third Monday in November through the first Saturday in January		
Appomattox County	Saturday prior to the third Monday in November through the first Saturday in January		
Arlington County	Saturday prior to the third Monday in November through the first Saturday in January		
Arlington County (antlerless deer only)	First Saturday in September through the Friday prior to the first Saturday in October and the Sunday following the first Saturday in January through the last Sunday in March		
Augusta County	Saturday prior to the third Monday in November and for 14 consecutive days following		
Bath County	Saturday prior to the third Monday in November and for 14 consecutive days following		
Bedford County (except on national forest lands)	Saturday prior to the third Monday in November and for 44-28 consecutive days following		
Bedford County (national forest lands)	Saturday prior to the third Monday in November and for 14 consecutive days following		
Bland County	Saturday prior to the third Monday in November and for 14 consecutive days following		

Botetourt County	Saturday prior to the third Monday in November and for 14 consecutive days following		
Brunswick County	Saturday prior to the third Monday in November through the first Saturday in January		
Buchanan County	Saturday prior to the third Monday in November and for 14 consecutive days following		
Buckingham County	Saturday prior to the third Monday in November through the first Saturday in January		
Campbell County	Saturday prior to the third Monday in November through the first Saturday in January		
Caroline County	Saturday prior to the third Monday in November through the first Saturday in January		
Carroll County	Saturday prior to the third Monday in November and for 14 consecutive days following		
Charles City County	Saturday prior to the third Monday in November through the first Saturday in January		
Charlotte County	Saturday prior to the third Monday in November through the first Saturday in January		
Chesapeake (City of)	October 1 through November 30		
Chesterfield County	Saturday prior to the third Monday in November through the first Saturday in January		
Clarke County	Saturday prior to the third Monday in November through the first Saturday in January		
Craig County	Saturday prior to the third Monday in November and for 14 consecutive days following		
Culpeper County (except Chester F. Phelps Wildlife Management Area)	Saturday prior to the third Monday in November through the first Saturday in January		
Culpeper County (Chester F. Phelps Wildlife Management Area)	Saturday prior to the third Monday in November and for 14 consecutive days following		
Cumberland County	Saturday prior to the third Monday in November through the first Saturday in January		
Dickenson County	Saturday prior to the third Monday in November and for 14 consecutive days following		
Dinwiddie County	Saturday prior to the third Monday in November through the first Saturday in January		
Essex County	Saturday prior to the third Monday in November through the first Saturday in January		
Fairfax County	Saturday prior to the third Monday in November through the first Saturday in January		
Fairfax County (antlerless deer only)	First Saturday in September through the Friday prior to the first Saturday in October and the Sunday following the first Saturday in January through the last Sunday in March		
Fauquier County (except Chester F. Phelps Wildlife Management Area)	Saturday prior to the third Monday in November through the first Saturday in January		
Fauquier County (Chester F. Phelps Wildlife Management Area)	Saturday prior to the third Monday in November and for 14 consecutive days following		

Floyd County	Saturday prior to the third Monday in November and for 28 consecutive days following		
Fluvanna County	Saturday prior to the third Monday in November through the first Saturday in January		
Franklin County	Saturday prior to the third Monday in November and for 28 consecutive days following		
Frederick County (non-national forest lands)	Saturday prior to the third Monday in November through the first Saturday in January		
Frederick County (national forest lands)	Saturday prior to the third Monday in November and for 14 consecutive days following		
Giles County	Saturday prior to the third Monday in November and for 14 consecutive days following		
Gloucester County	Saturday prior to the third Monday in November through the first Saturday in January		
Goochland County	Saturday prior to the third Monday in November through the first Saturday in January		
Grayson County	Saturday prior to the third Monday in November and for 14 consecutive days following		
Greene County	Saturday prior to the third Monday in November through the first Saturday in January		
Greensville County	Saturday prior to the third Monday in November through the first Saturday in January		
Halifax County	Saturday prior to the third Monday in November through the first Saturday in January		
Hanover County	Saturday prior to the third Monday in November through the first Saturday in January		
Henrico County	Saturday prior to the third Monday in November through the first Saturday in January		
Henry County	Saturday prior to the third Monday in November and for 28 consecutive days following		
Highland County	Saturday prior to the third Monday in November and for 14 consecutive days following		
Isle of Wight County	Saturday prior to the third Monday in November through the first Saturday in January		
James City County	Saturday prior to the third Monday in November through the first Saturday in January		
King and Queen County	Saturday prior to the third Monday in November through the first Saturday in January		
King George County	Saturday prior to the third Monday in November through the first Saturday in January		
King William County	Saturday prior to the third Monday in November through the first Saturday in January		
Lancaster County	Saturday prior to the third Monday in November through the first Saturday in January		
Lee County	Saturday prior to the third Monday in November and for 14 consecutive days following		
Loudoun County	Saturday prior to the third Monday in November through the first Saturday in January		
Loudoun County (antlerless deer only)	First Saturday in September through the Friday prior to the first Saturday in October and the Sunday following the first Saturday in January through the last Sunday in March		

Louisa County	Saturday prior to the third Monday in November through the first Saturday in January
Lunenburg County	Saturday prior to the third Monday in November through the first Saturday in January
Madison County	Saturday prior to the third Monday in November through the first Saturday in January
Mathews County	Saturday prior to the third Monday in November through the first Saturday in January
Mecklenburg County	Saturday prior to the third Monday in November through the first Saturday in January
Middlesex County	Saturday prior to the third Monday in November through the first Saturday in January
Montgomery County	Saturday prior to the third Monday in November and for 14 consecutive days following
Nelson County (west of Route 151, except on national forest lands)	Saturday prior to the third Monday in November and for 14-28 consecutive days following
Nelson County (national forest	Saturday prior to the third Monday in November and for 14
<u>lands</u> )	consecutive days following
Nelson County	Saturday prior to the third Monday in November through the first
(east of Route 151)	Saturday in January
New Kent County	Saturday prior to the third Monday in November through the first Saturday in January
Northampton County	Saturday in January  Saturday prior to the third Monday in November through the first Saturday in January
Northumberland County	Saturday prior to the third Monday in November through the first Saturday in January
Nottoway County	Saturday prior to the third Monday in November through the first Saturday in January
Orange County	Saturday prior to the third Monday in November through the first Saturday in January
Page County	Saturday prior to the third Monday in November and for 14 consecutive days following
Patrick County	Saturday prior to the third Monday in November and for 28 consecutive days following
Pittsylvania County	Saturday prior to the third Monday in November through the first Saturday in January
Powhatan County	Saturday prior to the third Monday in November through the first Saturday in January
Prince Edward County	Saturday prior to the third Monday in November through the first Saturday in January
Prince George County	Saturday prior to the third Monday in November through the first Saturday in January
Prince William County	Saturday prior to the third Monday in November through the first Saturday in January
Prince William County (antlerless deer only)	First Saturday in September through the Friday prior to the first Saturday in October and the Sunday following the first Saturday in January through the last Sunday in March
Pulaski County (except on New River Unit of the Radford Army	Saturday prior to the third Monday in November and for 14 consecutive days following

Ammunition Plant adjacent to the Town of Dublin)			
Pulaski County (New River Unit of the Radford Army Ammunition Plant adjacent to the Town of Dublin)	Saturday prior to the second Monday in November through the first Saturday in January		
Rappahannock County	Saturday prior to the third Monday in November through the first Saturday in January		
Richmond County	Saturday prior to the third Monday in November through the first Saturday in January		
Roanoke County	Saturday prior to the third Monday in November and for 14 consecutive days following		
Rockbridge County	Saturday prior to the third Monday in November and for 14 consecutive days following		
Rockingham County	Saturday prior to the third Monday in November and for 14 consecutive days following		
Russell County	Saturday prior to the third Monday in November and for 14 consecutive days following		
Scott County	Saturday prior to the third Monday in November and for 14 consecutive days following		
Shenandoah County	Saturday prior to the third Monday in November and for 14 consecutive days following		
Smyth County	Saturday prior to the third Monday in November and for 14 consecutive days following		
Southampton County	Saturday prior to the third Monday in November through the first Saturday in January		
Spotsylvania County	Saturday prior to the third Monday in November through the first Saturday in January		
Stafford County	Saturday prior to the third Monday in November through the first Saturday in January		
Suffolk (City of) (east of Dismal Swamp Line)	October 1 through November 30		
Suffolk (City of) (west of Dismal Swamp Line)	Saturday prior to the third Monday in November through the first Saturday in January		
Surry County	Saturday prior to the third Monday in November through the first Saturday in January		
Sussex County	Saturday prior to the third Monday in November through the first Saturday in January		
Tazewell County	Saturday prior to the third Monday in November and for 14 consecutive days following		
Virginia Beach (City of)	October 1 through November 30		
Warren County	Saturday prior to the third Monday in November and for 14 consecutive days following		
Washington County	Saturday prior to the third Monday in November and for 14 consecutive days following		
Westmoreland County	Saturday prior to the third Monday in November through the first Saturday in January		
Wise County	Saturday prior to the third Monday in November and for 14 consecutive days following		

Wythe County	Saturday prior to the third Monday in November and for 14 consecutive days following
York County	Saturday prior to the third Monday in November through the first Saturday in January

6 7

8

B. Except as provided in subsection A of this section, east of the Blue Ridge Mountains deer may be hunted from the Saturday prior to the third Monday in November through the first Saturday in January, both dates inclusive, within the incorporated limits of any city or town that allows deer hunting.

9 10 11

12

13

C. Except as provided in subsection A of this section, west of the Blue Ridge Mountains deer may be hunted from the Saturday prior to the third Monday in November and for 14 consecutive days following within the incorporated limits of any city or town that allows deer hunting.

#### **Rationale:**

Over the past decade or more, the Department has been contacted by numerous concerned citizens and all three county governments about extending the length of the firearms deer season in Amherst, Bedford, and Nelson counties. These three counties currently have the shortest deer firearms season east of the Blue Ridge Mountains. At the same time, Bedford County consistently has had the highest private land deer population index in Virginia. This extension has not been recommended in the past because of concerns related to an overlap it would create between the bear hound hunting season and the deer firearms season. However, few conflicts have occurred elsewhere in Virginia where bear hound hunting and deer firearms seasons overlap.

Deer-vehicle collisions are a major deer management issue in Bedford County. The county is consistently among the top 10 localities for deer collisions in Virginia according to police reports compiled by the Virginia Department of Motor Vehicles. In 2017, the Department was contacted by the Bedford County Sheriff's Department regarding deer vehicle collisions. In the 10-month period between February 15, 2016 and December 16, 2016, Bedford County deputies were involved in 31 deer vehicle collisions at a cost of more than \$55,000 to the county. During this time, deer management staff made a deer management presentation to the Bedford County Board of Supervisors. Staff indicated that efforts were being made to reduce the deer population and the Board of Supervisors voiced support for that effort.

Currently, the Department's deer management plan calls for deer population reductions in both Amherst and Bedford counties and stabilization in Nelson County. Only a small portion of Nelson County will be impacted by this recommendation; thus, the overall deer population in Nelson County is not expected to decrease with this regulation change. Nelson County is included for consistency.

#### 4VAC15-90-70. Game: Deer: Archery Hunting.

## **Summary:**

The recommendation will (i) provide full season either-sex deer hunting during the archery deer seasons on PALS (Public Access Lands) in Dickenson County and (ii) include common interest communities (e.g., property owners' associations) in the urban archery season.

## **Recommended language of amendment:**

#### 4VAC15-90-70. Archery Hunting.

A. It shall be lawful to hunt deer during the early special archery season with archery equipment or a slingbow from the first Saturday in October through the Friday prior to the third Monday in November, both dates inclusive.

B. In addition to the season provided in subsection A of this section, it shall be lawful to hunt deer during the late special archery season with archery equipment or a slingbow:

1. From the Sunday following the close of the general firearms season on deer through the first Saturday in January, both dates inclusive, in (i) all cities, towns, and counties west of the Blue Ridge Mountains (except Clarke County and on non-national forest lands in Frederick County); (ii) in the Counties (including the cities and towns within) of Amherst (west of Business U.S. 29 from the James River to its intersection with U.S. 29 just south of the Town of Amherst continuing north on U.S. 29 to the Tye River), Bedford, Franklin, Henry, Nelson (west of Route 151), and Patrick; (iii) on the Chester F. Phelps Wildlife Management Area; and (iv) on national forest lands in Frederick County.

2. From December 1 through the first Saturday in January, both dates inclusive, in the Cities of Chesapeake, Suffolk (east of the Dismal Swamp Line), and Virginia Beach.

C. Deer of either sex may be taken full season during the special archery seasons as provided in subsections A and B of this section (except on PALS (Public Access Lands) in Dickenson County where it shall be unlawful to take antlerless deer during the special archery seasons provided for in subsections A and B of this section).

D. It shall be unlawful to carry firearms while hunting with archery equipment during the special archery seasons, except that a muzzleloading gun, as defined in <u>4VAC15-90-80</u>, may be in the possession of a properly licensed muzzleloading gun hunter when and where a special archery deer season overlaps a special muzzleloading deer season.

E. It shall be unlawful to use dogs when hunting with archery equipment during any special archery season, except that tracking dogs as described in § 29.1-516.1 of the Code of Virginia may be used.

- F. It shall be lawful to hunt antlerless deer during the special urban archery season with archery equipment or a slingbow from the first Saturday in September through the Friday prior to the first Saturday in October, both dates inclusive, and from the Sunday following the first Saturday in January through the last Sunday in March, both dates inclusive, within the incorporated limits of any city or town
- in the Commonwealth (except on national forest and department-owned lands) and counties with a human
- 39 population density of 300 persons per square mile or more (except on national forest and department-
- 40 owned lands), provided that its governing body submits by certified letter to the department prior to April
- 1, its intent to participate in the special urban archery season. Any city, town, or county no longer
- 42 participating in this season shall submit by certified letter to the department prior to April 1 notice of its
- intent not to participate in the special urban archery season. When consistent with the department's deer

management objectives and subject to the director's approval, a participating county may exclude from this season a geographic area or areas by submitting a clear description of such area or areas in a certified letter to the department prior to April 1.

G. It shall be lawful to hunt antlerless deer during the special urban archery season with archery equipment or a slingbow, during dates specified in subsection F, within the boundaries of any common interest community as defined in §55-528 of the Code of Virginia provided that the governing board, or authorized agent thereof, of the property owners', condominium unit owners', or proprietary lessees' association ("association") submits by certified letter to the department prior to July 1, its request to participate in the special urban archery season, and provided further that the department approves such request. This season will in no way supersede any local ordinance, any restriction in the association's governing documents, or the requirement to obtain a landowner's permission to hunt. An association no longer participating in the special urban archery season shall submit by certified letter to the department prior to July 1 notice of its intent not to participate in the special urban archery season. At its discretion, the department may suspend or revoke the special urban archery season in any association upon written notice to the association.

GH. It shall be lawful to hunt antlerless deer during the special antlerless archery season with archery equipment or a slingbow from the Monday following the last Sunday in March through the last Sunday in April, both dates inclusive, in the Counties of Arlington, Fairfax, Loudoun, and Prince William (including the cities and towns within).

# **Rationale:**

<u>Dickenson PALS</u>. In fall 2006, archery deer seasons were opened to either-sex deer hunting in Buchanan County and on private lands in Dickenson and Wise counties. At the time, local Department staff requested a more conservative approach on the newly acquired PALS (Public Access Lands) in Dickenson County.

Over the last several years, the Department has received increased interest in increasing either-sex deer hunting opportunities in the counties of Buchanan, Dickenson, and Wise. Department staff now feel that allowing either-sex deer hunting on PALS lands in Dickenson County will address some of these comments.

This recommendation will also simplify deer regulations by creating a standard opportunity statewide for either-sex deer hunting during archery seasons. PALS lands in Dickenson County are currently the only area in Virginia under a buck-only regulation during archery seasons.

<u>HOA Season</u>. The Department initiated the urban archery season in 2002 to reduce deer-human conflicts in urban areas while providing recreation for hunters. All cities and towns in the Commonwealth, and all counties with an average population density of 300 persons per square mile or more, are eligible to participate in this season. The season has grown from 11 localities participating in 2002-03 to 52 participating during the 2018-19 hunting season.

Many residential communities with significant deer-human conflicts are not eligible for the urban archery season because they are located in a political jurisdiction that is not eligible to participate in the urban archery season. For example, many property owners' associations are located in counties that do not meet the population density threshold noted above. Nonetheless, residents of such communities experience deer impacts similar to cities and towns.

This recommendation would rectify this situation by enabling any common interest community, as defined in §55-528 of the Code of Virginia, to participate in the urban archery season as long as it is

approved by the Department. Personnel in the Virginia Department of Professional and Occupational Regulation were consulted regarding appropriate terminology in this regulation.

Unlike cities, towns, and counties that participate in the urban archery season, the Department will not list common interest communities that choose to participate in the hunting laws digest or on the Department's website. Therefore, a later deadline for application is provided for these communities (July 1) than for cities, towns, and counties (April 1).

## 4VAC15-90-80. Game: Deer: Muzzleloading Gun Hunting.

#### **Summary:**

The recommendation is to (i) provide full season either-sex deer hunting during the early muzzleloading season on the Featherfin WMA, (ii) full season either-sex deer hunting during both the early and late muzzleloading seasons on private lands in Botetourt, Rockingham (east of Routes 613 and 731) and Wythe counties, and (iii) drop the minimum .45 caliber bore, and the minimum 50 grain powder requirements from the definition of a legal muzzleloading firearm for deer hunting.

#### **Recommended language of amendment:**

#### 4VAC15-90-80. Muzzleloading Gun Hunting.

- 3 A. It shall be lawful to hunt deer during the early special muzzleloading season with muzzleloading guns
- 4 from the Saturday prior to the first Monday in November through the Friday prior to the third Monday in
- 5 November, both dates inclusive, in all cities, towns, and counties where deer hunting with a rifle or
- 6 muzzleloading gun is permitted, except in the cities of Chesapeake, Suffolk (east of the Dismal Swamp
- 7 Line), and Virginia Beach.
- 8 B. It shall be lawful to hunt deer during the late special muzzleloading season with muzzleloading guns
- 9 starting 21 consecutive days immediately prior to and on the first Saturday in January:
- 1. In all cities, towns, and counties west of the Blue Ridge Mountains (except Clarke County and on
- 11 non-national forest lands in Frederick County);
- 2. East of the Blue Ridge Mountains in the Counties (including the cities and towns within) of Amherst
- 13 (west of Business U.S. 29 from the James River to its intersection with U.S. 29 just south of the Town
- of Amherst continuing north on U.S. 29 to the Tye River), Bedford, Franklin, Henry, Nelson (west of
- 15 Route 151), and Patrick:
- 3. On national forest lands in Frederick County; and
- 17 4. In the Cities of Chesapeake, Suffolk (east of the Dismal Swamp Line), and Virginia Beach.
- 18 C. Deer of either sex may be taken during the entire early special muzzleloading season east of the Blue
- 19 Ridge Mountains unless otherwise noted in this subsection:
- 20 1. Deer of either sex may be taken on the second Saturday only of the early special muzzleloading
- season on state forest lands, state park lands (except Occoneechee State Park), department-owned lands
- 22 (except on the Featherfin and Merrimac Farm Wildlife Management Areas), and Philpott Reservoir.
- 23 2. Antlered bucks only—no either-sex deer hunting days during the early special muzzleloading season
- on national forest lands in Amherst, Bedford, and Nelson Counties.
- 25 D. Deer of either sex may be taken on the second Saturday only during the early special muzzleloading
- season west of the Blue Ridge Mountains unless otherwise noted in this subsection:
- 1. Deer of either sex may be taken during the entire early special muzzleloading season in Clarke and
- Floyd Counties and on private lands in Botetourt, Carroll, Frederick, Grayson, Montgomery, Pulaski,
- Roanoke, Rockingham (east of Routes 613 and 731), Scott, Shenandoah, and Warren, and Wythe
- 30 Counties.

- 2. Deer of either sex may be taken on the second Saturday and the last five days of the early
- 32 muzzleloading season on private lands in Botetourt County.
- 33 <u>32</u>. Antlered bucks only—no either-sex deer hunting days during the early special muzzleloading
- 34 season in Buchanan, Dickenson, Lee, Russell, Tazewell, and Wise Counties and on national forest
- 35 lands in Alleghany, Bland, Craig, Frederick, Giles, Grayson, Montgomery, Page, Pulaski,
- Rockingham, Scott, Shenandoah, Warren, and on national forest and department-owned lands in
- Augusta, Bath, Botetourt, Carroll, Highland (except Highland Wildlife Management Area), Roanoke,
- Rockbridge, Smyth, Washington, and Wythe Counties and on Channels State Forest, Grayson
- 39 Highlands State Park, Hungry Mother State Park, and on private lands west of Routes 613 and 731 in
- 40 Rockingham County.
- 41 E. Deer of either sex may be taken during the last six days of the late special muzzleloading season unless
- 42 otherwise listed in this subsection:
- 1. Deer of either sex may be taken full season during the entire late special muzzleloading season in the
- Counties (including the cities and towns within) of Amherst (west of Business U.S. 29 from the James
- River to its intersection with U.S. 29 just south of the Town of Amherst continuing north on U.S. 29 to
- 46 the Tye River, except on national forest lands), Bedford (except on national forest lands), Floyd,
- 47 Franklin, Henry, Nelson (west of Route 151, except on national forest lands), and Patrick and on
- 48 private lands in <u>Botetourt</u>, Carroll, Grayson, Montgomery, Pulaski, Roanoke, <u>Rockingham (east of</u>
- Routes 613 and 731), Shenandoah, and Warren, and Wythe Counties.
- 2. Deer of either sex may be taken the last day only during the late special muzzleloading season in
- Alleghany, Bath, Dickenson, Highland, Lee, Russell, Tazewell, and Wise Counties and on national
- forest lands in Amherst, Bedford, Bland, Craig, Frederick, Giles, Grayson, Montgomery, Nelson, Page,
- 53 Pulaski, Rockingham, Scott, Shenandoah, and Warren Counties, and on national forest and
- department-owned lands in Augusta, Botetourt, Carroll, Roanoke, Rockbridge, Smyth, Washington,
- and Wythe Counties and on private lands west of Routes 613 and 731 in Rockingham County,
- 56 Channels State Forest, and Grayson Highlands State Park, and Hungry Mother State Park.
- 57 3. Antlered bucks only—no either-sex deer hunting days during the late special muzzleloading season
- in Buchanan County.
- 59 F. Deer of either sex may be taken full season during the special muzzleloading seasons within the
- 60 incorporated limits of any city or town in the Commonwealth that allows deer hunting except in the Cities
- of Chesapeake, Suffolk, and Virginia Beach.
- 62 G. It shall be unlawful to hunt deer with dogs during any special season for hunting with muzzleloading
- guns, except that tracking dogs as described in § 29.1-516.1 of the Code of Virginia may be used.
- 65 H. A muzzleloading gun, for the purpose of this section, means a single shot weapon, .45 caliber or larger,
- 66 firing a single projectile or sabot (with a .35 caliber or larger projectile) of the same caliber loaded from
- 67 the muzzle of the weapon and propelled by at least 50 grains of black powder (or black powder equivalent
- 68 or smokeless powder).

- 69 I. It shall be unlawful to have in immediate possession any firearm other than a muzzleloading gun while
- hunting with a muzzleloading gun in a special muzzleloading season.

#### **Rationale:**

<u>Featherfin WMA early muzzleloading either-sex deer hunting.</u> With the exception of the early archery season, all deer hunting on Featherfin WMA is done by quotas. Local Department staff have seen an increase in deer numbers on the area and recommend increasing the antlerless deer kill on the area.

Botetourt, Rockingham (east of Routes 613 and 731) and Wythe counties early and late muzzleloading private land either-sex deer hunting. Newly adopted deer population objectives call for reducing the private land deer population in Botetourt, Rockingham, and Wythe counties. The archery and firearms deer seasons already have full season either-sex deer hunting on private lands in these counties. Therefore, Department staff recommends that muzzleloading either-sex deer hunting opportunities be expanded to meet the deer population objective.

<u>Muzzleloading caliber and powder requirements.</u> During the last regulations cycle, the Department changed the minimum muzzleloading gun projectile size from .38 to .35 caliber. This change was made because several popular commercially available saboted projectiles for use in 45 and 50 caliber muzzleloaders range from .357 to .45 (<a href="https://www.prbullet.com/pts.htm">https://www.prbullet.com/pts.htm</a>). This change made the use of these .357 saboted projectiles legal for muzzleloading deer hunting in Virginia.

Having done so, staff recommends now removing the minimum bore size for muzzleloaders, while retaining the minimum .35 caliber projectile size. This will allow those with muzzleloading weapons to fire the same projectiles, though from a smaller bore size if they so choose.

Further, Virginia currently allows either smokeless or black powder for muzzleloader deer hunting. The existing minimum of 50 grains of powder is logical for those using black powder or a black powder equivalent, but smokeless powder is a more powerful propellant. Depending on the type of smokeless powder, as low as 10-15 grains of smokeless powder can make a lethal and ethical kill on big game. Requiring hunters to use 50 or more grains of powder is unnecessary when dealing with smokeless muzzleloaders, which are gaining in popularity. A realistic minimum powder charge that would apply to smokeless powders would be difficult to determine, since there exist vast differences in burn rate and applicable charges among smokeless powders.

## 4VAC15-90-89. Game: Deer: Earn a buck (EAB).

#### **Summary:**

The recommendation is to (i) add private lands in Albemarle, Culpeper, Floyd, Franklin, Grayson, Hanover, Henrico, James City, Prince George, Pulaski, Shenandoah, and York to EAB, (ii) change EAB on private lands in Clarke, Frederick, and Warren counties from 1:1 to 2:1, and (ii) clarify that only those antlerless deer that are taken in a particular town or city count toward the EAB requirement in that town or city.

## **Recommended language of amendment:**

## 4VAC15-90-89. Earn a buck (EAB).

For the purposes of this section, the term "license year" defines the period between July 1 and June 30 of the following year.

Albemarle County on private lands. During a license year, it shall be unlawful to take a second antlered deer on private lands in Albemarle County prior to taking at least one antlerless deer on private lands in Albemarle County, and it shall be unlawful to take a third antlered deer on private lands in Albemarle County prior to taking at least two antlerless deer on private lands in Albemarle County.

Arlington County. During a license year, it shall be unlawful to take a second antlered deer in Arlington County prior to taking at least two antlerless deer in Arlington County, and it shall be unlawful to take a third antlered deer in Arlington County prior to taking at least three antlerless deer in Arlington County.

Bedford County on private lands. During a license year, it shall be unlawful to take a second antlered deer on private lands in Bedford County prior to taking at least one antlerless deer on private lands in Bedford County, and it shall be unlawful to take a third antlered deer on private lands in Bedford County prior to taking at least two antlerless deer on private lands in Bedford County.

Clarke County on private lands. During a license year, it shall be unlawful to take a second antlered deer on private lands in Clarke County prior to taking at least one two antlerless deer on private lands in Clarke County.

Culpeper County on private lands. During a license year, it shall be unlawful to take a second antlered deer on private lands in Culpeper County prior to taking at least one antlerless deer on private lands in Culpeper County, and it shall be unlawful to take a third antlered deer on private lands in Culpeper County prior to taking at least two antlerless deer on private lands in Culpeper County.

Fairfax County. During a license year, it shall be unlawful to take a second antlered deer in Fairfax County prior to taking at least two antlerless deer in Fairfax County, and it shall be unlawful to take a third antlered deer in Fairfax County prior to taking at least three antlerless deer in Fairfax County.

Fauquier County on private lands. During a license year, it shall be unlawful to take a second antlered deer on private lands in Fauquier County prior to taking at least one antlerless deer on private lands in Fauquier County, and it shall be unlawful to take a third antlered deer on private lands in Fauquier County prior to taking at least two antlerless deer on private lands in Fauquier County.

Floyd County on private lands. During a license year, it shall be unlawful to take a second antlered deer on private lands in Floyd County prior to taking at least one antlerless deer on private lands in Floyd County.

Franklin County on private lands. During a license year, it shall be unlawful to take a second antlered deer on private lands in Franklin County prior to taking at least one antlerless deer on private lands in Franklin County, and it shall be unlawful to take a third antlered deer on private lands in Franklin County prior to taking at least two antlerless deer on private lands in Franklin County.

Frederick County on private lands. During a license year, it shall be unlawful to take a second antlered deer on private lands in Frederick County prior to taking at least one two antlerless deer on private lands in Frederick County.

Grayson County on private lands. During a license year, it shall be unlawful to take a second antlered deer on private lands in Grayson County prior to taking at least one antlerless deer on private lands in Grayson County.

Hanover County on private lands. During a license year, it shall be unlawful to take a second antlered deer on private lands in Hanover County prior to taking at least one antlerless deer on private lands in Hanover County, and it shall be unlawful to take a third antlered deer on private lands in Hanover County prior to taking at least two antlerless deer on private lands in Hanover County.

Henrico County on private lands. During a license year, it shall be unlawful to take a second antlered deer on private lands in Henrico County prior to taking at least one antlerless deer on private lands in Henrico County, and it shall be unlawful to take a third antlered deer on private lands in Henrico County prior to taking at least two antlerless deer on private lands in Henrico County.

James City County on private lands. During a license year, it shall be unlawful to take a second antlered deer on private lands in James City County prior to taking at least one antlerless deer on private lands in James City County, and it shall be unlawful to take a third antlered deer on private lands in James City County prior to taking at least two antlerless deer on private lands in James City County.

Loudoun County. During a license year, it shall be unlawful to take a second antlered deer in Loudoun County prior to taking at least two antlerless deer in Loudoun County, and it shall be unlawful to take a third antlered deer in Loudoun County prior to taking at least three antlerless deer in Loudoun County.

Montgomery County on private lands. During a license year, it shall be unlawful to take a second antlered deer on private lands in Montgomery County prior to taking at least one antlerless deer on private lands in Montgomery County.

Prince George County on private lands. During a license year, it shall be unlawful to take a second antlered deer on private lands in Prince George County prior to taking at least one antlerless deer on private lands in Prince George County, and it shall be unlawful to take a third antlered deer on private lands in Prince George County prior to taking at least two antlerless deer on private lands in Prince George County.

Prince William County except on Department of Defense lands. During a license year, it shall be unlawful to take a second antlered deer in Prince William County (except on Department of Defense lands) prior to taking at least two antlerless deer in Prince William County (except on Department of Defense lands), and it shall be unlawful to take a third antlered deer in Prince William County (except on Department of Defense lands) prior to taking at least three antlerless deer in Prince William County (except on Department of Defense lands).

Pulaski County on private lands. During a license year, it shall be unlawful to take a second antlered deer on private lands in Pulaski County prior to taking at least one antlerless deer on private lands in Pulaski County.

Rappahannock County. During a license year, it shall be unlawful to take a second antlered deer in Rappahannock County prior to taking at least one antlerless deer in Rappahannock County, and it shall be unlawful to take a third antlered deer in Rappahannock County prior to taking at least two antlerless deer in Rappahannock County.

Roanoke County on private lands. During a license year, it shall be unlawful to take a second antlered deer on private lands in Roanoke County prior to taking at least one antlerless deer on private lands in Roanoke County.

Shenandoah County on private lands. During a license year, it shall be unlawful to take a second antlered deer on private lands in Shenandoah County prior to taking at least one antlerless deer on private lands in Shenandoah County.

Warren County on private lands. During a license year, it shall be unlawful to take a second antlered deer on private lands in Warren County prior to taking at least one two antlerless deer on private lands in Warren County.

York County on private lands. During a license year, it shall be unlawful to take a second antlered deer on private lands in York County prior to taking at least one antlerless deer on private lands in York County, and it shall be unlawful to take a third antlered deer on private lands in York County prior to taking at least two antlerless deer on private lands in York County.

Cities and towns. During a license year in any town or city (except Chesapeake, Suffolk, and Virginia Beach) east of the Blue Ridge Mountains, it shall be unlawful to take a second antlered deer prior to taking at least one antlerless deer <u>in that town or city</u>, and it shall be unlawful to take a third antlered deer prior to taking at least two antlerless deer <u>in that town or city</u>. During a license year in any town or city west of the Blue Ridge Mountains, it shall be unlawful to take a second antlered deer prior to taking at least one antlerless deer <u>in that town or city</u>.

#### **Rationale:**

Albemarle County private land EAB. Newly adopted deer population management objectives have recommended stabilizing the deer population in Albemarle County and this objective has been and is currently being met. However, the human population is increasing rapidly in this area and urban deer conflicts in and around Charlottesville are very common. The number of out-of-season deer kill permits issued annually (for both agricultural and urban issues) in Albemarle County is routinely the highest in Virginia, and over the past decade the number of deer reported killed on these kill permits annually has ranged from 770 to 1,891 deer and averaged 1,128 deer per year. Deer vehicle collisions are an important deer management issue in this area. Therefore, deer management staff feels that initiating EAB in this area is a proactive step that should be taken at this time.

Clarke County private land 2:1 EAB. A 1:1 EAB regulation has been in effect in Clarke County since fall 2010, and this county has been a part of the Department's four county chronic wasting disease (CWD) disease management zone since 2015. Clarke County routinely has one of the highest deer population indexes in Virginia. Past and newly adopted deer population management objectives recommend a deer population reduction in Clarke County, and the private land deer population index is down significantly from 10-20 years ago. However, the deer population index needs to be reduced further per the deer

population management objective in the Department's deer management plan. Initiating a 2:1 EAB in this county should incentivize the harvest of additional antlerless deer and result in a decrease in the deer population.

<u>Culpeper County private land EAB</u>. Past and newly adopted deer population management objectives recommend a deer population reduction in Culpeper County. This objective is currently not being met. Initiating EAB in this county should incentivize the harvest of additional antlerless deer and result in a decrease in the deer population.

<u>Floyd County private land EAB</u>. Past and newly adopted deer population management objectives recommend a deer population reduction in Floyd County. This objective is currently not being met. Initiating EAB in this county should incentivize the harvest of additional antlerless deer and result in a decrease in the deer population.

<u>Franklin County private land EAB</u>. Past and newly adopted deer population management objectives recommend a deer population reduction in Franklin County. EAB was in effect on private lands in Franklin County from 2008 through 2012 and brought about a desired reduction in the deer population index. In fall 2013 EAB was removed, and the deer population index has demonstrated an increasing trend since. Initiating EAB in this county again should incentivize the harvest of additional antlerless deer and result in a decrease in the deer population.

<u>Frederick County private land 2:1 EAB</u>. A 1:1 EAB regulation has been in effect in Frederick County since fall 2010. CWD was found in this county in fall 2009. Past and newly adopted deer population management objectives recommend a deer population reduction on private lands in Frederick County. The private land deer population index is down significantly from 10-20 years ago. However, the deer management staff recommends reducing the private land deer population index further per the deer population management objective in the Department's deer management plan.

<u>Grayson County private land EAB</u>. Past and newly adopted deer population management objectives recommend a deer population reduction on private lands in Grayson County. This objective is currently not being met. Initiating EAB in this county should incentivize the harvest of additional antlerless deer and result in a decrease in the private land deer population.

Hanover County private land EAB. Newly adopted deer population management objectives recommend a deer population reduction in Hanover County due to human population growth and the potential for increasing human-deer conflicts. Liberal either-sex hunting seasons over the last decade have maintained a deer population index well above the new target deer population index objective. Initiating EAB in this county should incentivize the harvest of additional antlerless deer and hopefully result in a decrease in the deer population index per the new deer population management objective in the Department's deer management plan.

Henrico County private land EAB. Past and newly adopted deer population management objectives recommend a deer population reduction in Henrico County due to human population growth and the potential for increasing human-deer conflicts. Liberal either-sex hunting seasons over the last decade have been successful in reducing the deer population index, but with over 1,300 people per square mile, the new objective in this county is to reduce the deer population index to a very low level. Initiating EAB in this county should incentivize the harvest of additional antlerless deer and hopefully result in a further decrease in the deer population index.

James City County private land EAB. Past and newly adopted deer population management objectives recommend a deer population reduction in James City County. Liberal either-sex hunting seasons over the last decade have been successful in reducing the deer population index, but with approximately 500 people per square mile, the new objective in this county is to reduce the deer population index to a lower

level. Urban deer conflicts and deer vehicle collisions are important deer management issues in this area. Initiating EAB in this county should incentivize the harvest of additional antlerless deer and hopefully result in a further decrease in the deer population index.

<u>Prince George County private land EAB</u>. Past and newly adopted deer population management objectives recommend a deer population reduction in Prince George County. Liberal either-sex hunting seasons over the last decade have been successful in reducing the deer population index, but the new objective in this county is to reduce the deer population index to a slightly lower level due to human population growth and the potential for increasing human-deer conflicts. Initiating EAB in this county should incentivize the harvest of additional antlerless deer and result in a decrease in the deer population.

<u>Pulaski County private land EAB</u>. Past and newly adopted deer population management objectives recommend a deer population reduction on private lands in Pulaski County. This objective is currently not being met. In fact, over the past decade the private land deer population index for Pulaski County has increased 40%. Initiating EAB in this county should incentivize the harvest of additional antlerless deer and result in a decrease in the private land deer population.

Shenandoah County private land EAB. Past and newly adopted deer population management objectives recommend a deer population reduction on private lands in Shenandoah County. This objective is currently not being met. EAB was in effect on private lands in Shenandoah County from 2010 through 2012. Initiating EAB in this county again should incentivize the harvest of additional antlerless deer and result in a decrease in the private land deer population. Shenandoah County is also a CWD positive county and part of the four county CWD disease management area.

Warren County private land 2:1 EAB. A 1:1 EAB regulation has been in effect in Warren County since fall 2010, and this county has been a part of the Department's four county CWD disease management zone since 2015. Past and newly adopted deer population management objectives recommend a deer population reduction in Warren County. The private land deer population index is down significantly from 10-20 years ago. However, the deer management staff recommends reducing the private land deer population index further per the deer population management objective in the Department's deer management plan. Initiating a 2:1 EAB in this county should incentivize the harvest of additional antlerless deer and result in a decrease in the deer population.

York County private land EAB. Past and newly adopted deer population management objectives recommend a deer population reduction in York County due to human population growth and the potential for increasing human-deer conflicts. Liberal either-sex hunting seasons over the last decade have been successful in maintaining a low deer population index, but with over 620 people per square mile, the new objective in this county is to reduce the deer population index to a very low level. Initiating EAB in this county should incentivize the harvest of additional antlerless deer and hopefully result in a further decrease in the deer population.

<u>Cities and towns EAB</u>. This recommendation addresses an oversight in regulation that might be misconstrued to allow a hunter to count antlerless deer taken anywhere in the Commonwealth toward the EAB requirement in a particular town or city.

#### 4VAC15-90-90. Game: Deer: Bag Limit, Bonus Deer Permits and Special Antlerless Provision for Youth Hunters.

#### **Summary:**

The recommendation is to (i) create a two deer per day bag limit on private lands west of the Blue Ridge Mountains, (ii) eliminate the current antler point restriction in Shenandoah County, (iii) add Apprentice license holders to the Youth Antlerless Deer Regulation, and (iv) include the counties of Buchanan, Dickenson, and Wise in the current Youth Antlerless Deer Regulation.

#### **Recommended language of amendment:**

4VAC15-90-90. Bag Limit, Bonus Deer Permits and Special Antlerless Provision for Youth **Hunters.** 

2 3 4

1

A. The bag limit for deer east of the Blue Ridge Mountains (except on national forest lands in Amherst, Bedford, and Nelson Counties) is two per day, six per license year, three of which must be antlerless unless otherwise noted in this subsection.

6 7 8

5

1. The daily bag limit for deer is unlimited in the Counties (including the cities and towns within) of Arlington, Fairfax, Loudoun, and Prince William.

9 10 11

2. Only one deer per day may be taken on National Forest Lands in Amherst, Bedford, and Nelson counties.

12 13 14

B. The bag limit for deer west of the Blue Ridge Mountains and on national forest lands in Amherst, Bedford, and Nelson Counties is one two per day, five per license year, three of which must be antlerless unless otherwise noted in this subsection.

16 17 18

19

20

15

1. The daily bag limit for deer is two per day on private lands in the Counties (including the cities and towns within) of Clarke, Frederick, Roanoke, Shenandoah, and Warren. Only one deer per day may be taken on National Forest and Department-owned and Department-managed lands west of the Blue Ridge Mountains.

21 22 23

24

2. If a deer hunter kills two antlered bucks in a license year in Alleghany, Augusta, Bath, Highland, Rockbridge, or Rockingham, or Shenandoah County, at least one of the antlered bucks must have at least four antler points, one inch or longer, on one side of the antlers.

25 26 27

28

C. Except as noted in subsection E of this section, antlerless deer may be taken only during designated either-sex deer hunting days during the special archery seasons, special muzzleloading seasons, and the general firearms season.

29 30 31

32

33

34

35

D. Bonus deer permits shall be valid on private land in counties and cities where deer hunting is permitted (except Buchanan, Dickenson, and Wise Counties) during the special archery seasons, special muzzleloading seasons, and the general firearms season. Bonus deer permits shall be valid on public lands, including state parks, state forests, national wildlife refuges, military areas, etc., as authorized by the managing agency. Unless otherwise posted or authorized in writing for wildlife management areas by the department, or for national forest lands by the U.S. Forest Service, the use of bonus permits is prohibited on department-owned and national forest lands. Bonus deer permits shall be valid for antlerless

36

37 38 deer only. Deer taken on bonus permits shall count against the daily bag limit but are in addition to the

39 seasonal bag limit.

- 41 E. Deer hunters 15 years of age and under, including those exempt from purchasing a hunting license, and
- 42 holders of an apprentice hunting license, when in compliance with all applicable laws and license
- requirements, may take one antlerless deer per license year on days other than designated either-sex deer
- 44 hunting days during the special muzzleloading seasons or the general firearms season in all counties that
- 45 have at least one either sex deer hunting day during the general firearms deer season.

#### **Rationale:**

Two deer per day private land bag limit west of the Blue Ridge Mountains. Over the years the Department has received numerous requests to increase the daily deer bag limit west of the Blue Ridge Mountains from one to two. This change has already been made on private lands in five of 31 western counties in the past. A challenge for increasing the daily bag limit region-wide has been the deer management situation on public lands. Over the past twenty plus years, the Department has documented a significant decline (~60%) in the deer kill on public lands west of the Blue Ridge (e.g., National Forest and Department-owned lands). To address this decline, the Department has significantly reduced public land either-sex deer hunting opportunities. This recommendation will maintain the one deer per day bag limit on public lands west of the Blue Ridge, enabling the Department to establish a two deer per day bag limit statewide on private lands while at the same time addressing deer management concerns on public lands in western Virginia.

Shenandoah APR. Chronic wasting disease (CWD) has been found in Shenandoah County. Antler point restrictions (APRs) are designed to protect young antlered bucks and make the buck age structure older. Data from across the eastern US clearly shows that CWD infection rates are the highest in older male age classes. Therefore, the deer management staff recommends that the APR in Shenandoah County be eliminated.

<u>Apprentice License Holders.</u> Recruitment, retention and reactivation (R3) efforts are a very high priority for the Department. The deer management staff believes that adding Apprentice license holders to the current Youth Antlerless Deer Regulation is in keeping with ongoing R3 efforts.

<u>Buchanan, Dickenson, and Wise counties.</u> Over the last several years, the Department has received interest in increasing either-sex deer hunting opportunities in the counties of Buchanan, Dickenson, and Wise. The deer management staff believes that allowing youth and apprentice license holders to take deer under the current Youth Antlerless Deer Regulation will address some of these comments while still allowing for deer populations to increase in these three counties as called for in the Department's Deer Management Plan.

# 4VAC15-90-91. Game: Deer: General firearms season either-sex deer hunting days.

## **Summary:**

The recommendation is to (i) change the general firearms either-sex deer hunting days for the counties shown in the table below, (ii) align general firearms either-sex deer hunting days on all Department-owned lands with those on National Forests or existing WMA's in Craig, Russell, Smyth, Tazewell, Washington, and Wythe counties, and (iii) allow deer of either sex to be taken full season during the general firearms deer season in any common interest community (e.g., property owners' association) participating in the urban archery season.

City/County/WMA	Change	Current	Recommended
Private Land			
Augusta (private lands)	Increase	7	15
Campbell (west of Norfolk Southern Railroad)	Increase	31	full season
Charles City	Increase	15	31
New Kent	Increase	15	31
Page (private lands)	Increase	3	7
Pittsylvania (west of Norfolk Southern Railroad)	Increase	31	full season
Powhatan	Increase	15	31
Smyth (private lands)	Increase	7	15
Public Land			
Alleghany (National Forest lands)	Increase	0	1
Amherst (National Forest lands)	Increase	0	1
Augusta (National Forest and Department-owned lands)	Increase	0	1
Bath (National Forest and Department-owned lands)	Increase	0	1
Bedford (National Forest lands)	Increase	0	1
Botetourt (National Forest and Department-owned lands)	Increase	0	1
Featherfin WMA	Increase	31	full season
Frederick (National Forest lands)	Increase	0	1
Grayson (National Forest lands and Grayson Highlands State Park)	Increase	0	1
Highland (National Forest lands)	Increase	0	1
Nelson (National Forest lands)	Increase	0	1
Page (National Forest lands)	Increase	0	1
Roanoke (National Forest and Department-owned lands)	Increase	0	1
Rockbridge (National Forest and Department-owned lands)	Increase	0	1
Rockingham (National Forest lands)	Increase	0	1
Russell (Clinch Mountain & Hidden Valley WMA's and Channels State Forest)	Increase	0	1
Shenandoah (National Forest lands)	Increase	0	1
Smyth (National Forest lands, Clinch Mountain WMA, and Hungry Mother State Park	Increase	0	1
Tazewell (National Forest lands and Clinch Mountain WMA)	Increase	0	1

Warren (National Forest lands)	Increase	0	1
Washington (National Forest lands, Clinch Mountain & Hidden Valley	Increase	0	1
WMA's and Channels State Forest			

# **Recommended language of amendment:**

#### 4VAC15-90-91. General firearms season either-sex deer hunting days.

2

1

A. During the general firearms deer season, deer of either sex may be taken within:

- 5 Accomack County: full season.
- 6 Albemarle County: full season.
- 7 Alleghany County: the second Saturday and the last day.
- 8 -National forest lands: antlered bucks only no either sex days. Only deer with antlers above the hairline
- 9 may be taken the last day.
- Amelia County: the second and third Saturdays and the last 13 days.
- -Amelia WMA: the second and third Saturdays and the last six days.
- 12 Amherst County (east of Business U.S. 29 from the James River to its intersection with U.S. 29 just south
- of the Town of Amherst continuing north on U.S. 29 to the Tye River): the second and third Saturdays and
- the last 29 days.
- Amherst County (west of Business U.S. 29 from the James River to its intersection with U.S. 29 just south
- of the Town of Amherst continuing north on U.S. 29 to the Tye River): full season.
- 17 -National forest lands: antlered bucks only—no either-sex days. Only deer with antlers above the hairline
- 18 may be taken the last day.
- 19 Appomattox County: the second and third Saturdays and the last six days.
- 20 -Appomattox-Buckingham State Forest: the second and third Saturdays.
- -Featherfin WMA: the second and third Saturdays and the last 29 days full season.
- 22 Arlington County: full season.
- 23 Augusta County: the second Saturday and the last six days full season.
- 24 -National forest and department-owned lands: antlered bucks only no either sex days. Only deer with
- 25 antlers above the hairline may be taken the last day.
- 26 Bath County: the second Saturday and the last day.
- 27 -National forest and department-owned lands: antlered bucks only no either sex days. Only deer with
- 28 antlers above the hairline may be taken the last day.
- 29 Bedford County: full season.
- 30 -National forest lands: antlered bucks only no either sex days. Only deer with antlers above the hairline
- 31 may be taken the last day.
- 32 Bland County: the second Saturday and the last day.
- -National forest lands: the second Saturday and the last day.
- 34 Botetourt County: full season.
- 35 -National forest and department-owned lands: antlered bucks only no either sex days. Only deer with
- 36 antlers above the hairline may be taken the last day.
- 37 Brunswick County: the second and third Saturdays and the last six days.
- 38 Buchanan County: antlered bucks only—no either-sex days. Only deer with antlers above the hairline may
- 39 be taken.
- 40 Buckingham County: the second and third Saturdays and the last six days.
- 41 -Horsepen Lake WMA: the second and third Saturdays and the last six days.
- 42 -Appomattox-Buckingham State Forest: the second and third Saturdays.
- 43 -Featherfin WMA: the second and third Saturdays and the last 29 days full season.
- 44 Campbell County (east of Norfolk Southern Railroad): the second and third Saturdays and the last 29 days.
- 45 <u>Campbell County (west of Norfolk Southern Railroad): full season.</u>
- 46 Caroline County: the second and third Saturdays and the last six days.

- -Mattaponi WMA: the second and third Saturdays and the last six days.
- 48 Carroll County: full season.
- 49 -National forest and department-owned lands: the second Saturday and the last day.
- 50 Charles City County: the second and third Saturdays and the last <u>1329</u> days.
- -Chickahominy WMA: antlered bucks only—no either-sex days. Only deer with antlers above the hairline
- may be taken.
- 53 Charlotte County: the second and third Saturdays and the last six days.
- 54 Chesapeake (City of): the second and third Saturdays and the last 13 days.
- 55 Chesterfield County: the second and third Saturdays and the last six days.
- 56 Clarke County: full season.
- 57 Craig County: full season.
- -National forest <u>and Department-owned</u> lands: the second Saturday and the last day.
- 59 Culpeper County: full season.
- -Chester F. Phelps WMA: the second Saturday and the last day.
- 61 Cumberland County: the second and third Saturdays and the last 13 days.
- -Cumberland State Forest: the second and third Saturdays.
- Dickenson County: antlered bucks only—no either-sex days. Only deer with antlers above the hairline may
- 64 be taken
- Dinwiddie County: the second and third Saturdays and the last six days.
- Essex County: the second and third Saturdays and the last six days.
- 67 Fairfax County: full season.
- 68 Fauquier County: full season.
- 69 -G. Richard Thompson WMA: the second Saturday and the last day.
- -Chester F. Phelps WMA: the second Saturday and the last day.
- 71 Floyd County: full season.
- 72 Fluvanna County: second and third Saturdays and the last 13 days.
- 73 Franklin County: full season.
- 74 -Philpott Reservoir: the second Saturday and the last six days.
- 75 -Turkeycock Mountain WMA: the second Saturday and the last six days.
- 76 Frederick County: full season.
- -National forest lands: antlered bucks only—no either-sex days. Only deer with antlers above the hairline
- 78 may be taken the last day.
- 79 Giles County: full season.
- National forest lands: the second Saturday and the last day.
- 81 Gloucester County: the second and third Saturdays and the last six days.
- 82 Goochland County: the second and third Saturdays and the last 29 days.
- 83 Grayson County: full season.
- -National forest lands and Grayson Highlands State Park: antlered bucks only no either sex days. Only
- 85 deer with antlers above the hairline may be taken the last day.
- 86 Greene County: full season.
- 87 Greensville County: the second and third Saturdays and the last six days.
- Halifax County: the second and third Saturdays and the last 13 days.
- 89 Hanover County: full season.
- 90 Henrico County: full season.
- 91 Henry County: the second and third Saturdays and the last 13 days.
- 92 -Fairystone Farms WMA, Fairystone State Park, and Philpott Reservoir: the second Saturday and the last
- 93 six days.
- -Turkeycock Mountain WMA: the second Saturday and the last six days.
- 95 Highland County: the second Saturday and the last day.
- 96 -National forest lands: antlered bucks only no either sex days. Only deer with antlers above the hairline
- 97 may be taken the last day.

- 98 -Department-owned lands: the second Saturday and the last day.
- 99 Isle of Wight County: full season.
- -Ragged Island WMA: antlered bucks only—no either-sex days. Only deer with antlers above the hairline
- may be taken.
- James City County: full season.
- King and Queen County: the second and third Saturdays and the last six days.
- King George County: the second and third Saturdays and the last 13 days.
- King William County: the second and third Saturdays and the last six days.
- Lancaster County: the second and third Saturdays and the last 13 days.
- Lee County: the second Saturday and the last two days.
- -National forest lands: antlered bucks only—no either-sex days. Only deer with antlers above the hairline
- may be taken.
- 110 Loudoun County: full season.
- Louisa County: the second and third Saturdays and the last 29 days.
- Lunenburg County: the second and third Saturdays and the last six days.
- 113 Madison County: full season.
- -Rapidan WMA: the second and third Saturdays and the last 29 days.
- 115 Mathews County: the second and third Saturdays and the last six days.
- Mecklenburg County: the second and third Saturdays and the last six days.
- -Dick Cross WMA: the second and third Saturdays and the last six days.
- 118 Middlesex County: the second and third Saturdays and the last six days.
- 119 Montgomery County: full season.
- -National forest lands: the second Saturday and the last day.
- 121 Nelson County (east of Route 151): the second and third Saturdays and the last 29 days.
- -James River WMA: the second Saturday and the last six days.
- Nelson County (west of Route 151): full season.
- -National forest lands: antlered bucks only no either sex days. Only deer with antlers above the hairline
- may be taken the last day.
- New Kent County: the second and third Saturdays and the last <del>1329</del> days.
- 127 Northampton County: full season.
- Northumberland County: the second and third Saturdays and the last 13 days.
- Nottoway County: the second and third Saturdays and the last six days.
- 130 Orange County: full season.
- Page County: the second Saturday and the last two six days.
- -National forest lands: antlered bucks only no either-sex days. Only deer with antlers above the hairline
- may be taken the last day.
- Patrick County: the second and third Saturdays and the last 13 days.
- -Fairystone Farms WMA, Fairystone State Park, and Philpott Reservoir: the second Saturday and the last
- six days.
- Pittsylvania County (east of Norfolk Southern Railroad): the second and third Saturdays and the last 29
- 138 days.
- -White Oak Mountain WMA: the second Saturday and the last day.
- 140 Pittsylvania County (west of Norfolk Southern Railroad): full season.
- Powhatan County: the second and third Saturdays and the last 1329 days.
- -Powhatan WMA: the second and third Saturdays and the last 13 days.
- Prince Edward County: the second and third Saturdays and the last six days.
- -Briery Creek WMA: the second and third Saturdays and the last six days.
- -Featherfin WMA: the second and third Saturdays and the last 29 days full season.
- -Prince Edward State Forest: the second and third Saturdays.
- 147 Prince George County: full season.
- 148 Prince William County: full season.

- 149 Pulaski County: full season.
- -National forest lands: the second Saturday and the last day.
- 151 Rappahannock County: full season.
- Richmond County: the second and third Saturdays and the last 13 days.
- 153 Roanoke County: full season.
- -National forest and department-owned lands: antlered bucks only no either sex days. Only deer with
- antlers above the hairline may be taken the last day.
- Rockbridge County: the second Saturday and the last two days.
- 157 -National forest and department-owned lands: antlered bucks only no either sex days. Only deer with
- antlers above the hairline may be taken the last day.
- 159 Rockingham County: full season.
- -National forest lands: antlered bucks only—no either-sex days. Only deer with antlers above the hairline
- 161 may be taken the last day.
- -Private lands west of Routes 613 and 731: the last day.
- Russell County: the second Saturday and the last two days.
- 164 Department-owned lands Clinch Mountain WMA, Hidden Valley WMA, and the Channels State Forest:
- antlered bucks only—no either-sex days. Only deer with antlers above the hairline may be taken the last
- 166 <u>day</u>
- 167 Scott County: the second Saturday and the last six days.
- -National forest lands: antlered bucks only—no either-sex days. Only deer with antlers above the hairline
- may be taken.
- 170 Shenandoah County: full season.
- -National forest lands: antlered bucks only no either-sex days. Only deer with antlers above the hairline
- 172 may be taken the last day.
- 173 Smyth County: the second Saturday and the last six days full season.
- -National forest and Department-owned lands, Clinch Mountain WMA, and Hungry Mother State Park:
- antlered bucks only no either-sex days. Only deer with antlers above the hairline may be taken the last
- 176 day
- 177 Southampton County: full season.
- 178 Spotsylvania County: the second and third Saturdays and the last 29 days.
- 179 Stafford County: full season.
- 180 Suffolk (east of the Dismal Swamp Line): the second and third Saturdays and the last 13 days.
- 181 Suffolk (west of the Dismal Swamp Line): full season.
- 182 Surry County: full season.
- -Carlisle and Stewart Tracts of the Hog Island WMA: antlered bucks only—no either-sex days. Only deer
- with antlers above the hairline may be taken.
- 185 Sussex County: full season.
- Big Woods WMA (including the Parkers Branch Tract) and Big Woods State Forest: the second and third
- 187 Saturdays and the last six days.
- Tazewell County: the second Saturday and the last two days.
- -National forest and Department-owned lands and Clinch Mountain WMA: antlered bucks only no either-
- sex days. Only deer with antlers above the hairline may be taken the last day.
- 191 Virginia Beach (City of): the second and third Saturdays and the last 13 days.
- 192 Warren County: full season.
- 193 -National forest lands: antlered bucks only no either-sex days. Only deer with antlers above the hairline
- may be taken the last day.
- Washington County: the second Saturday and the last six days.
- -National forest and Department-owned lands. Clinch Mountain WMA, Hidden Valley WMA, and the
- 197 Channels State Forest: antlered bucks only no either sex days. Only deer with antlers above the hairline
- 198 may be taken the last day.

- Westmoreland County: the second and third Saturdays and the last 13 days.
- Wise County: antlered bucks only—no either-sex days. Only deer with antlers above the hairline may be taken.
- Wythe County: full season.
- -National forest <u>and Department-owned</u> lands <u>and Big Survey WMA</u>: the second Saturday and the last day. York County: full season.

206207

208

209

210

B. Except as provided in the subsection A of this section, deer of either sex may be taken full season during the general firearms deer season within the incorporated limits of any city or town, state park, national wildlife refuge, or military installation that allows deer hunting, or within any common interest community participating in the special urban archery season according to provisions of 4VAC15-90-70.

# Rationale:

Since the previous regulation amendment cycle, deer program staff developed a new approach to establishing deer population objectives, per the 2015-2024 Virginia Deer Management Plan. Long-term target levels for deer populations are now established for each county and the three cities of Chesapeake, Suffolk, and Virginia Beach. As in the past, the direction of change needed to meet the target levels (increase, decrease, stabilize) will still be identified for each unit. The new target levels and needed changes were reviewed by regional and administrative Department staff, and under a process outlined in the plan, the stakeholder advisory committee from the 2015 planning process also reviewed the changes. A description of this new approach, along with updated objectives, can be viewed on the Department's website at

https://www.dgif.virginia.gov/wp-content/uploads/2019-Updated-Deer-Population-Objectives.pdf.

Augusta County (private lands). Newly adopted deer population objectives recommend a deer population reduction on private lands in Augusta County. The private land deer population index in Augusta County has demonstrated a significant 28% increase over the past decade and increased 21% over the past five years (not statistically significant). In addition, the number of deer killed on out-of-season deer kill permits has increased significantly in Augusta County over the past decade or more. Over the past five years, the number of deer killed on out-of-season deer kill permits in Augusta County has ranged from 362 to 842 annually and averaged 583. Lastly, Augusta County is among the top counties for reported deer-vehicle collisions. The deer management staff recommends that either-sex deer hunting opportunities be expanded in this area at this time.

Campbell County (west of Norfolk Southern Railroad) and Pittsylvania County (west of Norfolk Southern Railroad). Deer hunting in both of these counties is split by an historical "dog line" where deer hunting with dogs is allowed east of the line but prohibited west of the line. Anecdotal data and observations indicate that deer densities in both counties are higher west of the dog line than east of the dog line. In addition, the number of deer killed on out-of-season deer kill permits has increased significantly in western Pittsylvania County over the past decade or more. Over the past five years, the number of deer killed on out-of-season deer kill permits in Pittsylvania County has ranged from 462 to 523 annually and averaged 487. Deer management staff has received several requests for increased either-sex deer hunting opportunities in western Pittsylvania County from farmers experiencing significant crop damage from deer. The deer management staff recommends that either-sex deer hunting opportunities be expanded in this area at this time. The regulation change in western Campbell County is being made to maintain a consistent either-sex day deer season regulation in that area west of Norfolk Southern Railroad.

<u>Charles City County.</u> In fall 2014 this county was hit hard by the worst outbreak of Hemorrhagic Disease (HD) documented in Virginia in decades and the deer kill fell 31%. To address the situation, in fall 2015 the Department cut the number of either-sex deer hunting days from full season to 30 days. In fall 2017,

the number of either-sex deer hunting days was cut again from 30 to 15 days. Charles City County is currently at its desired deer population index objective, but has historically stayed well above this desired level. The deer management staff in this area believes that the deer herd in this county is recovering and would like to be proactive in beginning to increase the number of either-sex deer hunting days.

New Kent County. Past and newly adopted deer population objectives recommend a deer population reduction in New Kent County. This reduction objective has been in large part due to the fact that New Kent County has seen a dramatic increase in the human population over the past 20 years and this trend is predicted to continue. The deer management staff recommends that either-sex deer hunting opportunities be expanded in this area at this time.

<u>Page County (private lands)</u>. Newly adopted deer population objectives recommend a deer population reduction on private lands in Page County. The private land deer population index in Page County has demonstrated a significant 29% increase over the past decade. Page County has had the same private land firearms either-sex day deer regulation for the past 17 consecutive years with no changes. The deer management staff recommends that either-sex deer hunting opportunities be expanded in this area at this time.

<u>Powhatan County.</u> In fall 2014 this county was hit hard by the worst outbreak of Hemorrhagic Disease (HD) documented in Virginia in decades and the deer kill fell 35%. Past and newly adopted deer population objectives recommend a deer population reduction in Powhatan County. This reduction objective is a result of the fact that Powhatan County has seen a dramatic increase in the human population over the past 20 years and this trend is predicted to continue. The deer management staff recommends that either-sex deer hunting opportunities be expanded in this area at this time.

Smyth County (private lands). Newly adopted deer population objectives recommend a deer population reduction on private lands in Smyth County. The private land deer population index in Smyth County has demonstrated a significant 26% increase over the past decade and the county has had the same private land firearms either-sex deer hunting regulation over that same time frame. The deer management staff recommends that either-sex deer hunting opportunities be expanded in this area at this time.

Alleghany, Amherst, Augusta, Bath, Bedford, Botetourt, Frederick, Grayson, Highland, Nelson, Page, Roanoke, Rockbridge, Rockingham, Russell, Shenandoah, Smyth, Tazewell, Warren, and Washington (public lands). Over the past 25 years the Department has seen a significant decline in the public land deer kill west of the Blue Ridge Mountains. Since the mid 1990's, there has been an approximate 42% decline in the number of western public land deer hunters and a concurrent 67% decline in the deer kill on western public lands. To address this decline, the number of either-sex deer hunting days on public lands has been reduced significantly over the past decade or so. Doe kill numbers and levels on public lands in many western counties are the lowest in decades. The western public land deer kill decline appears to have bottomed out, but it has not recovered. Status and trends are similar for counties with differing either-sex day opportunities on public lands (e.g., buck only, one day, two days), suggesting that other factors besides number of either-sex days are impacting the deer populations in these areas (e.g., habitat, hunter effort).

At the same time that the Department has been cutting western public land either-sex deer hunting days, it has also been receiving comments from numerous western public land deer hunters asking for more either-sex deer hunting opportunities. Recent declines in both the number of hunters and the deer harvest on these lands may be due, in part, to the lack of an opportunity for hunters to harvest an antlerless deer during the firearms season in many counties. The deer management staff recommendation to reopen one firearms either-sex deer hunting day on public land in 20 western counties is an attempt to balance public land hunter opportunity with deer regulations that are still conservative enough to allow for deer population growth.

<u>Featherfin WMA firearms either-sex deer hunting.</u> With the exception of the early archery season, all deer hunting on Featherfin WMA is done by quotas. Department staff have seen an increase in deer numbers on the area and recommend increasing the antlerless deer kill on the area.

Public land either-sex day regulation language change in Craig, Russell, Smyth, Tazewell, Washington, and Wythe counties. The proposed language will provide consistency in general firearms either-sex deer hunting days on public lands in these counties, following the same approach used in the majority of other western counties. This regulation change will result in a reduction in the number of either-sex deer hunting days on the Department's Buller, Marion, Paint Bank, and Wytheville fish hatchery properties. All of these hatchery properties are either adjacent to or in close proximity to national forest lands and logically should be managed consistently with national forest lands and other Department-owned properties.

<u>HOA full season either-sex deer hunting</u>. A proposed amendment to 4VAC15-90-70 would make common interest communities, as defined in §55-528 of the Code of Virginia, eligible to participate in the urban archery season with Department approval. The current proposal would provide these communities with the same opportunities to harvest antlerless deer during the general firearms season as are currently available in cities and towns. Without this change, hunters in participating common interest communities could take antlerless deer on designated general firearms deer season either-sex hunting days, which are limited in many counties.

# 4VAC15-40-285. Game: Deer: Unauthorized Feeding of Cervids.

#### **Summary:**

The recommendation is to prohibit the feeding of cervids in any county designated by the Department within 25 miles of a confirmed detection of Chronic Wasting Disease.

# **Recommended language of amendment:**

# 4VAC15-40-285. Unauthorized Feeding of Cervids

A. It shall be unlawful for any person to place or distribute food, salt, minerals, or similar substances to feed or attract cervids (i) at any time in the counties (including the cities and towns within) of Buchanan, Clarke, Dickenson, Frederick, Shenandoah, Warren, and Wise, and in any county designated by the department within 25 miles of a confirmed detection of Chronic Wasting Disease; (ii) during any deer or elk season within any county, city, or town that allows deer or elk hunting; and (iii) from September 1 through the first Saturday in January, both dates inclusive, elsewhere in the Commonwealth.

B. Any food, salt, minerals, or similar substances placed or distributed to feed or attract cervids prior to September 1 must be completely removed by September 1, and any area where food, salt, minerals, or similar substances were placed or distributed to feed or attract cervids shall be considered to be baited for 10 days following the complete removal of the items listed in this subsection.

C. Upon written notification by department personnel, no person shall continue to place or distribute any food, salt, mineral, or similar substances for any purpose if the placement of these materials results in the attraction of and/or feeding of cervids. After such notification, such person shall be in violation of this section if the placing, distribution, or presence of such food, salt, minerals, or similar substances continues.

D. No part of this regulation shall be construed to restrict bona fide agronomic plantings (including wildlife food plots), bona fide distribution of food to livestock, or wildlife management activities conducted or authorized by the department.

#### **Rationale:**

Chronic Wasting Disease (CWD) is an infectious disease of cervids that spreads readily through animal-to-animal contact and environmental contamination by the disease agent. Because CWD transmission can be enhanced when deer are concentrated at artificial feeding sites, it is critical to prevent the placement of food, minerals, or salt in an expansive area surrounding an area known to be infected with the disease. Juvenile dispersal is an important mechanism for disease transmission between individuals and populations. Male deer are especially important in spreading CWD due to their extensive interactions with other deer and their long distance movements across landscapes potentially contaminated with CWD prions. It is not uncommon for yearling whitetail bucks to disperse 10-12 miles in fragmented landscapes like those found in Virginia. An appropriately sized buffer zone that extends beyond the average dispersal distance for juveniles is critical to reduce disease transmission across the landscape.

This recommendation will expand the current feeding prohibition beyond the current CWD Containment Area in Clark, Frederick, Shenandoah, and Warren counties. The counties of Fauquier, Loudoun, Page, Rappahannock, and Rockingham will be included in a 25-mile buffer zone. In addition, the recommendation will be applicable to all future detections of CWD in Virginia and neighboring states. The Department will provide a list of all counties where feeding of cervids is prohibited in the annual hunting digest and on the Department website.

# 4VAC15-90-293. Game: Deer: Unauthorized Cervid Parts, Excretions, and Carcass Importation, Movement, Possession, and Use.

# **Summary:**

The recommendation is to (i) prohibit the importation of cervid carcasses and certain high-risk carcass parts from outside of Virginia, (ii) clarify whose name should be recorded on legally imported carcass parts, and (iii) replace "disease containment area" with "disease management area," and (iv) allow designees of the Department or other government agencies to transport carcasses to address disease investigation or management needs.

#### **Recommended language of amendment:**

4VAC15-90-293. Unauthorized Cervid Parts, Excretions, and Carcass Importation, Movement, Possession, and Use.

A. For the purposes of this section and in <u>4VAC15-40-285</u> and <u>4VAC15-90-294</u>:

"Cervid" means any member of the deer family Cervidae, including but not limited to white-tailed deer, fallow deer, sika deer, elk, and reindeer.

B. For the purpose of this section:

"Import" means to transport any carcass or carcass parts, other than those outlined in subsection C, into the Commonwealth in such a manner that the carcass or carcass parts are removed from their place of storage within a vehicle or other conveyance and placed or deposited in the Commonwealth. Further, deer harvested on properties which span the Commonwealth's boundary with an adjoining state shall not be considered imported.

B.C. No person shall import or possess any carcass or part of a carcass of any member of the family Cervidae (deer) originating from an enclosure intended to confine deer or elk or from any area designated by the department as a carcass restriction zone outside of the Commonwealth, except that the following carcass parts may be imported and possessed:

- 1. Boned-out meat that is cut and wrapped;
- 2. Quarters or other portions of meat with no part of the spinal column or skull attached;
- 3. Hides or capes with no skull attached;
- 4. Clean (no meat or tissue attached) skulls or skull plates with or without antlers attached;
- 5. Antlers (with no meat or tissue attached);
- 6. Upper canine teeth (buglers, whistlers, or ivories); and
- 7. Finished taxidermy products.

A legible label shall be affixed to packages or containers containing the allowed carcass parts bearing the following information: the species of animal, the state or province from where the animal originated, and the name and address of the person who <u>either</u> killed or <u>owned the animal possesses the allowed parts in Virginia</u>.

C.D. Any person who imports into Virginia any deer carcass or parts described in subsection A of this section and is notified that the animal has tested positive for Chronic Wasting Disease must report the test results to the department within 72 hours of receiving the notification. In order to facilitate the proper disposal of any infected material, the department may take into possession any imported carcass or carcass part of an animal if the animal has tested positive for Chronic Wasting Disease.

D.E. No person shall transport any carcass or part of a carcass of any cervid out of any area designated by the department as a disease containment management area, except that the carcass parts enumerated in subsection BC of this section may be transported, and carcasses or parts may be transported directly to

locations designated by the department, provided that such carcasses or parts are transported without unnecessary delay and secured within a vehicle or vehicles during transit. Provisions of this section shall not apply to employees of the department or another government agency, or their designees, working in an official disease investigation or management capacity.

44 45 46

47

48

41

42

43

**E.F.** No person shall for the purposes of taking or attempting to take, attracting, or scouting any wild animal in Virginia possess or use any substance or material that contains or purports to contain any excretion collected from a cervid, including feces, urine, blood, gland oil, or other bodily fluid

.

#### **Rationale:**

The intent of this recommendation is to prevent cervid carcasses infected with Chronic Wasting Disease (CWD) from being imported into Virginia from states that are unaware that the disease is present within their borders. Recent events in several states suggest that CWD may be present on the landscape for many years before detection. With no import restrictions in place for states that have not detected the disease, Virginia is vulnerable to the potential importation of contaminated carcasses into areas of the Commonwealth not yet affected by CWD. The risk of importing a potentially infected cervid from a state that has not diagnosed CWD is substantial, as 24 states and seven Canadian provinces have not yet documented the disease within their borders. At least nine states and three Canadian provinces have already adopted a similar total carcass importation ban.

The recommendation also addresses the fact that a hunter who harvests a cervid in another state may choose not to keep all of the parts and may not even live in Virginia. Allowing the individual in Virginia who possesses the parts or venison to record his or her name on the packages allows for easy trace back and reduces confusion as to who the "owner" of the cervid parts may be.

Several other regulations, including 4VAC15-20-220 and 4VAC15-90-294, refer to "areas designated by the department for disease management" and the "delineation of wildlife management......areas". The replacement of "disease containment area" with "disease management area" provides more consistent language between the various regulations that pertain to cervid diseases. These other regulations also refer to both disease "investigation" and disease "management" actions; therefore, broadening the capacities for employees of the department, other government agencies, or their designees to transport carcasses is appropriate. In some cases, local and state agencies contract with the private sector (e.g., solid waste transport, road-kill removal), necessitating the addition of "designees" to the list of individuals able to transport carcasses to address disease management needs.

# **BEAR**

# 4VAC15-50-11. Game: Bear: Open Season; Generally.

# **Summary:**

The recommendation will (i) add the 3- day early open season to the counties of Albemarle and Frederick, (ii) add the 3-day early season to Amherst, Bedford and Nelson counties, (iii) remove references to Augusta County north and south of US 250, (iv) add two weeks of open season to 35 counties in south-central and eastern Virginia, (v) add two weeks of open season to 11 counties or portions thereof in southwestern Virginia south of I-81, (vi) add one week of open season to 7 counties or portions thereof in southwestern Virginia north of I-81, and (vii) extend the duration of bear hunting within incorporated cities and allow towns to have the same season.

# **Recommended language of amendment:**

# 4VAC15-50-11. Open Season; Generally.

A. It shall be lawful to hunt bears in the following localities, including the cities and towns therein, during the following seasons:

Location	Season			
Accomack County	Closed			
Albemarle County	Monday following the last Saturday in September and for 2 days following; and the Ffourth Monday in November through the first Saturday in January, both dates inclusive.			
Alleghany County	Monday following the last Saturday in September and for 2 days following; and the fourth Monday in November through the first Saturday in January, both dates inclusive.			
Amelia County	Monday nearest December 2 and for <u>519</u> -consecutive hunting-days-following.			
Amherst County	Monday following the last Saturday in September and for 2 days following: and the Ffourth Monday in November through the first Saturday in January, both dates inclusive.			
Appomattox County	Monday nearest December 2 and for <u>519</u> -consecutive hunting-days-following.			
Arlington County	Monday following the last Saturday in September and for 2 days following; and the fourth Monday in November through the first Saturday in January, both dates inclusive.			
Augusta County (North of US-250)	Monday following the last Saturday in September and for 2 days following; and the fourth Monday in November through the first Saturday in January, both dates inclusive.			
Augusta County (South of US-250)	Monday following the last Saturday in September and for 2 days following; and the fourth Monday in November through the first Saturday in January, both dates inclusive.			
Bath County	Monday following the last Saturday in September and for 2 days following; and the fourth Monday in November through the first Saturday in January, both dates inclusive.			
Bedford County	Monday following the last Saturday in September and for 2 days following:  and the Ffourth Monday in November through the first Saturday in January, both dates inclusive.			

Bland County	Monday following the last Saturday in September and for 2 days following; and the fourth Monday in November through the first Saturday in January, both dates inclusive.				
Botetourt County	Monday following the last Saturday in September and for 2 days following; and the fourth Monday in November through the first Saturday in January, both dates inclusive.				
Brunswick County	Monday nearest December 2 and for 519-consecutive hunting-days-following.				
Buchanan County	Monday following the last Saturday in September and for 2 days following; and the <u>first fourth</u> Monday in <u>December November</u> through the first Saturday in January, both dates inclusive.				
Buckingham County	Monday nearest December 2 and for <u>519</u> -consecutive hunting days following.				
Campbell County	Monday nearest December 2 and for <u>519</u> -consecutive hunting days following.				
Caroline County	Fourth Monday in November through the first Saturday in January, both dates inclusive.				
Carroll County	First Monday in nearest December 2 and for 19 days following through the first Saturday in January, both dates inclusive.				
Charles City County	Monday nearest December 2 and for <u>519</u> -consecutive hunting days following.				
Charlotte County	Monday nearest December 2 and for <u>519</u> -consecutive hunting days following.				
Chesapeake (City of)	October 1 through the first Saturday in January, both dates inclusive.				
Chesterfield County	Fourth Monday in November through the first Saturday in January, both dates inclusive.				
Clarke County	Monday following the last Saturday in September and for 2 days following; and the fourth Monday in November through the first Saturday in January, both dates inclusive.				
Craig County	Monday following the last Saturday in September and for 2 days following; and the fourth Monday in November through the first Saturday in January, both dates inclusive.				
Culpeper County	Fourth Monday in November through the first Saturday in January, both dates inclusive.				
Cumberland County	Monday nearest December 2 and for <u>519</u> -consecutive hunting-days following.				
Dickenson County	Monday following the last Saturday in September and for 2 days following; and the <u>first-fourth</u> Monday in <u>December-November</u> through the first Saturday in January, both dates inclusive.				
Dinwiddie County	Monday nearest December 2 and for <u>519</u> -consecutive hunting days following.				
Essex County	Monday nearest December 2 and for <u>519</u> -consecutive hunting-days following.				
Fairfax County	Monday following the last Saturday in September and for 2 days following; and the fourth Monday in November through the first Saturday in January, both dates inclusive.				
Fauquier County	Monday following the last Saturday in September and for 2 days following; and the fourth Monday in November through the first Saturday in January, both dates inclusive.				
Floyd County	First Monday in nearest December 2 and for 19 days following through the first Saturday in January, both dates inclusive.				
Fluvanna County	Fourth Monday in November through the first Saturday in January, both dates inclusive.				
Franklin County	First Monday in nearest December 2 and for 19 days following through the first Saturday in January, both dates inclusive.				

Frederick County	Monday following the last Saturday in September and for 2 days following: and the Ffourth Monday in November through the first Saturday in January, both dates inclusive.				
Giles County	Monday following the last Saturday in September and for 2 days following; and the fourth Monday in November through the first Saturday in January, both dates inclusive.				
Gloucester County	Monday nearest December 2 and for 519-consecutive hunting days following.				
Goochland County	Fourth Monday in November through the first Saturday in January, both dates inclusive.				
Grayson County	First Monday in <u>nearest</u> December 2 and for 19 days following through the first Saturday in January, both dates inclusive.				
Greene County	Monday following the last Saturday in September and for 2 days following; and the fourth Monday in November through the first Saturday in January, both dates inclusive.				
Greensville County	Monday nearest December 2 and for 519 consecutive hunting days following.				
Halifax County	Monday nearest December 2 and for 519 consecutive hunting days following.				
Hanover County	Fourth Monday in November through the first Saturday in January, both dates inclusive.				
Henrico County	Fourth Monday in November through the first Saturday in January, both dates inclusive.				
Henry County	First Monday in nearest December 2 and for 19 days following through the first Saturday in January, both dates inclusive.				
Highland County	Monday following the last Saturday in September and for 2 days following; and the fourth Monday in November through the first Saturday in January, both dates inclusive.				
Isle of Wight County	Monday nearest December 2 and for <u>519</u> -consecutive hunting days following.				
James City County	Monday nearest December 2 and for <u>519 consecutive hunting</u> days following.				
King and Queen County	Monday nearest December 2 and for <u>519</u> -consecutive hunting days following.				
King George County	Monday nearest December 2 and for <u>519</u> consecutive hunting days following.				
King William County	Monday nearest December 2 and for <u>519</u> -consecutive hunting days following.				
Lancaster County	Monday nearest December 2 and for 519-consecutive hunting days following.				
Lee County	Monday following the last Saturday in September and for 2 days following; and the first_fourth Monday in December_November through the first Saturday in January, both dates inclusive.				
Loudoun County	Monday following the last Saturday in September and for 2 days following; and the fourth Monday in November through the first Saturday in January, both dates inclusive.				
Louisa County	Fourth Monday in November through the first Saturday in January, both dates inclusive.				
Lunenburg County	Monday nearest December 2 and for 519 consecutive hunting days following.				
Madison County	Monday following the last Saturday in September and for 2 days following; and the fourth Monday in November through the first Saturday in January, both dates inclusive.				
Mathews County	Monday nearest December 2 and for 519 consecutive hunting days following.				
Mecklenburg County	Monday nearest December 2 and for 519 consecutive hunting days following.				
Middlesex County	Monday nearest December 2 and for <u>519 consecutive hunting</u> days following.				
Montgomery County (southeast of I-81)	First Monday in nearest December 2 and for 19 days following through the first Saturday in January, both dates inclusive.				

Montgomery County (northwest of I-81)	Monday following the last Saturday in September and for 2 days following; and the fourth Monday in November through the first Saturday in January, both dates inclusive.				
Nelson County	Monday following the last Saturday in September and for 2 days following; and the Ffourth Monday in November through the first Saturday in January, both dates inclusive.				
New Kent County	Monday nearest December 2 and for <u>519</u> -consecutive hunting days following.				
Northampton County	Closed				
Northumberland County	Monday nearest December 2 and for 519 consecutive hunting days following.				
Nottoway County	Monday nearest December 2 and for 519 consecutive hunting days following.				
Orange County	Fourth Monday in November through the first Saturday in January, both dates inclusive.				
Page County	Monday following the last Saturday in September and for 2 days following; and the fourth Monday in November through the first Saturday in January, both dates inclusive.				
Patrick County	First Monday in nearest December 2 and for 19 days following through the first Saturday in January, both dates inclusive.				
Pittsylvania County	Monday nearest December 2 and for <u>519</u> -consecutive hunting days following.				
Powhatan County	Fourth Monday in November through the first Saturday in January, both dates inclusive.				
Prince Edward County	Monday nearest December 2 and for 519 consecutive hunting days following.				
Prince George County	Monday nearest December 2 and for 519 consecutive hunting days following.				
Prince William County	Monday following the last Saturday in September and for 2 days following; and the fourth Monday in November through the first Saturday in January, both dates inclusive.				
Pulaski County (southeast of I-81)	First Monday in nearest December 2 and for 19 days following through the first Saturday in January, both dates inclusive.				
Pulaski County (northwest of I-81)	Monday following the last Saturday in September and for 2 days following; and the fourth Monday in November through the first Saturday in January, both dates inclusive.				
Rappahannock County	Monday following the last Saturday in September and for 2 days following; and the fourth Monday in November through the first Saturday in January, both dates inclusive.				
Richmond County	Monday nearest December 2 and for 519 consecutive hunting days following.				
Roanoke County	Monday following the last Saturday in September and for 2 days following; and the fourth Monday in November through the first Saturday in January, both dates inclusive.				
Rockbridge County	Monday following the last Saturday in September and for 2 days following; and the fourth Monday in November through the first Saturday in January, both dates inclusive.				
Rockingham County	Monday following the last Saturday in September and for 2 days following; and the fourth Monday in November through the first Saturday in January, both dates inclusive.				
Russell County (except on the Channels State Forest and Clinch Mountain WMA)	Monday following the last Saturday in September and for 2 days following; and the first Monday in December through the first Saturday in January, both dates inclusive.				

Russell County (on the Channels State Forest and Clinch Mountain WMA)	Monday following the last Saturday in September and for 2 days following; and the fourth Monday in November through the first Saturday in January, both dates inclusive.			
Scott County	Monday following the last Saturday in September and for 2 days following; and the <u>first fourth</u> Monday in <u>December November</u> through the first Saturday in January, both dates inclusive.			
Shenandoah County	Monday following the last Saturday in September and for 2 days following; and the fourth Monday in November through the first Saturday in January, both dates inclusive.			
Smyth County (southeast of I-81)	First Monday in nearest December 2 and for 19 days following through the first Saturday in January, both dates inclusive.			
Smyth County (northwest of I-81)	Monday following the last Saturday in September and for 2 days following; and the fourth Monday in November through the first Saturday in January, both dates inclusive.			
Southampton County	Monday nearest December 2 and for $\frac{519}{\text{consecutive hunting}}$ days following.			
Spotsylvania County	Fourth Monday in November through the first Saturday in January, both dates inclusive.			
Stafford County	Monday following the last Saturday in September and for 2 days following; and the fourth Monday in November through the first Saturday in January, both dates inclusive.			
Suffolk (City of)	October 1 through the first Saturday in January, both dates inclusive.			
Surry County	Monday nearest December 2 and for 519 consecutive hunting days following.			
Sussex County	Monday nearest December 2 and for 519-consecutive hunting days following.			
Tazewell County	Monday following the last Saturday in September and for 2 days following; and the fourth Monday in November through the first Saturday in January, both dates inclusive.			
Virginia Beach (City of)	October 1 through the first Saturday in January, both dates inclusive.			
Warren County	Monday following the last Saturday in September and for 2 days following; and the fourth Monday in November through the first Saturday in January, both dates inclusive.			
Washington County (southeast of I-81)	First Monday in nearest December 2 and for 19 days following through the first Saturday in January, both dates inclusive.			
Washington County (northwest of I-81-and east of Route 19)	Monday following the last Saturday in September and for 2 days following; and the first fourth Monday in December November through the first Saturday in January, both dates inclusive.			
Washington County (northwest of I-81 and west of Route 19)	Monday following the last Saturday in September and for 2 days following; and the first Monday in December and for 19 days following.			
Westmoreland County	Monday nearest December 2 and for <u>519</u> -consecutive hunting days following.			
Wise County	Monday following the last Saturday in September and for 2 days following; and the <u>first fourth</u> Monday in <u>December November</u> through the first Saturday in January, both dates inclusive.			
Wythe County (southeast of I-81)	First Monday in nearest December 2 and for 19 days following through the first Saturday in January, both dates inclusive.			
Wythe County (northwest of I-81)	Monday following the last Saturday in September and for 2 days following; and the fourth Monday in November through the first Saturday in January, both dates inclusive.			
York County	Monday nearest December 2 and for <u>519</u> -consecutive hunting days following.			

- 7 B. Except as provided in the subsection A of this section, bears may be hunted from the first-Saturday
- 8 prior to the fourth Monday in November October through the first Saturday in January, both dates
- 9 inclusive, within the incorporated limits of any town or city that allows bear hunting.

#### **Rationale:**

The current status and management objectives for black bear populations support step-wise approaches to increasing bear harvest in several bear management zones, even in some areas with current objectives to increase populations. Another objective is to provide localized management opportunities for bear-human conflicts in areas like cities and towns. Certain recommendations enhance significant season changes made during the 2017 regulation amendment cycle to help address human-bear conflicts and bring about measured population reductions in areas primarily west of the Blue Ridge. Increased harvest in other areas is also warranted to allow for increased hunter opportunity while meeting cultural carrying capacity (CCC) objectives and simplifying seasons for hunter convenience.

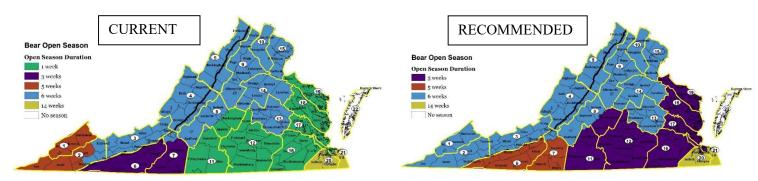
Specific rationale for recommended regulatory amendments are as follows:

- (i) In 2017, the Board approved the 3 day early open season to meet new population objectives in the western part of Virginia, including the counties of Albemarle and Frederick. These two counties were inadvertently left off the list sent to the registrar. This recommended change would remedy that omission.
- (ii) Amherst, Bedford and Nelson (Zone 8) are no longer meeting bear population objectives and require an additional conservative season. Adding the 3-day season would simplify the boundaries and seasons for hunters by making the early season contiguous in the traditional western bear hunting counties.
- (iii) This administrative change would combine Augusta County north and south of US 250 in the table since there is no difference in open season between the two sections of the county.
- (iv) Adding two weeks of open season to 35 counties in south-central and eastern Virginia would continue to meet objectives in the Black Bear Management Plan while providing additional recreational opportunities for all types of hunters/hunting methods. There in interest among hunters in these areas for more opportunity during the general firearms season, and fortunately, few conflicts have been reported. The addition of bear hounds has caused few issues in the field because deer hounds are already being used concurrently during the general firearms deer season. Concurrent deer and bear firearms seasons allow opportunistic hunters the ability to harvest a bear and would provide all types of hunters (hound and still) a longer period to hunt. On the other hand, the recommended increase is modest enough that an inordinate number of female bears will not be harvested, which could jeopardize attainment of population objectives in these zones. Extending the general firearms season, instead of earlier seasons such as muzzleloader season, would more appropriately meet CCC objectives by protecting some sows from harvest since they will have already denned. The muzzleloader season has greater potential population impacts due to the greater number of female bears harvested by early season hunters. This high female bear harvest, compounded with the likely influx of additional hunters from other areas of the state to participate in this muzzleloader season, would result in a greater mortality rate than can be justified under bear population objectives in these areas.
- (v) Adding two weeks of open season to 11 counties or portions thereof in Southwest Virginia south of I-81 will help meet population objectives set in the 2012-2021 Black Bear Management Plan. These populations are currently increasing at a moderate rate and require increased harvest in order to meet current CCC objectives.
- (vi) Bear populations in Zone 1 are among the fastest growing in Virginia. Attempts to stabilize these populations have been added incrementally. One week of open season would likely meet

bear population objectives in Zone 1, and a portion of Zone 2 would be included to create uniformity in seasons in the region. Zone 2 already has the 3-day early firearms season, so this new recommendation would create uniform seasons in western Virginia. Adding these two weeks would standardize the season in the north of I-81 portion of Washington and Russell Counties so there would be no need to maintain two north of I-81 sections of the counties in the table.

(vii) For many years, a full-length open season has been available in incorporated cities regardless of the season in the surrounding county(ies). Because of increasing human-bear conflict issues in both incorporated towns and cities throughout Virginia, this recommendation would extend the length of time bear hunting is allowed within cities and also make the same season available to towns. This regulation will not supersede local ordinances with respect to hunting or use of weapons.

Open Season recommendation maps:



## 4VAC15-50-12. Game: Bear: Youth and Apprentice Hunter Bear Hunting Weekend.

#### **Summary:**

The recommendation is to correct a boundary line that was improperly recorded in the 2017 regulation amendment.

# **Recommended language of amendment:**

# 4VAC15-50-12. Youth and Apprentice Hunter Bear Hunting Weekend.

1 2 3

- It shall be lawful for hunters 15 years of age and under and holders of a valid apprentice hunting license,
- 4 when in compliance with all applicable laws and license requirements, to hunt bears on the second
- 5 Saturday in October and the following calendar day when accompanied and directly supervised by an
- 6 adult who has a valid Virginia hunting license on his person or is exempt from purchasing a hunting
- 7 license. Adult hunters accompanying youth or apprentice bear hunters on this weekend may not carry or
- 8 discharge weapons. Bear bag limit, weight limits, and all other take restrictions specifically provided in
- 9 the sections appearing in this chapter apply to this youth weekend. Bear hunting with dogs is prohibited in
- the counties of Accomack, Campbell (west of Norfolk Southern Railroad), Fairfax, Grayson (east west of
- Route 16), Henry, Loudoun, Northampton, Patrick, Pittsylvania (west of Norfolk Southern Railroad),
- Roanoke (south of Interstate 81), Smyth (south of Interstate 81 and east west of Route 16), Washington
- 13 (south of Interstate 81), and in the city of Lynchburg; and on Amelia, Chester F. Phelps, G. Richard
- 14 Thompson, and Pettigrew Wildlife Management Areas. Tracking dogs as described in § 29.1-516.1 of the
- 15 Code of Virginia may be used.

# **Rationale:**

In a previous regulation cycle, when certain counties were excluded from hound use during the youth and apprentice bear hunting weekend at a final Board meeting, the boundaries for Grayson and Smyth were drawn to exclude the heavily used portions of Mount Rogers recreation area. These boundaries were drawn to match the boundaries for hound training season. However, the language submitted to the registrar was misinterpreted to mean hounds were allowed in areas where hounds were actually prohibited. This recommendation makes no functional changes to the boundaries for excluding hounds during this season as this is how the season has been represented in the hunting digest for four years.

## 4VAC15-50-71. Game: Bear: Muzzleloading Gun Hunting.

#### **Summary:**

The recommendation is to update the definition of a muzzleloader to current technological standards.

# **Recommended language of amendment:**

# 4VAC15-50-71. Muzzleloading Gun Hunting.

2 3 4

1

A. It shall be lawful to hunt bears during the special muzzleloading season with muzzleloading guns from the Saturday prior to the second Monday in November through the Friday prior to the third Monday in November, both dates inclusive, except in the Cities of Chesapeake, Suffolk, and Virginia Beach.

5 6 7

B. It shall be unlawful to hunt bear with dogs during any special season for hunting with muzzleloading guns, except that tracking dogs as defined in § 29.1-516.1 of the Code of Virginia may be used.

8 9 10

11

12

C. A muzzleloading gun, for the purpose of this section, means a single shot weapon, .45 caliber or larger, firing a single projectile or sabot (with a .38 .35 caliber or larger projectile) of the same caliber loaded from the muzzle of the weapon and propelled by at least 50 grains of black powder (or black powder equivalent or smokeless powder).

13 14

D. It shall be unlawful to have in immediate possession any firearm other than a muzzleloading gun while hunting with a muzzleloading gun in a special muzzleloading season.

# Rationale:

In 2017, the minimum size for muzzleloading rifle saboted projectiles for deer hunting was changed from .38 caliber or larger to .35 caliber or larger. This change was made because certain bullets used in .38 caliber muzzleloaders actually measure 0.358 in diameter. Due to an oversight, bear muzzleloader requirements were not updated at that time. Staff recommends removing the minimum bore size for muzzleloaders, while retaining the minimum .35 caliber projectile size for deer and bear. This will allow those with muzzleloading weapons to fire the same projectiles, though from a smaller bore size if they so choose.

Further, either smokeless or black powder is currently allowed for muzzleloader hunting. The existing minimum of 50 grains of powder is logical for those using black powder, but smokeless powder is a more powerful propellant; depending on the type of smokeless powder, as little as 10-15 grains can propel a projectile to kill big game in an ethical manner. A realistic minimum requirement for smokeless powders would be difficult to determine, since there exist vast differences in burn rate and applicable charges among smokeless powders, and requiring a specific minimum charge could be dangerous when used with the wrong type of powder, especially smokeless.

## 4VAC15-50-81. Game: Bear: Validating Tags and Checking Bear by Licensee or Permittee.

#### **Summary:**

This recommendation would allow an option for a licensed hunter or permittee to check bears electronically while still requiring the necessary biological samples to be submitted.

#### **Recommended language of amendment:**

4VAC15-50-81. Validating Tags, and Checking Bear and Tooth Submission by Licensee or Permittee.

A. Any person killing a bear shall, before removing the carcass from the place of kill, validate an appropriate tag on their special license for hunting bear or special permit by completely removing the designated notch area from the tag. Place of kill shall be defined as the location where the animal is first reduced to possession. It shall be unlawful for any person to validate (notch) a bear tag from any special license for hunting bear or special permit prior to the killing of a bear. A bear tag that is mistakenly validated (notched) prior to the killing of a bear must be immediately voided by the licensee or permittee by writing, in ink, the word "VOID" on the line provided on the license tag.

B. Upon killing a bear and validating (notching) a license tag or special permit, as provided in subsection A of this section, the licensee shall, upon vehicle transport of the carcass or at the conclusion of legal hunting hours, whichever occurs first, and without unnecessary delay, present the carcass and validated (notched) license tag or special permit to an authorized bear checking station or to an appropriate representative of the department in the county or adjoining county in which the bear was killed or report the kill through the department's automated harvest reporting system. At such time, the person checking or reporting the carcass will be given a black bear check card furnished by the department or a confirmation number from the automated reporting system. The successful hunter shall then immediately record the game check card number or confirmation number, in ink, on the line provided on the tag that was validated (notched) in the field. If checked at an authorized bear check station, the black bear check card must be kept in possession with the carcass until the carcass is processed. If the carcass is left unattended, the bear check card must be securely attached to the carcass. If the kill is reported using the automated harvest reporting system, no check card is required as long as the hunter who killed the animal is in possession of the carcass. If the automated harvest reported carcass is left unattended or transferred to the possession of another individual, written documentation including the successful hunter's full name, the date the animal was killed, and the confirmation number must be created and kept in possession with the carcass until the carcass is processed. If the carcass is left unattended, this written documentation must be securely attached to the carcass. Processed carcass parts of a bear killed legally in Virginia may be transported; however, upon request of any authorized law-enforcement officer, sufficient verbal or written information necessary to properly establish legal possession must be furnished immediately.

C. If the carcass is checked at a bear check station, upon presentation of the carcass and validated (notched) license tag or special permit to the bear checking station, the licensee shall surrender or allow to be removed one premolar tooth from the carcass. At such time, the person checking the carcass will be given a game check card. The successful hunter shall then immediately record the game check card number, in ink, on the line provided adjacent to the license tag that was validated (notched) in the field. The game check card must be kept in possession with the carcass until the carcass is processed. If the carcass is left unattended, the game check card must be securely attached to the carcass. If the kill is reported through the department's automated harvest reporting system, a premolar must be removed by the hunter immediately after reporting the kill. The premolar shall be placed in an envelope furnished by the department and labeled with the hunter's full name, check confirmation number, date of kill and the

sex of the harvested bear. This envelope with premolar and accompanying information must be mailed or delivered to the department no later than 14 days after the close of the bear harvest season.

45 46 B. D. It shall be unlawful for any person to destroy the identity of the (sex) of any bear killed unless and 47 until the license tag or special permit is validated (notched) and checked as required by this section. 48 Successful bear hunters are allowed to dismember the carcass to pack it out from the place of kill, after an 49 appropriate license tag has been validated (notched) as required above in subsection A of this section, as 50 long as they do not destroy the identity of the sex of the animal remains identifiable and all the parts of 51 the carcass are present when the bear is checked at an authorized bear checking station or reported 52 through the automated harvest reporting system. Any bear found in the possession of any person without 53 a validated (notched) license tag or documentation that the bear has been checked at an authorized bear 54 checking station or automated harvest system as required by this section shall be forfeited to the 55

# Commonwealth to be disposed of as provided by law.

# Rationale

43

44

Since 1947, data collected through the DGIF's big game check station system have been the cornerstone of Virginia's bear, deer, and turkey management programs. This system has allowed DGIF to effectively monitor annual big game harvests on a county basis for over 60 years. By regulation, successful bear hunters are required to "tag" every harvested bear at the place of kill and subsequently check it at a check station to receive an official game check card. Information regarding the animal's sex, date of kill, weapon, and county of kill is recorded. Prior to 1991, all check stations (~1,500) were also authorized to check bears. To ensure additional quality in bear harvest data, regulation changes for the 1991 bear hunting season designated about 60 special bear checking stations. In addition to recording the usual harvest data (e.g., sex, weapon, location), these volunteer bear check stations also record whether bear hounds were used, extract a small premolar tooth for age determination, attach a special harvest seal to the carcass, and determine presence of ear tags or lip tattoos (indicative of previous capture for research or relocation in conflict situations). Today, more than 140 bear check stations are maintained throughout Virginia, and a tooth is collected from more than 95% of harvested bears. The age information resulting from the premolar provides key data for population reconstruction and is also of interest to hunters. Along with harvest trends, population reconstruction provides an index of both statewide and regional population changes.

Beginning in 2004, a telephone-checking option was introduced to supplement the traditional check station system for deer and spring turkeys. The proportion of the deer harvest reported electronically via phone, internet, and the mobile app has grown from 44% in 2004 to 85% in 2018. To maintain the integrity of data collected at special bear check stations (especially collection of teeth for aging), checking bears by telephone was not permitted. Due to technological advances, it is now possible to make the bear harvest checking procedure more convenient for hunters while ensuring the continued collection of sufficient biological and hunter data necessary for management decisions.

# 4VAC15-50-91. Game: Bear: Checking Bear by Persons Exempt from License Requirements or Holding a License Authorization Number.

#### **Summary:**

This recommendation would allow an option for a person exempt from license requirements or holding a license authorization number to check bears electronically while still requiring the necessary biological samples to be submitted.

#### **Recommended language of amendment:**

4VAC15-50-91. Checking Bear <u>and Tooth Submission</u> by Persons Exempt from License Requirements or Holding a License Authorization Number.

2 3 4

5

6

7

8

9

10

11 12

13

14

15

16

17

18 19

20

21

22

23

24

1

A. Upon killing a bear, any person (i) exempt from license requirements as prescribed in § 29.1-301 of the Code of Virginia, or (ii) issued a complimentary license as prescribed in § 29.1-339, or (iii) the holder of holding a permanent license issued pursuant to § 29.1-301 E, or (iv) the holder of holding a Virginia license authorization number issued by a telephone or electronic media agent pursuant to § 29.1-327 B of the Code of Virginia shall, upon vehicle transport of the carcass or at the conclusion of legal hunting hours, whichever occurs first, and without unnecessary delay, present the carcass to an authorized bear checking station or to any appropriate representative of the department in the county or adjoining county in which the bear was killed, or report the kill through the department's automated harvest reporting system. At such time, the person checking or reporting the carcass shall be given a black bear check card furnished by the department or a confirmation number from the automated reporting system. If checked at a bear check station, the black bear check card must be kept in possession with the carcass until the carcass is processed. If the carcass is left unattended, the black bear check card must be securely attached to the carcass. If the kill is reported using the automated harvest reporting system, the successful hunter shall immediately create written documentation including the successful hunter's full name, the date the animal was killed and the confirmation number. This written documentation must be kept in possession with the carcass until the carcass is processed. If the automated harvest reported carcass is transferred to the possession of another individual, the written documentation must be transferred with the carcass to the individual and kept in possession with the carcass until the carcass is processed. If the carcass is left unattended, this written documentation must be securely attached to the carcass. Processed carcass parts of a black bear killed legally in Virginia may be transported; however, upon request of any authorized law enforcement officer, sufficient verbal or written information necessary to properly establish legal possession must be furnished immediately.

252627

28

29

30

31 32

33 34

35

B. If the bear is checked at a Upon presentation of the carcass to the bear checking station, the person checking the carcass shall surrender or allow to be removed one premolar tooth from the carcass. At such time, the person checking or reporting the carcass shall be given a game check card furnished by the department. The game check card must be kept in possession with the carcass until the carcass is processed. If the carcass is left unattended, the game check card must be securely attached to the carcass. If the kill is reported through the department's automated harvest reporting system, a premolar must be removed by the hunter immediately after reporting the kill. The premolar shall be placed in an envelope furnished by the department and labeled with the hunter's full name, check confirmation number, date of kill and the sex of the harvested bear. This envelope with premolar and accompanying information must be mailed/delivered to the department no later than 14 days after the close of the bear harvest season.

36 37 38

39

40

41

42

B.C. It shall be unlawful for any person to destroy the identity of the sex of any bear killed until the bear is checked as required by this section. Successful bear hunters are allowed to dismember the carcass to pack it out from the place of kill as long as they do not destroy the identity of the sex and all the parts of the carcass are present when the bear is checked at a big game an authorized bear check station or reported through the automated harvest reporting system. Any bear that has not been checked (via an

- 43 <u>authorized bear check station or the automated harvest system) as required by this section found in the</u>
- 44 possession of any person exempt from license requirements or holding a license authorization number
- shall be forfeited to the Commonwealth to be disposed of as provided by law.

#### Rationale

Since 1947, data collected through the DGIF's big game check station system have been the cornerstone of Virginia's bear, deer, and turkey management programs. This system has allowed DGIF to effectively monitor annual big game harvests on a county basis for over 60 years. By regulation, successful bear hunters are required to "tag" every harvested bear at the place of kill and subsequently check it at a check station to receive an official game check card. Information regarding the animal's sex, date of kill, weapon, and county of kill is recorded. Prior to 1991, all check stations (~1,500) were also authorized to check bears. To ensure additional quality in bear harvest data, regulation changes for the 1991 bear hunting season designated about 60 special bear checking stations. In addition to recording the usual harvest data (e.g., sex, weapon, location), these volunteer bear check stations also record whether bear hounds were used, extract a small premolar tooth for age determination, attach a special harvest seal to the carcass, and determine presence of ear tags or lip tattoos (indicative of previous capture for research or relocation in conflict situations). Today, more than 140 bear check stations are maintained throughout Virginia, and a tooth is collected from more than 95% of harvested bears. The age information resulting from the premolar provides key data for population reconstruction and is also of interest to hunters. Along with harvest trends, population reconstruction provides an index of both statewide and regional population changes.

Beginning in 2004, a telephone-checking option was introduced to supplement the traditional check station system for deer and spring turkeys. The proportion of the deer harvest reported electronically via phone, internet, and the mobile app has grown from 44% in 2004 to 85% in 2018. To maintain the integrity of data collected at special bear check stations (especially collection of teeth for aging), checking bears by telephone was not permitted. Due to technological advances, it is now possible to make the bear harvest checking procedure more convenient for hunters while ensuring the continued collection of sufficient biological and hunter data necessary for management decisions.

#### 4VAC15-50-110. Game: Bear: Use of Dogs in Hunting Bear.

#### **Summary:**

This recommendation would continue to only prohibit use of dogs to hunt bear during the first two weeks of deer season in the event that deer season is lengthened to four weeks in Amherst, Bedford and Nelson counties.

# **Recommended language of amendment:**

# 4VAC15-50-110. Use of Dogs in Hunting Bear.

2 3 4

5

6

7

1

A. It shall be unlawful to use dogs for the hunting of bear during the open season for hunting deer in the counties west of the Blue Ridge Mountains and <u>during the first 16 days of the deer open season</u> in the counties of Amherst (west of Business U.S. 29 from the James River to its intersection with U.S. 29 just south of the town of Amherst continuing north on U.S. 29 to the Tye River), Bedford, and Nelson (west of Route 151); and within the boundaries of the national forests, except that tracking dogs as described in § 29.1-516.1 of the Code of Virginia may be used.

8 9 10

B. It shall be unlawful to use dogs for the hunting of bear during the first 14 days of the open season for hunting deer in the counties of Greene and Madison, except that tracking dogs as described in § 29.1-516.1 of the Code of Virginia may be used.

12 13 14

15

11

- C. It shall be unlawful to use dogs for the hunting of bear during the open season prescribed in <u>4VAC15-50-11</u> in the counties of Campbell (west of Norfolk Southern Railroad), Carroll (east of the New River),
- Fairfax, Floyd, Franklin, Grayson (east of the New River), Henry, Loudoun, Montgomery (south of
- 17 Interstate 81), Patrick, Pittsylvania (west of Norfolk Southern Railroad), Pulaski (south of Interstate 81),
- Roanoke (south of Interstate 81), Wythe (southeast of the New River or that part bounded by Route 21 on
- the west, Interstate 81 on the north, the county line on the east, the New River on the southeast and
- 20 Cripple Creek on the south); in the city of Lynchburg; and on Amelia, Chester F. Phelps, G. Richard
- 21 Thompson, and Pettigrew Wildlife Management Areas, except that tracking dogs as described in § 29.1-
- 516.1 of the Code of Virginia may be used.

#### Rationale

Currently, the use of dogs for bear hunting is prohibited in Amherst, Nelson and Bedford counties during the two-week deer season. If the deer season is lengthened to four weeks in these counties and this regulation is not changed, bear dog hunting would be prohibited for a longer duration (four weeks).

#### 4VAC15-50-120. Game: Bear: Bear hound training season.

#### **Summary:**

The recommendation is to i) change the text to a list of counties and cities where the bear hound training season is allowed and ii) fix an omission made by the registrar in 2017

# **Recommended language of amendment:**

# 4VAC15-50-120. Bear Hound Training Season.

1 2 3

4

5

- A. It shall be lawful to chase black bear with dogs, without capturing or taking, from August 1 through the last Saturday in September, both dates inclusive, in all counties and cities or in the portions in which bear hunting is permitted except in the Counties of Accomack, Amelia, Appomattox, Buckingham,
- 6 Campbell, Caroline, Charles City, Chesterfield, Clarke, Cumberland, Dinwiddie, Essex, Fairfax,
- 7 Fauquier, Fluvanna, Frederick, Gloucester, Goochland, Grayson (west of Route 16), Halifax, Hanover,
- 8 Henrico, Henry, Isle of Wight, James City, King and Queen, King George, King William, Lancaster,
- 9 Loudoun, Louisa, Mathews, Middlesex, New Kent, Northampton, Northumberland, Nottoway, Orange,
- 10 Patrick, Pittsylvania, Powhatan, Prince Edward, Prince George, Prince William, Richmond, Roanoke
- 11 (south of Interstate 81), Smyth (that part south of Interstate 81 and west of Route 16), Southampton,
- 12 Spotsylvania, Stafford, Surry, Sussex, Westmoreland, and York, and in the cities of Hampton, Newport
- 13 News and Norfolk. the counties of Albemarle, Alleghany, Amherst, Augusta, Bath, Bedford, Bland,
- 14 Botetourt, Brunswick, Buchanan, Carroll, Charlotte, Craig, Culpeper, Dickenson, Floyd, Franklin, Giles,
- 15 Grayson (east of Route 16), Greene, Greensville, Highland, Lee, Lunenburg, Madison, Mecklenburg,
- Montgomery, Nelson, Page, Pulaski, Rappahannock, Roanoke (west of I-81), Rockbridge, Rockingham,
- Russell, Scott, Shenandoah, Smyth (except for the part southeast of I-81 and west of State Route 16),
- 18 Tazewell, Warren, Washington (northwest of I-81), Wise, and Wythe and the cities of Chesapeake,
- 19 Suffolk, and Virginia Beach.

20 21

- B. It shall be lawful to chase black bear with dogs, without capturing or taking, from the Saturday prior to the third Monday in November and for 14 days following, both dates inclusive, in the Counties of
- 23 Amelia, Appomattox, Buckingham, Brunswick, Campbell (east of the Norfolk Southern Railroad),
- 24 Charles City, Charlotte, Cumberland, Essex, Gloucester, Greensville, Halifax, Isle of Wight, James City,
- King and Queen, King George, King William, Lancaster, Lunenburg, Mathews, Mecklenburg, Middlesex,
- New Kent, Northumberland, Nottoway, Pittsylvania (east of the Norfolk Southern Railroad), Prince
- Edward, Prince George, Richmond, Southampton, Surry, Sussex, Westmoreland, and York.

28

- 29 C. It shall be unlawful to have in possession a firearm, bow, crossbow, or any weapon capable of taking a
- 30 black bear while participating in the bear hound training season. The meaning of "possession" for the
- 31 purpose of this section shall include having a firearm, bow, crossbow, or any weapon capable of taking a
- 32 black bear in or on one's person, vehicle, or conveyance.

# **Rationale:**

No changes are being recommended to hound training areas. When first established, bear hound training season was only allowed in counties where bear hunting was permitted in a limited portion of Virginia. Over time, the entire Commonwealth was opened to bear hunting and more localities were included in training season. This change will alleviate confusion and simplify the text of the regulation. This recommendation would change section A to define where training is allowed instead of where it is not allowed, similar to the way section B is written. Further, when hound training was expanded south of I-81 in 2015, a part of Washington County was excluded and submitted in the regulation packet as an exception but was not included in the official regulation language by the registrar. Washington County south of I-81 has never had a training season and the county has been excluded in the hunting and trapping digest since 2015.

# TURKEY

# 4VAC15-240-10. Game: Turkey: Fall Season; generally.

#### **Summary**:

2

The recommendation is to i) open the fall season one week earlier, ii) add the Wednesday before Thanksgiving to the fall season, and iii) expand the fall season in five counties on the Northern Neck.

# **Recommended language of amendment:**

- 1 4 VAC 15-240-10. Game: Turkey: Open Season; Generally.
- 3 Except as otherwise specifically provided in the sections appearing in this chapter, it shall be lawful to
- 4 hunt turkeys from 14 days immediately before the Saturday prior to the last first Monday in October
- 5 November and for 13 days following; on Thanksgiving Day and the day before; on the Monday nearest
- 6 December 2 through the last Saturday in December, both dates inclusive; and on the second Saturday in
- 7 January and for 14 days following.

#### **Rationale:**

Opening the fall season one week earlier is recommended to address turkey hunter preferences and Law Enforcement concerns. Currently, the second week of the early season overlaps the early deer muzzleloader season. Via the hunter survey, turkey hunters have expressed a preference to separate the early portion of the fall turkey season from the deer muzzleloader season due to safety concerns; they typically hunt with camouflage and mimic turkey calls. Currently, many turkey hunters who use dogs choose to miss a key week of the season due to concerns about their dogs' safety. Separating the seasons may increase effort/interest in fall hunting by traditional turkey hunters, which has been declining. Law Enforcement officers in southwestern Virginia recommend the separation of the fall turkey season and the early deer muzzleloader season to reduce the opportunity for illegally taking deer with a rifle (which are legal to carry while turkey hunting) and reporting them as muzzleloader harvests.

To amend the loss of opportunistic fall turkey hunting by separating the early fall turkey and early deer muzzleloader season, staff recommends adding another day of fall hunting immediately before Thanksgiving. The Wild Turkey Management Plan directs the Department to maintain opportunities for deer hunters to take turkeys. The Department continues to receive requests for more turkey hunting around Thanksgiving Day.

Finally, this recommendation will add four weeks of fall hunting in five counties on the Northern Neck with very high turkey densities. They include King George, Westmoreland, Richmond, Northumberland, and Lancaster counties. The Department has received many requests for a longer season in these counties and turkey populations can withstand greater harvests. In a separate recommendation (i.e., 4 VAC 15-240-31), these counties will be removed from their current four-week season; therefore, they will fall under this eight-week general fall season, by default. The eight-week format will add two weeks of hunting in December and two weeks in January.

4VAC15-240-20. Game: Turkey: Open Season; Certain Counties and Areas; Saturday Prior to the Last Monday in October and for 13 Days Following, and on Thanksgiving Day.

# **Summary**:

The recommendation is to i) open the fall season one week earlier and ii) remove Warren county from this section.

## **Recommended language of amendment:**

- 4 VAC 15-240-20. Open Season; Certain Counties and Areas; <u>14 days immediately before the</u> Saturday prior to the <u>last first Monday in October November and for 13 days following</u> and on Thanksgiving Day.
- 4 It shall be lawful to hunt turkeys 14 days immediately before the Saturday prior to the last first Monday in
- 5 October November and for 13 days following and on Thanksgiving Day in the counties of Albemarle,
- 6 Alleghany, Augusta, Bath, Greene, Highland, Madison, Page, Orange, and Rockingham and Warren.

# **Rationale:**

3

This recommendation will maintain a uniform opening date for the fall turkey season by opening these 10 counties with the general fall season. The recommended fall season would open one week earlier so it would not overlap the early deer muzzleloader season. As described in the rationale for 4 VAC 15-240-10 above, an earlier season was requested by turkey hunters and Law Enforcement officers.

The shorter fall season (two weeks and Thanksgiving Day) was recommended in 2011 because these 11 counties (including Warren) had stable or declining populations at very low densities. Turkey populations have generally responded positively to the shorter season. Five of 11 are showing population growth. However, turkey populations in six counties are still stable and densities are at very low or low levels (see below). Therefore, we are not recommending a second day of hunting during Thanksgiving Week in these counties.

Our criterion for removing counties from this conservative season is attainment of the statewide average population density (moderate density rating). Warren County now meets this criterion; therefore, we recommend it be moved from this regulation to the new six-week fall season being recommended below (4 VAC 15-240-32). This will provide four additional weeks of fall hunting in Warren County: two weeks in December and two weeks in January.

Status of Counties with Two-Week Fall Season							
		Turkeys Per					
		Sq. Mile	Percent of	Density			
County	Trend	Suitable Habitat	State Average	Index			
Warren	Increasing	0.5	111%	Moderate			
Bath	Increasing	0.36	80%	Low			
Alleghany	Stable	0.33	73%	Low			
Page	Increasing	0.32	71%	Low			
Augusta	Increasing	0.3	67%	Low			
Orange	Increasing	0.29	64%	Low			
Highland	Stable	0.24	53%	Very Low			
Albemarle	Stable	0.23	51%	Very Low			
Madison	Stable	0.21	47%	Very Low			
Rockingham	Stable	0.14	31%	Very Low			
Greene	Stable	0.13	29%	Very Low			
State	Stable	0.45		-			

4VAC15-240-31. Game: Turkey: Open Season; Certain Counties and Areas; the Saturday Prior to the Last Monday in October, and for 13 Days Following, on Thanksgiving Day, and on the Monday Closest to December 2 and for 12 Days Following.

# **Summary:**

The recommendation is to i) open the fall season one week earlier, ii) add the Wednesday before Thanksgiving to the fall season, iii) delete six counties from this regulation, and iv) add four counties to this regulation.

# **Recommended language of amendment:**

- 4 VAC 15-240-31. Open Season; Certain Counties and Areas; <u>14 Days Immediately Before</u> the
- 2 Saturday Prior to the Last First Monday in October November, and for 13 Days Following, on
- 3 Thanksgiving Day and the Day Before, and on the Monday Closest to December 2 and for 12 Days
- 4 Following.

5 6

- It shall be lawful to hunt turkeys on 14 days immediately before the Saturday prior to the last first
- 7 Monday in October November, and for 13 days following on Thanksgiving Day and the day before, and
- 8 on the Monday closest to December 2 and for 12 days following in the counties of Accomack, Amelia,
- 9 Buchanan, Charles City, Dinwiddie, Gloucester, Greensville, Isle of Wight, James City, King George,
- 10 Lancaster, Mathews, Middlesex, New Kent, Northampton, Northumberland, Powhatan, Prince George,
- 11 Richmond, Southampton, Surry, Sussex, Westmoreland, York (except on Camp Peary), and the City of
- 12 Suffolk.

#### **Rationale:**

The recommended fall season would open one week earlier so it would not overlap the early deer muzzleloader season. As described in the rationale for 4 VAC 15-240-10 above, an earlier season was requested by turkey hunters and Law Enforcement officers.

Turkey populations in the Northern Neck region, which includes King George, Westmoreland, Richmond, Northumberland, and Lancaster counties, are among the highest in the state and most are continuing to expand. Many turkey hunters in the region have contacted the Department asking for longer turkey seasons in these counties, some indicating they have limited opportunities to take youth hunters under the current four-week fall season. Removing these five counties from this regulation will automatically place them in the general eight-week fall season. Under the general season, Northern Neck hunters will have four additional weeks of fall hunting: two weeks in December and two weeks in January.

The Wild Turkey Management Plan calls for increasing turkey populations in Amelia, Dinwiddie, Greensville, and Powhatan counties. However, these counties are showing significant long-term population declines. Shortening the fall season from eight to four weeks in these counties should increase survival rates, due to a reduction of hunting mortality, and spur population growth.

The turkey population in Buchanan county is meeting its Turkey Plan objective (stabilize); therefore, staff recommends the fall season be expanded to six weeks (see 4 VAC 15-240-32 below).

4VAC15-240-32 (NEW). Game: Turkey: Open Season; Certain Counties and Areas; 14 Days Immediately Before the Saturday Prior to the First Monday in November; on Thanksgiving Day and the Day Before; December 2 and for 12 Days Following, Both Dates Inclusive; and on the second Saturday in January and for 14 Days Following.

#### **Summary:**

The recommendation is to i) create a new six-week fall season in 28 counties, ii) open the fall season one week earlier, and iii) add the Wednesday before Thanksgiving to the fall season.

#### **Recommended language of amendment:**

- 4 VAC 15-240-32(NEW). Open Season; Certain Counties and Areas; 14 Days Immediately Before the Saturday Prior to the First Monday in November; Thanksgiving Day and the Day Before; on the Monday nearest December 2 and for 12 Days Following, Both Dates Inclusive; and on the second Saturday in January and for 14 Days Following.
- second Saturday in January and for 14 Days Following.
- 6 It shall be lawful to hunt turkeys 14 days immediately before the Saturday prior to the first Monday in
- November; on Thanksgiving Day and the day before; on the Monday nearest December 2 and for 12 days
- 8 <u>following, both dates inclusive; and on the second Saturday in January and for 14 days following in the</u>
- 9 <u>counties of Amherst, Appomattox, Brunswick, Buchanan, Buckingham, Campbell, Charlotte,</u>
- 10 Chesterfield, Cumberland, Floyd, Fluvanna, Frederick, Halifax, Hanover, Henry, Henrico, Goochland,
- Nottoway, Louisa, Lunenburg, Mecklenburg, Patrick, Pittsylvania, Prince Edward, Shenandoah,
- 12 Spotsylvania, Tazewell, and Warren.

#### Rationale:

Turkey populations in 25 of these counties are failing to meet objectives outlined in the Wild Turkey Management Plan. The new recommended season will be six weeks in length, a two-week reduction from the general fall season. Department research has demonstrated that fall hunting mortality can be additive. This reduction is intended to spur turkey population growth in these affected counties.

Turkey populations in Buchanan County are meeting the Turkey Plan objective (stabilize); therefore, staff recommends the fall season be expanded to six weeks. The fall season in Buchanan will be the same as neighboring Tazewell County.

Turkey populations in Warren County have responded positively to the shorter two-week season and have reached moderate levels that exceed the state average. The population is increasing at a significant rate (10% annually). Staff recommends this new six-week turkey season for Warren County.

The turkey population in Cumberland County is meeting its Turkey Plan objective (stable); however, it will be surrounded by four counties in the new six-week season. To simplify regulations, staff recommends that Cumberland County be included in the six-week season.

# 4VAC15-240-51. Game: Turkey: Youth and Apprentice Hunter Fall Turkey Hunting Weekend.

#### **Summary:**

The recommendation is to start the fall youth and apprentice weekend one week earlier.

## **Recommended language of amendment:**

## 4 VAC15-240-51. Youth and Apprentice Hunter Fall Turkey Hunting Weekend

2 3 4

1

- In counties, cities, and areas with a fall turkey season, hunters 15 years of age and under and holders of an apprentice hunting license may hunt turkey on the third second Saturday in October and the following
- 5 calendar day when in compliance with applicable license requirements and when accompanied and
- 6 directly supervised by an adult who has a valid Virginia hunting license on his person or is exempt from
- 7 purchasing a hunting license. Adult hunters accompanying youth hunters or apprentice license holders on
- 8 these days may assist with calling turkey but they shall not carry or discharge weapons. Youth and
- 9 apprentice turkey hunters are limited on this weekend to one turkey per hunter.

#### **Rationale:**

General and other fall turkey seasons are recommended to begin one week earlier. To maintain a featured weekend that does not overlap with the fall seasons for all turkey hunters, staff recommends that the fall youth and apprentice season weekend start one week earlier.

# WATERFOWL

# 4VAC15-260-85 (NEW). Game: Waterfowl and Waterfowl Blinds. Non-riparian blinds adjacent to department-managed properties

# **Summary:**

2

The recommendation is to prohibit non-riparian stationary blinds adjacent to any State Wildlife Management Areas or department-managed properties.

# **Recommended language of amendment:**

- 1 4VAC15-260-85 (NEW). Non-riparian blinds adjacent to department-managed properties.
- 3 Non-riparian stationary waterfowl blinds shall not be licensed or erected on the public waters
- 4 adjacent to any State Wildlife Management Areas or department-managed properties, unless
- 5 otherwise specified in code or regulation, and waterfowl hunting within these areas will be
- 6 permitted only at locations and during times designated by the department. However, non-
- 7 riparian blinds that were properly licensed and erected adjacent to properties the department
- 8 owned or managed on June 30, 2019, are exempt from this regulation, until such time that those
- 9 licenses expire. This section shall not abridge the privileges prescribed for landowners and their
- lessees and permittees in §§ 29.1-344 and 29.1-347 of the Code of Virginia.

# **Rationale:**

This recommendation would establish a standard stationary blind regulation for any new department-owned and managed properties. Existing regulations for several WMAs that are consistent with this recommendation (Chickahominy, Game Farm Marsh, Ragged Island), could be repealed. In addition, other department-managed properties that are not included in any existing regulations (Mattaponi, Goose Pond, Sutton Tract, etc.) would be covered under this recommendation. It would insure that public-hunting opportunities are available adjacent to department-managed properties, and would improve the department's ability to manage hunter access on department properties. Although there is only one currently licensed non-riparian blind that would be in conflict with this recommendation, an exemption has been included for non-riparian stationary blinds that are currently licensed within the riparian zones of existing department-managed properties.

# 4VAC15-260-60. Game: Waterfowl and Waterfowl Blinds: Blinds adjacent to Chickahominy Wildlife Management Area.

# **Summary**

The recommendation is to repeal this regulation

# **Recommended language of the amendment:**

- 1 4VAC15-260-60. Blinds Adjacent to Chickahominy Wildlife Management Area.
- No license shall be issued for stationary waterfowl blinds on Morris Creek and the Chickahominy River in Charles City County adjacent to the Chickahominy Wildlife Management Area.

## **Rationale**

2

Passage of the recommended new regulation, 4VAC15-260-85 (NEW): Non-riparian blinds adjacent to department-managed properties, would make this regulation unnecessary.

# 4VAC15-260-70. Game: Waterfowl and Waterfowl Blinds: Blinds on Game Farm Marsh Wildlife Management Area.

# **Summary**

1

2

The recommendation is to repeal this regulation

# **Recommended language of the amendment:**

- 4VAC15-260-70. Blinds on Game Farm Marsh Wildlife Management Area.
- 3 No stationary waterfowl blinds shall be licensed, and no stationary or floating blind license shall be
- 4 required for hunting waterfowl on the Game Farm Marsh Wildlife Management Area, or in, or on, the
- 5 public waters of the Chickahominy River, north of the New Kent-Charles City County line adjacent
- 6 thereto; provided, however, that this section shall not abridge the privileges prescribed for landowners,
- 7 and their lessees and permittees, in §§ 29.1-344 and 29.1-347 of the Code of Virginia.

#### **Rationale**

Passage of the recommended new regulation, 4VAC15-260-85 (NEW): Non-riparian blinds adjacent to department-managed properties, would make this regulation unnecessary.

# **GENERAL**

# 4VAC15-40-60. Game: In General: Hunting with Dogs or Possession of Weapons in Certain Locations during Closed Season.

#### **Summary:**

The recommendation is to (i) establish a single subsection requiring hunting weapons to be cased or dismantled on all department-owned lands and national forest lands statewide except when hunting seasons are open for game animals and game birds, (ii) replace sections listing the specific types of hunting weapons with the words "hunting weapon", (iii) update the definition of a loaded muzzleloader and (iv) include the definition of a loaded arrowgun.

#### **Recommended language of amendment:**

4VAC15-40-60. Hunting with Dogs or Possession of Weapons in Certain Locations During Closed Season

A. Department-owned lands west of the Blue Ridge Mountains and national forest lands statewide. It shall be unlawful to have in possession a-bow, crossbow, or any firearm or any hunting weapon that is not unloaded and cased or dismantled on all national forest lands statewide and on department-owned lands and on other lands managed by the department under cooperative agreement located in counties west of the Blue Ridge Mountains except during the period when it is lawful to take bear, deer, grouse, pheasant, quail, rabbit, raccoon, squirrel, turkey, or waterfowl, or migratory gamebirds on these lands.

B. Department owned lands east of the Blue Ridge Mountains. It shall be unlawful to have in possession a bow, crossbow, or any firearm that is not unloaded and cased or dismantled on department owned lands and on other lands managed by the department under cooperative agreement located in the counties east of the Blue Ridge Mountains except during the period when it is lawful to take bear, deer, grouse, pheasant, quail, rabbit, raccoon, squirrel, turkey, waterfowl or migratory gamebirds on these lands.

€. B. Certain counties. Except as otherwise provided in 4VAC15-40-70, it shall be unlawful to have either a shotgun or a rifle in one's possession when accompanied by a dog in the daytime in the fields, forests or waters of the counties of Augusta, Clarke, Frederick, Page, Shenandoah and Warren, and in the counties east of the Blue Ridge Mountains, except Patrick, at any time except the periods prescribed by law to hunt game birds and animals.

<u>D.C.</u> Shooting ranges and authorized activities. The provisions of this section shall not prohibit the conduct of any activities authorized by the board or the establishment and operation of archery and shooting ranges on the lands described in subsections A, B and C of this section. The use of firearms; erossbows, and bows or any hunting weapon in such ranges during the closed season period will be restricted to the area within the established range boundaries. Such weapons shall be required to be unloaded and cased or dismantled in all areas other than the range boundaries. The use of firearms; erossbows, or bows any hunting weapon during the closed hunting period in such ranges shall be restricted to target shooting only and no birds or animals shall be molested.

**E.D.** It shall be unlawful to chase with a dog or train dogs on national forest lands or department-owned lands except during authorized hunting, chase, or training seasons that specifically permit these activities on these lands or during raccoon hound field trials on these lands between September 1 and March 31, both dates inclusive, that are sanctioned by bona fide bonafide national kennel clubs and authorized by permits required and issued by the department and/or the U.S. Forest Service.

**F.E.** It shall be unlawful to possess or transport any loaded firearm, or loaded-<u>crossbow hunting weapon</u> in or on any vehicle at any time on national forest lands or department-owned lands.

G. F. The provisions of this section shall not prohibit the possession, transport and use of loaded firearms by employees of the Department of Game and Inland Fisheries while engaged in the performance of their authorized and official duties, nor shall it prohibit possession and transport of loaded concealed handguns where the individual possesses a concealed handgun permit as defined in § 18.2-308 of the Code of Virginia.

H.G. Meaning of "possession" of bow, crossbow, or firearm any hunting weapon and definition of "loaded crossbow", "loaded arrowgun", "loaded muzzleloader" and "loaded firearm." For the purpose of this section, the word "possession" shall include, but not be limited to, having any bow, crossbow, or firearm or weapon used for hunting in or on one's person, vehicle or conveyance. For the purpose of this section, a "loaded firearm" shall be defined as a firearm in which ammunition is chambered or loaded in the magazine or clip when such magazine or clip is engaged or partially engaged in a firearm. The definition of a loaded muzzleloading firearm muzzleloader will include a muzzleloading firearm rifle, pistol or shotgun that is capped, or has a charged pan, or has a primer or battery installed in the firearm muzzleloader. The definition of a "loaded crossbow" is a crossbow that is cocked and has either a bolt or arrow engaged or partially engaged on the shooting rail or track of the crossbow, or with a "trackless crossbow" when the crossbow is cocked and a bolt or arrow is nocked. The definition of a "loaded arrowgun" is an arrowgun that has an arrow or bolt inserted on the arrow rest or barrel. Hunting weapon is any weapon allowable for hunting as defined in § 29.1-519 of the Code of Virginia.

#### Rationale:

The separate sections for lands east and west of the Blue Ridge Mountains were established when the earliest fall hunting seasons began on different dates in each location. The September Canada Goose hunting season now opens statewide on September 1.

Listing individually each type of weapon now allowed for hunting is cumbersome. Using the words hunting weapon improves the flow and readability of the regulation. Weapons legal for hunting are listed in §29.1-519.

Using the word muzzloader instead of muzzleloading firearm is consistent with revised definitions in other regulations and code sections. Adding the definition of a loaded arrowgun is needed now that an arrowgun is a legal hunting weapon..

### 4VAC15-40-270. Game: In General: Sale of Unclaimed Taxidermy Specimens by Licensed Taxidermists.

#### **Summary**

This recommendation would allow taxidermists to sell unclaimed mounted or processed hides of black bears.

#### **Recommended language of amendment**

#### 4VAC15-40-270. Sale of Unclaimed Taxidermy Specimens by Licensed Taxidermists.

Unclaimed mounted native wildlife specimens or their processed hides, when taken in accordance with the provisions of law and regulations, may be sold by a Virginia licensed taxidermist with the exception of black bears, migratory waterfowl, migratory birds and state and federally listed threatened and endangered species.

A mount or processed hide shall be considered unclaimed if it has been left in a taxidermy place of business for more than 30 days beyond the period the mount was to remain on the premises pursuant to a contract. This contract must inform the owner of the possibility of such sale. After the 30-day period a notice by registered or certified mail with a return receipt requested must be mailed to the owner of record therein, instructing him to reclaim the mount within 15 days of the notice. This notice shall identify the species and the date it was received, set forth the location of the taxidermist facility where it is held, and inform the owner of his rights to reclaim the mount with 15 days of this notice after payment of the specified costs. This notice shall state that the failure of the owner to reclaim the mount or hide within this 15-day time frame may result in the sale of the unclaimed mount or hide.

If a mount or hide is not claimed after the return of a signed certified receipt and within the 15-day period, then the taxidermist may sell the mount for an amount not to exceed the remainder of the amount of the original invoice plus reasonable administrative and storage costs. Within seven days of the sale of any unclaimed mount the taxidermist shall notify the department in writing of the name, <u>phone number</u> and address of the purchaser, invoice price, species sold, taxidermist, and previous owners' name, <u>phone number and address</u>. Upon receipt of such paperwork for a bear mount or hide, a Conservation Police Officer will review the paperwork and will provide the purchaser a form that will remain with the mount.

 For the purposes of this section, a mount is defined as the processed hide, pelt, or skin of an animal affixed to a form for display. A processed hide, pelt, or skin is one that has been tanned, cured, chemically preserved, or converted to any usable form beyond initial cleaning, stretching, and drying by the taxidermist or his or her agent. Nothing in this section shall permit the sale of skulls, claws, teeth, unprocessed hides, or any other parts of a bear that are not a legitimate part of the mount.

#### **Rationale:**

This recommendation to remove black bears from the list of exceptions for sale was a request on behalf of the Virginia Taxidermists Association (VTA) and its membership. This request was made to facilitate the recovery of financial losses associated with the mounting or processing of black bears that are unclaimed.

#### 4VAC15-40-70. Game: In General: Open dog training season.

#### **Summary:**

The recommendation is to (i) clarify where the possession of firearms and the shooting of properly marked mallards and pigeons is allowed (ii) eliminate the Sunday exception to the shooting of properly marked mallards and pigeons and (iii) open three new Wildlife Management Areas for training dogs on quail during designated periods.

#### **Recommended language of amendment:**

#### 4VAC15-40-70. Open dog training season.

A.Private lands and certain military areas. It shall be lawful to train dogs during daylight hours on squirrels and nonmigratory game birds on private lands, and on rabbits and nonmigratory game birds on Fort A.P. Hill, Fort Pickett, and Quantico Marine Reservation. Participants in this dog training season shall not have any weapons other than starter pistols in their possession, must comply with all regulations and laws pertaining to hunting and no game shall be taken; provided, however, that weapons may be in possession on private lands when training dogs on captive raised and properly marked mallards and pigeons so that they may be immediately shot or recovered, except on Sunday.

B. It shall be lawful to train dogs on rabbits on private lands from ½ hour before sunrise until midnight.

C. Designated portions of certain department-owned lands. It shall be lawful to train dogs on quail on designated portions of the Amelia Wildlife Management Area, <u>Cavalier Wildlife Management Area</u>, Chester F. Phelps Wildlife Management Area, Chickahominy Wildlife Management Area, <u>Mattaponi Wildlife Management Area</u> and <u>White Oak Mountain Wildlife Management Area</u> from September 1<sup>st</sup> to the day prior to the opening date of the quail hunting season, both dates inclusive. Participants in this dog training season shall not have any weapons other than starter pistols in their possession, shall not release pen-raised birds, must comply with all regulations and laws pertaining to hunting and no game shall be taken.

D. Designated department-owned lands. It shall be lawful to train dogs during daylight hours on rabbits and nonmigratory game birds on the Weston Wildlife Management Area from September 1 to March 31, both dates inclusive. Participants in this dog training season shall not have any weapons other than starter pistols in their possession, shall not release pen-raised birds, must comply with all regulations and laws pertaining to hunting and no game shall be taken.

#### **Rationale:**

The current regulation language does not make it clear where the possession and use of firearms to harvest properly marked released mallards and pigeons is allowed. Further since Sunday hunting has been allowed, the exception to Sunday shooting in this regulation is inconsistent with the allowance of Sunday hunting. There is now no reason why private landowners cannot train with and shoot properly marked released mallards or pigeons on Sundays on private lands.

These recommended changes also provide more upland game bird dog training opportunity on public lands. An often expressed view among new bird dog trainers is a lack of public lands available for training for those bird dog owners that may not own or have access to private lands.

#### 4VAC15-40-275. Game: In General: Sale of furbearer pelts, carcasses, and parts

#### **Summary:**

The recommendation is to (i) authorize the sale of coyote and nutria pelts, carcasses, and parts under conditions currently authorized for species legally defined as "fur-bearing animals"; and (ii) eliminate unnecessary text in Part 3 of the regulation.

#### **Recommended language of amendment:**

4 VAC 15-40-275. Game: In general: Sale of furbearer, coyote, and nutria pelts, carcasses, and parts.

2 3 4

5

6

1

It shall be unlawful to buy, sell, barter, traffic or trade in, bargain for, or solicit for purchase raw pelts and unskinned carcasses of fur-bearing animals defined in § 29.1-100 of the Code of Virginia, coyotes, and nutria without having first obtained a fur dealer permit in accordance with §§ 29.1-400 through 29.1-407 of the Code of Virginia, except that a permit shall not be required of:

7 8 9

1. Any hunter or trapper, or any person lawfully engaged in the business of fur farming, to sell or dispose of legally taken or possessed raw pelts and unskinned carcasses of fur-bearing animals at any time.

11 12 13

10

2. Any person to purchase legally taken or possessed raw pelts or unskinned carcasses of fur-bearing animals, coyotes, and nutria at any time if the pelts are to be tanned or used in taxidermy mounts for personal use and not for resale, trade, or other commercial purposes.

15 16 17

18

19

14

- 3. Any person to buy or sell at any time pelts that are not defined as being raw, skinned carcasses, such as taxidermy mounts, or any other parts of legally taken and possessed fur-bearing animals-defined in § 29.1-100 of the Code of Virginia, coyotes, and nutria. Such parts shall include skulls, teeth, claws,
- bones, glands, and secretions. For the purposes of this section, "raw pelt" shall be defined as any pelt
- 21 with its hair or fur intact that has not been tanned, cured, chemically preserved, or converted to any usable
- form beyond initial cleaning, stretching, and drying. Salt-cured and sun-cured pelts shall be considered
- 23 raw pelts.

#### **Rationale:**

Although trapped for fur, coyotes and nutria are legally defined as nuisance species and not fur-bearing animals in § 29.1-100 of the Code of Virginia. As a result, the sale of tanned pelts, carcasses, and parts is currently not authorized for these species. This recommendation is a housekeeping measure that adds coyotes and nutria to the proposal adopted by the Board in 2017.

#### 4VAC15-40-276 (NEW). Game: In General: Sale of small game animals and parts.

#### **Summary:**

The recommendation is to allow for the purchase and sale of small game carcasses, parts, and taxidermy mounts by any person at any time.

#### **Recommended language of amendment:**

- 1 4VAC15-40-276. Sale of small game animals and parts.
- 3 <u>It shall be lawful for any person to purchase or sell carcasses and parts of legally taken and possessed</u>
- 4 small game animals at any time. These parts shall include skins, pelts, skulls, bones, teeth, claws, feet,
- 5 <u>tails, hair, feathers, and taxidermy mounts.</u> For purposes of this section, "small game animals" shall be
- 6 defined as rabbits, squirrels, bobwhite quail, ruffed grouse, and pheasants.

#### **Rationale:**

2

In 2016, the General Assembly passed enabling legislation (SB152) that provided the Department with the authority to regulate the sale of wildlife parts. Current laws allow for the sale of most furbearer and cervid parts, but the sale of small game parts is presently prohibited. Craft vendors, thrift store owners, and others have requested that the Department pass a regulation that allows for the purchase and sale of legally possessed small game animal parts. This recommendation is not expected to impact small game harvest or population levels. The recommendation provides consistency with regard to the sale of small game, furbearer, and cervid parts in Virginia.

#### 4VAC15-40-300 (NEW) Game: In General. Falsifying harvest information prohibited

#### **Summary:**

The recommendation will make it a violation of law to provide incorrect information when reporting the harvest or origin of an animal.

#### **Recommended language of the amendment:**

- 4VAC15-40-300 (NEW). Falsifying harvest information prohibited
- 3 It shall be unlawful to provide false statements or record false information when tagging, checking or
- 4 reporting the harvest of any wild animal to the Department, any agent thereof, or taxidermist.

#### **Rationale:**

1 2

The Department's current checking regulations (e.g., deer, turkey, etc.), which date back decades to the physical check station system, do not address a person knowingly entering false information via the electronic checking system. This regulation was requested by the Department's Law Enforcement Division to address this loophole.

The Department has had mandatory checking since 1947. Until 2004, all checking occurred at physical check stations where the check station operator could visibly inspect the animal and verify the information on the check card.

In fall 2004, the Department initiated a telephone checking system and in fall 2009 an internet checking option was added. In fall 2017 a mobile phone application was initiated and in fall 2018 an electronic enotching feature was added (e.g., electronic deer license and tagging). Visual verification is no longer an option. During the same timeframe, the Department has enacted regulations like Antler Point Restrictions (APRs) and Earn A Buck (EAB) which require that specific types of animals be killed in a specified order in designated areas. Conservation Police Officers have encountered and uncovered multiple situations where someone has checked an "imaginary" antlerless deer in order to circumvent requirements for EAB, has entered an incorrect number of antler points to circumvent APRs, or has harvested antlerless deer in counties with no antlerless season and checked them in as being harvested in a county with an antlerless season, to name a few examples.

With the ever-increasing risks for hunters to import carcasses with chronic wasting disease (CWD) from other states, it is important that imported animals are properly identified. Taxidermists are permitted by the Department pursuant to 29.1-415 of the Code of Virginia and are included in this recommendation due to their reporting requirements and the frequency with which they may be presented with illegally harvested animals; their involvement in the receipt of cervids coming from CWD positive or high risk states where false information may be provided as to their origins; their ability to sell unclaimed specimens; and their exceptions of CITES requirements for shipping pelts out of state for tanning purposes.

# DEFINITIONS and MISCELLANEOUS

# 4VAC15-20-130. Definitions and Miscellaneous: In General; Endangered and threatened species; adoption of federal list; additional species enumerated.

#### **Summary:**

The recommendation is to update the date reference to the federal list of endangered and threatened wildlife species.

#### Recommended language of amendment

4VAC15-20-130. Endangered and threatened species; adoption of federal list; additional species enumerated.

A. The board hereby adopts the Federal Endangered and Threatened Species List, Endangered Species Act of December 28, 1973 (16 USC §§1531-1543), as amended as of <u>August 4, 2016February 26, 2019</u>, and declares all species listed thereon to be endangered or threatened species in the Commonwealth. Pursuant to Code § 29.1-103.12, the director of the department is hereby delegated authority to propose adoption of modifications and amendments to the Federal Endangered and Threatened Species List, in

B. In addition to the provisions of subsection A, the following species are declared endangered or threatened in this Commonwealth, and are afforded the protection provided by Article 6 (§29.1-563 et seq.) of Chapter 5 of Title 29.1 of the Code of Virginia:

 1. Fish:

accordance with the procedures of Code §§ 29.1-501 and 29.1.502.

Dace, Tennessee	Phoxinus tennesseensis
Darter, sharphead	Etheostoma acuticeps
Darter, variegate	Etheostoma variatum
Sunfish, blackbanded	Enneacanthus chaetodon

Threatened:

Darter, Carolina	Etheostoma collis
Darter, golden	Etheostoma denoncourti
Darter, greenfin	Etheostoma chlorobranchium
Darter, sickle	Percina williamsi
Darter, western sand	Ammocrypta clara
Madtom, orangefin	Noturus gilberti
Paddlefish	Polyodon spathula
Shiner, emerald	Notropis atherinoides
Shiner, steelcolor	Cyprinella whipplei
Shiner, whitemouth	Notropis alborus

19 2. Amphibians:

20 Endangered:

Threatened:

Salamander, Mabee's	Ambystoma mabeei
Treefrog, barking	Hyla gratiosa

3. Reptiles:

25 Endangered:

Rattlesnake, canebrake (Coastal Plain population of	Crotalus horridus
timber rattlesnake)	
Turtle, bog	Glyptemys muhlenbergii
Turtle, eastern_chicken	Deirochelys reticularia reticularia

26 27

Threatened:

Lizard, eastern glass	Ophisaurus ventralis
Turtle, wood	Glyptemys insculpta

28 29 30

Endangered:

Plover, Wilson's	Charadrius wilsonia
Rail, black	Laterallus jamaicensis
Wren, Bewick's	Thryomanes bewickii

4. Birds:

31 32

Threatened:

Falcon, peregrine	Falco peregrinus
Shrike, loggerhead	Lanius ludovicianus
Sparrow, Bachman's	A <u>i</u> mophila aestivalis
Sparrow, Henslow's	Ammodramus henslowii
Tern, gull-billed	Sterna nilotica

5. Mammals:

33 34 35

Endangered:

Ziiddiigerea:	
Bat, Rafinesque's eastern big-eared	Corynorhinus rafinesquii macrotis
Bat, little brown	Myotis lucifugus
Bat, tri-colored	Perimyotis subflavus
Hare, snowshoe	Lepus americanus
Shrew, American_water	Sorex palustris
Vole, rock	Microtus chrotorrhinus

36 37 38

Endangered:

6. Molluscs:

Endangered:	
Coil, rubble	Helicodiscus lirellus
Coil, shaggy	Helicodiscus diadema
Deertoe	Truncilla truncata
Elephantear	Elliptio crassidens
Elimia, spider	Elimia arachnoidea
Floater, brook	Alasmidonta varicosa
Ghostsnail, thankless	Holsingeria unthanksensis
Heelsplitter, Tennessee	Lasmigona holstonia
Lilliput, purple	Toxolasma lividus
Mussel, slippershell	Alasmidonta viridis
Pigtoe, Ohio	Pleurobema cordatum
Pigtoe, pyramid	Pleurobema rubrum
Springsnail, Appalachian	Fontigens bottimeri
Springsnail (no common name)	Fonitgens morrisoni
Supercoil, spirit	Paravitrea hera

39 40

Threatened:

Floater, green	Lasmigona subviridis
Papershell, fragile	Leptodea fragilis
Pigtoe, Atlantic	Fusconaia masoni

Pimpleback	Quadrula pustulosa <u>p</u> ustulosa
Pistolgrip	Tritogonia verrucosa
Riversnail, spiny	Io fluvialis
Sandshell, black	Ligumia recta
Supercoil, brown	Paravitrea septadens

Threatened:

7. Arthropods:

Amphipod, Madison Cave	Stygobromus stegerorum
Pseudotremia, Ellett Valley	Pseudotremia cavernarum
Xystodesmid, Laurel Creek	Sigmoria whiteheadi

C. It shall be unlawful to take, transport, process, sell, or offer for sale within the Commonwealth any threatened or endangered species of fish or wildlife except as authorized by law.

D. The incidental take of certain species may occur in certain circumstances and with the implementation of certain conservation practices, as described below:

Species	1		llowable Required Conservation	
		Circumstances	Measures	Take
Little brown bat	Statewide	Human health risk	Between May 15 and	Little to no direct
		<ul> <li>need for removal</li> </ul>	August 31, no exclusion	lethal taking
Tri-colored bat		of individual	of bats from maternity	expected
		animals from	colonies, except for	
		human-habited	human health concerns.	
		structures		
			DGIF-permitted nuisance	
			wildlife control operator	
			with DGIF-recognized	
			certification in	
			techniques associated	
			with removal of bats	
			Use of exclusion devices	
			that allow individual	
			animals to escape	
			Manual collection of	
			individual animals	
			incapable of sustaining	
			themselves; transport to a	
			willing and	
			appropriately-permitted	
			wildlife rehabilitator.	
		Public safety or	Hibernacula: no tree	Little to no direct
		property damage	removal, use of	lethal taking
		risk –need for tree	prescribed fire, or other	expected
		removal,	land management action	_
		application of	within a 250-foot radius	
		prescribed fire, or	buffer area from	
		other land	December 1 through	
		management	April 30. Between	
		actions affecting	September 1 and	
		known roosts;	November 30, increase	

<u> </u>	1		<del>,</del>
	removal of animals	the buffer to a 1/4-mile	
	from known	radius with the following	
	roosts.	conditions: for timber	
		harvests greater than 20	
		acres, retain snags and	
		wolf trees (if not	
		presenting public safety	
		or property risk) and	
		small tree groups up to	
		15 trees of 3-inch	
		diameter at breast height	
		(dbh) or greater, 1 tree	
		group per 20 acres.	
		Otherwise, document the	
		need (public safety,	
		property damage risk) for	
		tree removal during this	
		period and verify that no	
		known roost trees exist in	
		the buffer area. Tree	
		removal and prescribed	
		fire are permitted outside	
		of these dates.	
		W D . 7	
		Known Roost Trees: no	
		tree removal, use of	
		prescribed fire, or other	
		land management action	
		within 150-foot radius	
		buffer area from June 1	
		through July 31, if	
		possible. Otherwise,	
		document public safety	
		or property damage risk.	
		DGIF-permitted nuisance	
		wildlife control operator	
		with DGIF-recognized	
		certification in	
		techniques associated	
		with removal of bats	
		Use of exclusion devices	
		that allow individual	
		animals to escape	
		1	
		Manual collection of	
		individual animals	
		incapable of sustaining	
		themselves; transport to a	
		willing and	
		appropriately-permitted	
		wildlife rehabilitator.	
		winding rendominator.	
			I .

	Facility or project operations when conducted in accordance with a DGIF-approved plan associated with these species.	Development and implementation of a plan that avoids, minimizes and mitigates incidental take associated with an otherwise lawful activity.  The plan shall include, but not be limited to, documenting the specific condition/action, the specific mitigation to be taken, and the expected incidental take.	Little to no direct lethal taking expected
--	--	---	--

#### Rationale:

Adoption of the updated and modified federal list of endangered and threatened wildlife species: The Board's adoption of the most current federal list is essential to clarifying the state and federal status of each affected species and to ensuring compliance with our Cooperative Agreements with the U.S. Fish and Wildlife Service and the National Marine Fisheries Service regarding interagency management of these species.

# 4 VAC15-20-240 (NEW). Definitions and Miscellaneous: In General: Use of drones for certain activities prohibited

#### **Summary:**

The recommendation is to prohibit the use of unmanned aerial vehicles, commonly referred to as drones, for the purposes of hunting.

#### **Recommended language of amendment:**

4 VAC15-20-240	(NEW).	Use of drones f	for certain	activities	prohibited.
----------------	--------	-----------------	-------------	------------	-------------

2

1

Except as authorized by the Director or his designee, it shall be unlawful at any time for any person to:

4 5

A. Use a drone or other unmanned aircraft to hunt, take, or kill a wild animal, or to use a drone or other unmanned aircraft to drive or herd any wild animal for the purposes of hunting, trapping, or killing.

6 7 8

B. Use a drone or other unmanned aircraft to attempt to locate, surveil, aid, or assist in the hunting of any wild animal.

9 10 11

12 13 C. Use a drone or other unmanned aircraft to harass any wild animal. For the purposes of this regulation, "harass" is defined as any action that creates the likelihood of injury to wildlife by annoying it to such an extent as to significantly disrupt normal behavior patterns which include, but are not limited to, breeding, feeding, or sheltering.

14 15 16

17

18

D. Use a drone or other unmanned aircraft on Department-owned lands, except that Department employees and contractors or agents acting on behalf of the Department may use drones or other unmanned aircraft when addressing human safety, law enforcement, management, or other needs approved by the Department.

19 20

- E. No part of this regulation shall be construed to restrict the use of drones or other unmanned aircraft for wildlife management activities conducted or authorized by the department; or by U.S. government agencies' employees whose responsibility includes fisheries and wildlife management; or by county, city, or town animal control officers in the performance of their official duties related to public health concerns
- 25 <u>or problem wildlife.</u>

#### **Rationale:**

Each new technological advancement that provides advantages to hunters must be evaluated for its ability to humanely and ethically aid in the harvest of game species in Virginia while abiding by fair chase principles and objectives of game species management plans. The use of drones, or unmanned aerial vehicles (UAVs), is an emerging fair chase hunting issue across the nation. Many western states have banned the use of UAVs for the purposes of hunting or aiding in hunting for all game species; each year, more eastern states enact restrictions on UAVs. The Department's management plans for deer, bear, turkey, and elk specifically call for recreational hunting methods that are sportsmanlike and ethical.

The use of drones by the public on wildlife management areas and other Department-owned lands have had impacts on management activities, recreational users, and wildlife. Given the growing popularity of drones, these impacts are expected to increase unless drones are prohibited on these areas.

# 4VAC15-30-50. Definitions and Miscellaneous: Importation, possession, sale, etc., of animals: Possession, transportation, and release of wildlife by authorized persons.

#### **Summary:**

The recommendation is to (i) define authorized activities for wildlife rehabilitators permitted by the Department; (ii) authorize any person to transport injured and orphaned wildlife to permitted wildlife rehabilitators; and (iii) authorize any person to release rehabilitated native wildlife in accordance with conditions defined by the Department.

#### **Recommended language of amendment:**

4 VAC 15-30-50. Definitions and miscellaneous: Importation, possession, sale, etc., of animals. Possession, transportation, and release of wildlife by authorized persons.

A. Department employees in the performance of their official duties; U.S. government agencies' employees whose responsibility includes fisheries and wildlife management; county, city, or town animal control officers in the performance of their official duties related to public health concerns or problem wildlife removal; and individuals operating under conditions of a commercial nuisance animal permit issued by the department pursuant to §§ 29.1-412 and 29.1-417 of the Code of Virginia will be deemed to be permitted pursuant to this section to capture, temporarily hold or possess, transport, release, and when necessary humanely dispatch wildlife, provided that the methods of and documentation for the capture, possession, transport, release, and humane dispatch shall be in accordance with director policy.

B. Local animal shelters operating under the authority of, or under contract with, any county, city, or town with animal control responsibilities shall be authorized to receive, temporarily confine, and humanely euthanize wildlife, except for state or federal threatened and endangered species; federally protected migratory bird species; black bear; white-tailed deer; and wild turkey, provided that the methods of and documentation for the possession, confinement, and euthanasia shall be in accordance with conditions defined by the agency director. Provided further that any person may legally transport wildlife, except for those species listed in this subsection, to an authorized animal shelter after contacting the facility to confirm the animal will be accepted.

C. Wildlife rehabilitators permitted by the Department shall be authorized to receive, temporarily confine, provide medical care to, release, and humanely dispatch wildlife provided that the methods of and documentation for such activities shall be in accordance with permit conditions defined by the Department. Provided further that any person may capture and transport an injured, debilitated, sick, or orphaned wild animal without unnecessary delay directly to a permitted wildlife rehabilitator, Department employee, or other person authorized by the Department to possess and transport these animals, but only after contacting the facility, employee, or authorized person to confirm the animal will be accepted. Prior to transport, no care may be provided to a wild animal, except as directed by a permitted wildlife rehabilitator or Department employee. Following rehabilitation, any person, under the direction of a permitted wildlife rehabilitator or Department employee, may transport and release certain species of native wildlife back into the wild in accordance with conditions defined by the Department for permitted wildlife rehabilitators.

 DC. Employees or agents of other state wildlife agencies while in the performance of their official duty in transporting wildlife through the Commonwealth will be deemed to be permitted pursuant to this section, provided that a list of animals to be transported, a schedule of dates and locations where those animals will be housed while in the Commonwealth, and a letter of authorization from both the forwarding and receiving state agencies are provided to the department 24 hours prior to the

transporting of such animals, and further provided that such animals shall not be liberated within the Commonwealth.

43 44

45

46

ED. Employees or agents of government agencies, while in the performance of their official duties, may temporarily possess, transport, and dispose of carcasses of wild animals killed by vehicles, except for state or federal threatened and endangered species, and federally protected migratory bird species.

47 48

- FE. With prior written approval from the director or his designee and under conditions of an applicable department permit, institutions with bona fide accreditation from the Association of Zoos and Aquariums may possess, transport, have transported, export, or import native and naturalized
- species defined in the List of Native and Naturalized Fauna of Virginia, which is incorporated by
- reference into 4VAC15-20-50.

#### **Rationale:**

Authorization for wildlife rehabilitators to receive and care for injured and orphaned wildlife is currently not addressed in Virginia code or regulation. This recommendation provides the necessary legal framework for wildlife rehabilitators to perform authorized activities in accordance with permit conditions defined by the Department. Authorization for the general public to capture and transport injured and orphaned wildlife directly to rehabilitators is needed because there is currently an insufficient number of legal transporters available to deliver these animals to permitted facilities. Allowing the public to release wild animals following rehabilitation also helps address the shortage of currently authorized transporters and increases the likelihood that wildlife will be released in the exact location from which it was originally collected.

.

# **ADDITIONAL**

# 4VAC15-20-50. Definitions and Miscellaneous: In General: Definitions: "Wild Animal," "Native Animal," "Naturalized Animal," "Nonnative (Exotic) Animal," and "Domestic Animal."

#### **Summary:**

The recommendation is to remove the reference to the department's Richmond location, which is no longer accurate, and update with the headquarters reference.

#### **Recommended language of amendment:**

- 4VAC15-20-50. Definitions; "Wild Animal," "Native Animal," "Naturalized Animal," "Nonnative
- 2 (Exotic) Animal," and "Domestic Animal."
- A. In accordance with § 29.1-100 of the Code of Virginia, the following terms shall have the meanings
- 4 ascribed to them by this section when used in regulations of the board:
- 5 "Native animal" means those species and subspecies of animals naturally occurring in Virginia, as
- 6 included in the department's 2018 "List of Native and Naturalized Fauna of Virginia," with copies
- 7 available in the Richmond headquarters and regional offices of the department.
- 8 "Naturalized animal" means those species and subspecies of animals not originally native to Virginia that
- 9 have established wild, self-sustaining populations, as included in the department's 2018 "List of Native
- and Naturalized Fauna of Virginia," with copies available in the Richmond headquarters and regional
- 11 offices of the department.
- 12 "Nonnative (exotic) animal" means those species and subspecies of animals not naturally occurring in
- 13 Virginia, excluding domestic and naturalized species.
- 14 The following animals are defined as domestic animals:
- Domestic dog (Canis familiaris), including wolf hybrids.
- Domestic cat (Felis catus), including hybrids with wild felines.
- 17 Domestic horse (Equus caballus), including hybrids with Equus asinus.
- Domestic ass, burro, and donkey (Equus asinus).
- 19 Domestic cattle (Bos taurus and Bos indicus).
- 20 Domestic sheep (Ovis aries) including hybrids with wild sheep.
- 21 Domestic goat (Capra hircus).
- 22 Domestic swine (Sus scrofa), including pot-bellied pig and excluding any swine that are wild or for which
- 23 no claim of ownership can be made.
- 24 Llama (Lama glama).
- 25 Alpaca (Lama pacos).
- 26 Camels (Camelus bactrianus and Camelus dromedarius).
- 27 Domesticated races of hamsters (Mesocricetus spp.).

- Domesticated races of mink (Mustela vison) where adults are heavier than 1.15 kilograms or their coat
- 29 color can be distinguished from wild mink.
- 30 Domesticated races of guinea pigs (Cavia porcellus).
- 31 Domesticated races of gerbils (Meriones unguiculatus).
- 32 Domesticated races of chinchillas (Chinchilla laniger).
- 33 Domesticated races of rats (Rattus norvegicus and Rattus rattus).
- 34 Domesticated races of mice (Mus musculus).
- 35 Domesticated breeds of European rabbit (Oryctolagus cuniculus) recognized by the American Rabbit
- 36 Breeders Association, Inc. and any lineage resulting from crossbreeding recognized breeds. A list of
- 37 recognized rabbit breeds is available on the department's website.
- 38 Domesticated races of chickens (Gallus).
- 39 Domesticated races of turkeys (Meleagris gallopavo).
- 40 Domesticated races of ducks and geese distinguishable morphologically from wild birds.
- 41 Feral pigeons (Columba domestica and Columba livia) and domesticated races of pigeons.
- 42 Domesticated races of guinea fowl (Numida meleagris).
- 43 Domesticated races of peafowl (Pavo cristatus).
- 44 "Wild animal" means any member of the animal kingdom, except domestic animals, including without
- 45 limitation any native, naturalized, or nonnative (exotic) mammal, fish, bird, amphibian, reptile, mollusk,
- 46 crustacean, arthropod or other invertebrate, and includes any hybrid of them, except as otherwise
- 47 specified in regulations of the board, or part, product, egg, or offspring of them, or the dead body or parts
- 48 of them.
- 49 B. Exception for red foxes and European rabbits. Domesticated red foxes (Vulpes vulpes) having coat
- 50 colors distinguishable from wild red foxes and wild European rabbits possessed in captivity on July 1,
- 51 2017, may be maintained in captivity until the animal dies, but the animal may not be bred or sold without
- 52 a permit from the department. Persons possessing domesticated red foxes or European rabbits without a
- 53 permit from the department must declare such possession in writing to the department by January 1, 2018.
- This written declaration must include the number of individual animals in possession and date acquired,
- sex, estimated age, coloration, and a photograph of each fox or European rabbit. This written declaration
- shall (i) serve as a permit for possession only, (ii) is not transferable, and (iii) must be renewed every five
- 57 years.

#### **Rationale:**

The Virginia Department of Game and Inland Fisheries relocated its headquarters from the location on Broad Street in Richmond to its current location on Villa Park Drive in Henrico in 2015. This update corrects references to the previous office location and replaces it with a headquarters reference.

#### 4VAC15-290-60. Game: Permits: Holding Wild Animals for Exhibition Purposes.

#### **Summary:**

The recommendation is to remove the reference to the department's Richmond office mailing address, which is no longer accurate, and update with the current headquarters mailing address.

#### **Recommended language of amendment:**

4VAC15-290-60.	Holding	Wild	Animals for	Exhibition	Purnoses
T 1 /1C13-2/0-00.	HUIUHI	VVIIU 1	Milliary IVI	LAHIDIUUH	I ui poscs.

1 2

A. Where an exhibit is educational and purposeful in nature, wild animals may be exhibited with a permit provided for in § 29.1-417 of the Code of Virginia, under such restrictions and conditions as the board may prescribe.

6 7

B. Elementary or secondary school teachers may possess and display wildlife for educational purposes without a permit to exhibit wildlife, provided that:

8 9

- 1. Notification of the display is made to the department by mail to Permits Section, VDGIF, P.O. Box
- 11 11104, Richmond, VA 23230-1104 VDGIF, P.O. Box 3337, Henrico, VA, 23228-3337. This notification
- shall be made within 48 hours of the beginning of the display, shall be updated any time that additional
- wildlife is added to the display, and shall include:
- 14 a. Number and species of wildlife held for display;
- b. Physical address of the location of the display; and
- 16 c. Duration for which the display is intended to be maintained.
- 2. Species allowed to be possessed and displayed pursuant to this subsection shall be limited to those
- 18 species included in the List of Native and Naturalized Fauna of Virginia, which is incorporated by
- 19 reference in 4VAC15-20. In addition, in no case shall the following species be possessed and displayed
- 20 without a permit to exhibit wildlife:
- 21 a. Those species included on the list contained in 4VAC15-30-40, whether of native or exotic origin.
- b. Fur-bearing animals as defined in § 29.1-100 of the Code of Virginia.
- 23 c. Those species defined as nonnative or exotic animals pursuant to 4VAC15-20-50.
- d. Migratory birds protected by the federal Migratory Bird Treaty Act (16 USC §§ 703-711).
- e. Federal and state threatened and endangered species pursuant to 4VAC15-20-130.
- 26 f. Nuisance species designated by § 29.1-100 of the Code of Virginia or 4VAC15-20-160, or
- 27 nonindigenous aquatic nuisance species designated by § 29.1-571 of the Code of Virginia or 4VAC15-20-
- 28 210.

29

30 g. Predatory or undesirable animals or birds for which a permit is required by 4VAC15-30-20.

3. Any person bitten by mammalian wildlife must report the injury to the local health department. The offending animal must be segregated and housed separately from other animals and humans until the health department is notified.

3435

36

37

4. Wildlife must be confined under sanitary and humane conditions that are appropriate for the species in captivity. All cages and enclosures shall be locked at all times when wildlife is not under the immediate control or direct supervision of the handler to prevent wildlife escape and unauthorized contact with individuals.

38 39

5. No wildlife held, possessed, or displayed may be released for any purpose without the written authorization of the department.

42 43

6. The department shall be notified within 24 hours of an instance of wildlife sickness or disease or in the event of an escape.

44 45

46 7. Teachers possessing and displaying wildlife for educational purposes in accordance with this section 47 shall comply with all other local, state, and federal laws and regulations pertaining to species possessed

48 and displayed.

#### Rationale:

The Virginia Department of Game and Inland Fisheries relocated its headquarters from the location on Broad Street in Richmond to its current location on Villa Park Drive in Henrico in 2015. This update corrects references to the previous mailing address and replaces it with the current mailing address.

# 4VAC15-400-20. Watercraft: Accident and Casualty Reporting: Immediate Notification of Reportable Accident.

#### **Summary:**

The recommendation is to remove the reference to the department's Richmond location, which is no longer accurate, and update with the headquarters reference.

#### **Recommended language of amendment:**

4VAC15-400-20. Immediate Notification of Reportable Accident.

1 2 3

When an accident occurs that requires a written report in accordance with 4VAC15-400-30, the operator shall, without delay, by the quickest means available, notify the department in Richmond, Virginia headquarters, or the most immediately available member of the department, of:

5 6 7

4

1. The date, time, and exact location of the occurrence;

8 9

2. The major details of the accident including the name of each person who died or disappeared;

10

3. The number and name of the vessel; and

12

4. The names and addresses of the owner and operator.

14 15

- When the operator of a vessel cannot give the notice required by the foregoing, each person, on board the
- vessel shall notify the department or a member of its law-enforcement force, or determine that the notice
- 17 has been given.

#### **Rationale:**

The Virginia Department of Game and Inland Fisheries relocated its headquarters from the location on Broad Street in Richmond to its current location on Villa Park Drive in Henrico in 2015. This update corrects references to the previous office location and replaces it with a headquarters reference.